### MINUTES

# North Dakota State Water Commission Bismarck, North Dakota

### **April 9, 2019**

The North Dakota State Water Commission (State Water Commission or Commission) held a meeting at the State Office Building, Bismarck, North Dakota, on April 9, 2019. Governor Burgum called the meeting to order at 1:01 p.m., and requested Garland Erbele, State Engineer, and Chief Engineer-Secretary to the State Water Commission, call the roll. Governor Burgum announced a guorum was present.

### STATE WATER COMMISSION MEMBERS PRESENT:

Governor Burgum, Chairman
Doug Goehring, Commissioner, ND Department of Agriculture, Bismarck
Katie Andersen, Jamestown
Michael Anderson, Hillsboro
Richard Johnson, Devils Lake
Leander McDonald, Bismarck
Mark Owan, Williston
Matthew Pedersen, Valley City
Jason Zimmerman, Minot

### **OTHERS PRESENT:**

Garland Erbele, State Engineer, and Chief Engineer-Secretary, State Water Commission State Water Commission Staff Jennifer Verleger, General Counsel, Attorney General's Office Approximately 50 people interested in agenda items.

The meeting was recorded to assist in compilation of the minutes.

### **CONSIDERATION OF AGENDA:**

The agenda for the April 9, 2019, State Water Commission meeting was presented; there were no modifications.

# CONSIDERATION OF DRAFT MINUTES FOR FEBRUARY 14, 2019, and MARCH 14, 2019, SUBCOMMITTEE MEETING MINUTES:

The draft minutes for the February 14, 2019, State Water Commission meeting and March 14, 2019, subcommittee meetings were reviewed. There were no modifications.

It was moved by Governor Burgum, seconded by Commissioner Anderson, and unanimously carried, that the minutes for February 14, 2019, and March 14, 2019, subcommittee meetings be approved as presented.

### STATE WATER COMMISSION FINANCIAL REPORTS:

The allocated program expenditures for the period ending February 28, 2019, were presented and discussed by David Laschkewitsch, Director of Administrative Services. The total expenditures were within the authorized budget amounts.

The Project Summary for the 2017-2019 Biennium, **APPENDIX A**, provided information on the committed and uncommitted funds from the Resources Trust Fund and the Water Development Trust Fund. The final summary for projects showed approved projects totaling \$660,585,359 with expenditures of \$285,064,246. A balance of \$20,893,968 remains available to commit to projects in the 2017-2019 biennium.

The oil extraction tax deposits into the Resources Trust Fund total \$287,050,417 through March 2019 and are currently \$64,439,905 or 28.9 percent above budgeted revenues.

Deposits received for the Water Development Trust Fund total \$23,874,965 through March 2019 and are currently \$14,874,965 above the budget revenues of \$9,000,000. The large increase was due to a settlement agreement between the state and the major tobacco companies over enforcement of the 1998 Tobacco Master Settlement agreement. The next scheduled deposit is April 2019 and anticipated to be \$9,000,000.

David introduced Heide Delorme. Heide will join the State Water Commission April 22 as Director of Administrative Services. David retires from this position April 30 after 35 years of service to the State of North Dakota.

### **LEGISLATIVE UPDATE**

Garland Erbele provided a brief update on House Bills 1085, 1320, and Senate Bills 2139, 2090, 2362, and 2020.

### VALLEY CITY - \$480,283 (SWC Project No. 1504-08)

Valley City requested cost-share assistance for the Permanent Flood Protection Erosion Sites project. In 2009 Valley City encountered a record flood and a near record flood in the 2011. Repeated flooding eroded the natural vegetation that supported the river banks at the erosion sites. Without the natural vegetation, the erosion has accelerated during non-flooding years.

The proposed project would armor two erosion sites by utilizing riprap within the channel and seeding. The projects would consist of earthwork, fabric, riprap, and erosion control items. Permanent flood protection is not planned in these areas for several years; however, the erosion control is needed to ensure emergency measures are implemented in the interim. The estimated construction cost is \$600,354. The funding request included construction, construction engineering, and permitting of the project areas. Valley City requested 80 percent cost-share, or \$480,283, for construction and construction engineering costs of the project. The cost-share request is attached as **APPENDIX B**.

Secretary Erbele recommended the State Water Commission approve the request of Valley City for state cost-share at 80 percent at an amount not to exceed \$480,283. This approval is subject to the entire contents of the recommendation contained herein, obtaining all applicable permits, and the availability of funds.

It was moved by Commissioner Goehring and seconded by Commissioner Johnson that the State Water Commission approve state cost-share at 80 percent at an amount not to exceed \$480,283. The approval is subject to the entire contents of the recommendation contained herein, obtaining all applicable permits, and the availability of funds.

Commissioners Andersen, Anderson, Johnson, McDonald, Owan, Zimmerman, Goehring, and Governor Burgum voted aye. Commissioner Pedersen abstained. There were no nay votes. Governor Burgum announced the motion carried.

# MINOT SYSTEM WIDE IMPROVEMENT FRAMEWORK (SWIF) - \$214,279 (SWC Project No. 2107-02)

On June 22, 2017, the State Water Commission originally approved funding for Minot's 2017 levee repair, bank stabilization, and snagging and clearing project which included improvements necessitated as part of the SWIF process for the existing flood control system. Bids for the construction of the project came in under the engineer's original estimate, and Minot requested the unused funds of \$368,778 be reallocated to additional SWIF-related efforts which was approved on June 14, 2018. On October 11, 2018, the State Water Commission approved an additional \$387,433 for the project, totaling \$756,211 in cost-share funds. The cost-share for the project is 50 percent for eligible bank stabilization portions and 60 percent for eligible flood control portions.

Minot requested an additional \$214,279 for cost-share funding to complete the project. The new cost-share total would be \$970,490 in state funds. The cost-share request is attached as **APPENDIX C.** 

Secretary Erbele recommended the State Water Commission approve the request of Minot for additional state cost-share at an amount not to exceed \$214,279. This approval is subject to the entire contents of the recommendation contained herein, obtaining all applicable permits, and the availability of funds.

It was moved by Commissioner Goehring and seconded by Commissioner Zimmerman that the State Water Commission approve the request of Minot for additional state cost-share at an amount not to exceed \$214,279. The approval is subject to the entire contents of the recommendation contained herein, obtaining all applicable permits, and the availability of funds.

Commissioners Andersen, Anderson, Johnson, McDonald, Owan, Pedersen, Zimmerman, Goehring, and Governor Burgum voted aye. There were no nay votes. Governor Burgum announced the motion unanimously carried.

# <u>DEVILS LAKE OUTLET OPERATIONS FUNDING APPROPRIATION - \$2,500,000</u> (SWC Project No. 416-10)

For the 2017-2019 biennium, \$5,000,000 was budgeted in the State Water Commission's General Water Management Bucket, included in HB 1020, for Devils Lake Outlet Operations. The project has operated on carryover funding from the 2015 - 2017 biennium, and none of the 2017-2019 funds have yet been approved for the project.

The carryover funds are sufficient to cover operation costs for the remainder of this biennium, but they will not be adequate to cover the recently mediated settlements with landowners adjoining the Devils Lake West End Outlet. State Water Commission staff requested obligation of \$2,500,000 of the \$5,000,000 to cover these associated costs.

Secretary Erbele recommended the State Water Commission approve the amount of \$2,500,000 for Devils Lake Outlet Operations, from the funds appropriated by HB 1020 to the State Water Commission for the 2017-2019 biennium.

It was moved by Commissioner Owan and seconded by Commissioner Goehring that the State Water Commission approve the amount of \$2,500,000 for Devils Lake Outlet Operations, from the funds appropriated by HB 1020 to the State Water Commission for the 2017-2019 biennium.

Commissioners Andersen, Anderson, Johnson, McDonald, Owan, Pedersen, Zimmerman, Goehring, and Governor Burgum voted aye.

There were no nay votes. Governor Burgum announced the motion unanimously carried.

# BOURET DAM REHABILITATION PROJECT - \$591,750 (SWC Project No. 0531)

Benson County Water Resource District (District) requested cost-share assistance for the Bouret Dam rehabilitation project. Bouret Dam is located near Minnewaukan. Bouret Dam was originally built by the Works Progress Administration (WPA) on the Sheyenne River in 1939. According to NDCC § 61-16.1-39 and 61-16.1-40, the District is responsible for maintenance of the dam.

Bouret Dam is currently experiencing downstream and structural erosion along with severe cracks at the abutments and separated wing walls. In May 2018, the District completed a feasibility study to determine alternatives for the dam. The District's preferred alternative is removing the existing failing dam and replacing it with an engineered rock ramp. The sponsor indicated the engineered rock ramp would eliminate the existing risk posed by the hydraulic roller, improve river connectivity, enhance recreational opportunities, and reduce the long-term maintenance requirements. The District advanced the project to 90 percent design with cost-share assistance from the State Water Commission.

Construction will begin in fall 2019 or spring 2020. The District owns the land needed for construction. Design is expected to be complete in spring 2019 and construction by fall 2019. The total cost of the Bouret Dam rehabilitation project is \$789,000. The District requested 75 percent cost-share, or \$591,750, for the project. Current State Water Commission policy is to provide 75 percent cost-share assistance to remedy dam safety issues and 40 percent cost-share for recreation projects. In this instance, simply removing the dam would eliminate the threat to public safety, and the rock ramp will provide a recreational benefit. The recommendation was for 75 percent cost-share on the dam removal costs (\$174,000) and 40 percent cost-share on the rock ramp construction (\$223,000). The total cost-share recommendation was \$397,000. The cost-share request is attached as **APPENDIX D.** 

Secretary Erbele recommended the State Water Commission approve the request for state cost-share participation in the Bouret Dam rehabilitation project at an amount not to exceed \$397,000. This approval is subject to the entire contents of the recommendation contained herein, obtaining all applicable permits, and the availability of funds.

It was moved by Commissioner Johnson and seconded by Commissioner Andersen that the State Water Commission approve 75 percent cost-share on the dam removal costs (\$174,000) and 75 percent cost-share on the rock ramp construction (\$417,750) for total

state cost-share in an amount not to exceed \$591,750. The approval is subject to the entire contents of the recommendation, obtaining all applicable permits, and the availability of funds.

Commissioners Andersen, Anderson, Johnson, McDonald, Owan, Pedersen, Zimmerman, Goehring, and Governor Burgum voted aye. There were no nay votes. Governor Burgum announced the motion unanimously carried.

After further discussion, Governor Burgum requested State Water Commission staff to provide Commissioners with updated low-head dam numbers.

# KAREY DAM REHABILITATION PROJECT - \$971,325 (SWC Project No. 1453)

Hettinger County Water Resource District (District) requested cost-share assistance for the Karey Dam rehabilitation poject. Karey Dam is located near New England. Karey Dam was originally built by the Civilian Conservation Corps in 1930 for the primary purpose of irrigation. According to NDCC § 61-16.1-39 and 61-16.1-40, the Hettinger County Water Resource Board (Board) has responsibility for maintenance of the dam.

Under its current condition, the dam poses a risk to public safety as a drowning hazard due to the hydraulic roller. The dam currently faces significant downstream and structural erosion along with severe cracks at the abutments and separated wing walls. The right abutment was washed out during spring 2018 runoff events. In May 2018, the Board completed a feasibility study (30 percent design) to determine alternatives for the dam.

The District's preferred alternative involves removing the existing failing dam and replacing it with an engineered rock ramp. The District indicated the engineered rock ramp will eliminate the risk associated with the existing hydraulic roller, improve river connectivity, enhance recreational opportunities, and reduce the long-term maintenance requirements. The Board has advanced the project to 90 percent design level with cost-share assistance from the State Water Commission. Construction will begin late fall 2019 or spring 2020.

The total cost of the Karey Dam rehabilitation project is \$1,295,100. The District requested 75 percent cost-share, or \$971,325, in state funds for the project. Current State Water Commission policy is to provide 75 percent cost-share assistance to remedy dam safety issues and 40 percent cost-share for recreation projects. In this instance, simply removing the dam eliminates the threat to public safety, and the rock ramp would provide a recreational benefit. The recommendation was for 75 percent cost-share on the dam removal costs (\$211,000) and 40 percent cost-share on the rock ramp construction (\$406,000). The total cost-share recommendation was \$617,000. The cost-share request is attached as **APPENDIX E.** 

Secretary Erbele recommended the State Water Commission approve the request by the District for state cost-share participation in the Karey Dam rehabilitation project at an amount not to exceed \$617,000. This approval is subject to the entire contents of the recommendation contained herein, obtaining all applicable permits and the availability of funds.

It was moved by Commissioner McDonald and seconded by Commissioner Pedersen that the State Water Commission approve 75 percent cost-share on the dam removal costs (\$211,000) and 75 percent cost-share on the rock ramp construction (\$760,325) for total state cost-share in an amount not to exceed \$971,325. The approval is subject to the entire contents of the recommendation, obtaining all applicable permits, and the availability of funds.

Commissioners Andersen, Anderson, Johnson, McDonald, Owan, Pedersen, Zimmerman, Goehring, and Governor Burgum voted aye. There were no nay votes. Governor Burgum announced the motion unanimously carried.

# **GOSCHKE DAM - \$44,010** (SWC Project No. 0849-01)

Pembina County Water Resource District (District) requested cost-share assistance for the Goschke Dam Spillway Gate Retrofit project. Goschke Dam is located near Cavalier. The Dam is in need of a new gate/operator, as well as platform and trash rack. The District requested the gate portion of the requested cost-share be expedited due to the importance of the gate being replaced before this spring's runoff. The State Engineer approved the gate replacement cost-share of \$75,000 on March 11, 2019. This pending request is for the replacement of the platform and trash rack. The updated total cost of the project after bid was \$158,680 which is eligible for 75 percent cost-share as a dam safety project with a cost-share of \$119,010. The request is for the remaining costs of the project which include the replacement of the platform and trash rack for \$58,680 resulting in additional cost share of \$44,010. The cost-share request is attached as **APPENDIX F.** 

Secretary Erbele recommended the State Water Commission approve the request for state cost-share participation in the Goschke Dam at an amount not to exceed \$44,010. This approval is subject to the entire contents of the recommendation contained herein, obtaining all applicable permits, and the availability of funds.

It was moved by Commissioner Goehring and seconded by Commissioner Johnson that the State Water Commission approve state cost-share at 75 percent, not to exceed \$44,010. The approval

is subject to the entire contents of the recommendation, obtaining all applicable permits, and the availability of funds.

Commissioners Andersen, Anderson, Johnson, McDonald, Owan, Pedersen, Zimmerman, Goehring, and Governor Burgum voted aye. There were no nay votes. Governor Burgum announced the motion unanimously carried.

# <u>UPPER MAPLE RIVER DAM - \$82,320</u> (SWC Project No. 1878-02)

Maple-Steele Joint Water Resource District (District) requested cost-share assistance for Upper Maple River Dam outlet channel improvements. Upper Maple Dam is located near Hope. A preliminary design for the project was completed. The channel downstream of the principal spillway structure has experienced significant erosion during recent high-flow events. The project would include reconstruction of the failed side slopes, remove unsuitable material, and reinforce the channel with rip rap to protect the dam from future erosion from high-flow events. The District owns the land needed for construction. Design will be completed in spring 2019 and construction completed in fall 2019. The estimated cost of \$147,000 includes construction, engineering, and other related project costs.

The total cost of the Upper Maple River Dam outlet channel improvements project is \$147,000. The District requested 75 percent cost-share as a dam safety project. However, when the dam was originally constructed approximately three to four years ago, the cost-share percentage for the project was 60 percent as a flood control project. The State Water Commission's initial inspection of the dam, shortly after construction was finished, noted the lack of adequate rip-rap at the outlet of the principal spillway. Therefore, the recommendation is to approve cost-share of 60 percent, the same as would have been provided had sufficient rock been placed at the time of the original construction. With contingencies at 10 percent of construction costs and administrative costs ineligible, the cost-share would be \$82,320. The cost-share request is attached as **APPENDIX G.** 

Secretary Erbele recommended the State Water Commission approve the request for state cost-share participation in the Upper Maple River Dam outlet channel improvements at an amount not to exceed \$82,320. This approval is subject to the entire contents of the recommendation contained herein, obtaining all applicable permits, and the availability of funds.

It was moved by Commissioner Zimmerman and seconded by Commissioner Goehring that the State Water Commission approve state cost-share at 60 percent, not to exceed \$82,320. The approval

is subject to the entire contents of the recommendation, obtaining all applicable permits, and the availability of funds.

Commissioners Andersen, Anderson, Johnson, McDonald, Owan, Pedersen, Zimmerman, Goehring, and Governor Burgum voted aye. There were no nay votes. Governor Burgum announced the motion unanimously carried.

# SOUTHWEST PIPELINE PROJECT (SWPP) – AWARD OF CONTRACT FOR TRANSFER OF OWNERSHIP STUDY

(SWC Project No. 1736-99)

Based on the direction provided during the February 14, 2019, State Water Commission meeting, State Water Commission staff met with Apex Engineering Group and the project team to negotiate a cost for the SWPP transfer of ownership study. Multiple meetings were held to discuss the scope of the various tasks identified in the Request for Proposal. The project team was also requested to provide a cost for the study divided into two phases.

Phase 1 included the scope of services required to determine the merits and demerits of the state divesting the ownership of the SWPP and the resulting impact to the state, Southwest Water Authority (SWA), and SWPP users. Completing a comparative analysis of the different funding models used by other regional water systems in North Dakota was included as an optional item in Phase 1. Phase 2 included the scope of services required to define the processes and estimate the costs required to transfer ownership of SWPP from State Water Commission to SWA.

The total cost for Phase 1 which included the comparative analysis of different funding models task is \$176,579. The cost for Phase 1 without the comparative analysis is \$127,143. The cost for Phase 2 is \$141,495. Work on Phase 2 would wait until it is determined if ownership of SWPP should be transferred.

The total cost to complete all the tasks together is \$308,344, and the study would be completed by December 2019. The total cost to complete the tasks with Phase 1 first, followed by Phase 2 is \$318,074. The schedule showed the final report for Phase 1 and Phase 2 completed by December 2019 and June 2020 respectively. State Water Commission staff reviewed the proposed budget along with rate sheets provided by the project team, and believe the costs are appropriate given the scope of work.

Included as **APPENDIX H** are tables with the different tasks, scope, and costs for Phases 1 and 2 discussed above, the draft scope of services, and schedule to complete the study with all tasks awarded together and schedule to complete Phase 1 of the study followed by Phase 2.

Two options for the Commission included 1) award the contract for all tasks for a total of \$308,344, and 2) award the contract for Phase 1 with or without the comparative analysis. The award of Phase 1 would include an option to add Phase 2 at a later date based on results of Phase 1.

There was additional discussion regarding the importance of the comparative analysis, and staff were directed to include a comparison of the various governance models as part of the scope for this task.

After discussion, the following motion was made:

It was moved by Commissioner Pedersen and seconded by Commissioner Owan that the State Water Commission award the contract to Apex Engineering Group to complete the transfer of ownership study proposed in Phase 1 with comparative analysis in the amount of \$176,579.

Commissioners Andersen, Anderson, Johnson, McDonald, Owan, Pedersen, Zimmerman, Goehring, and Governor Burgum voted aye. There were no nay votes. Governor Burgum announced the motion unanimously carried.

### RED RIVER VALLEY WATER SUPPLY PROJECT (RRVWSP) PERMIT #1416A:

In 1967, State Engineer and Secretary to the State Water Conservation Commission, Milo Hoisveen, granted the U.S. Bureau of Reclamation Water Permit #1416 that allocated 3,145,000 acre-feet annually from the Missouri River for the Garrison Diversion Unit. At the time, it was the single largest water right ever issued in the United States.

In 1986, as a result of the Garrison Diversion Reformulation Act, State Engineer Vern Fahy split Permit #1416 into two parts: #1416, and #1416A and assigned Permit #1416A to the State Water Commission. Permit #1416 kept 1,212,348 million acre-feet annually and 1,932,652 million acre-feet annually went to Permit #1416A.

In 1999, Permit #1416A was split again and assigned 15,000 acre-feet annually to Permit #1416A-01 in the name of the State Water Commission – Northwest Area Water Supply (NAWS) project.

Garrison Diversion Conservancy District (GDCD) is moving forward with planning and construction of the RRVWSP. GDCD requested 120,000 acre-feet of water from the Missouri River using State Water Permit #1416A. The original request is attached as **APPENDIX I**.

If the request is approved, the State Engineer would follow standard operating procedures found in NDCC 61-04 and NDAC 89-03 to split and assign the requested quantity of water into the name of GDCD. A statutory procedure would then be followed whereby the approved point of diversion would be moved to a location south of Washburn identified by GDCD as the intake location on the Missouri River.

Secretary Erbele recommended the State Water Commission approve 120,000 acrefeet per year at a rate of 165 cubic feet per second from State Water Commission Water Permit #1416A be assigned to the GDCD for the purpose of supplying water to the RRVWSP from the Missouri River.

After discussion, the following motion was made:

It was moved by Commissioner Zimmerman and seconded by Commissioner Pedersen that the State Water Commission approve 120,000 acre-feet per year at a rate of 165 cubic feet per second from State Water Commission Water Permit #1416A be assigned to the GDCD for the purpose of supplying water to the RRVWSP from the Missouri River.

Commissioners Andersen, Anderson, Johnson, McDonald, Owan, Pedersen, Zimmerman, Goehring, and Governor Burgum voted aye. There were no nay votes. Governor Burgum announced the motion unanimously carried.

# ECONOMIC ANAYSIS (EA) AND LIFE CYCLE COST ANALYSIS (LCCA) POLICY DEVELOPMENT

Pat Fridgen, Director of Planning and Education, discussed legislation passed by the North Dakota Legislature in 2017, that created NDCC 61-03-21.4 requiring the State Engineer to: "develop an economic analysis process for water conveyance projects and flood-related projects expected to cost more than one million dollars, and a life cycle analysis process for municipal water supply projects. When the State Water Commission is considering whether to fund a water conveyance project, flood-related project, or water supply project, the State Engineer shall review the economic analysis or life cycle analysis, and inform the State Water Commission of the findings from the analysis and review."

Guidance documents and fillable models for EA and LCCA are completed and were approved by the Commission last summer. It is the expectation of the Legislature that those analysis requirements be implemented by the agency starting with the 2019-2021 biennium beginning July 1, 2019.

Existing Legislation provides little direction in terms of how the results of the EA and LCCA are to be used by the Commission. In addition, it does not appear at this stage of the current Legislative session that the requirements to conduct EA and LCCA are going to be removed. Therefore, language will likely need to be added to the agency's cost-share policy to provide necessary guidance.

At the recommendation of the Finance, Planning, and Budget Subcommittee, State Water Commission staff was directed to discuss before the full Commission. There was discussion of whether or not staff should begin drafting policy language related to EA and LCCA requirements and implementation.

After discussion, it was determined that State Water Commission staff would draft language to place in the cost-share policy based on the statute.

### **PROJECT UPDATES:**

Commission staff provided brief updates on the following projects with the summary updates attached as **APPENDIX J**:

Jon Kelsch, Construction Section Chief, Devils Lake Outlet; Laura Ackerman, Investigations Section Chief, Missouri River and Mouse River; Tim Freije, NAWS Project Manager; and, Sindhuja S.Pillai-Grinolds, SWPP Project Manager.

### **LEGAL UPDATES:**

Jennifer Verleger, General Counsel, Attorney General's Office, provided brief legal updates on State Water Commission and Office of the State Engineer litigation, attached as **APPENDIX K.** Legal updates will continue as a standing agenda item.

### **ROUNDTABLE UPDATES WITH COMMISSIONERS:**

Commissioner Pedersen indicated the permanent flood protection erosion sites project is coming together well with the flood protection project.

Commissioner Johnson indicated the Devils Lake Advisory Board will meet May 9 with Canada and Minnesota. The flood levels in Devils Lake are looking positive.

There being no further business to come before the State Water Commission, Governor Burgum adjourned the April 9, 2019, meeting at 3:45 p.m.



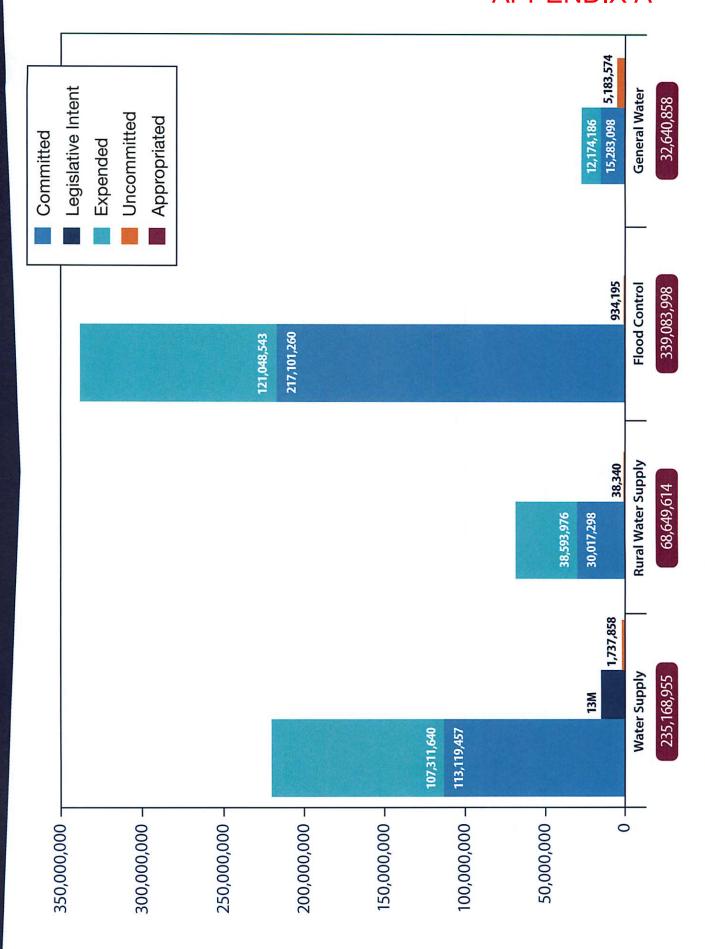
Doug Burgum, Governor

Chairman, State Water Commission

Garland Erbele, P.E.

North Dakota State Engineer, and Chief Engineer-Secretary to the State Water Commission

## **APPENDIX A**



PROJECT FUNDS

1

### STATE WATER COMMISSION PROJECT SUMMARY 2017-2019 BIENNIUM

					Feb-19
	2015-2017 CARRYOVER	2017-2019 FUNDING	2017-2019 BUDGET	SWC/SE APPROVED	REMAINING UNOBLIGATED
MUNICIPAL & RECIONAL WATER CURRIEV					
MUNICIPAL & REGIONAL WATER SUPPLY: MUNICIPAL WATER SUPPLY	54,802,659	40,225,561	95,028,220	95,028,220	0
RED RIVER VALLEY	04,002,009	30,000,000	30,000,000	17,000,000	13,000,000
OTHER REGIONAL WATER SUPPLY	60,241,296	48,161,581	108,402,877	108,402,877	0
UNOBLIGATED MUNICIPAL/REG WATER SUPPLY		1,737,858	1,737,858		1,737,858
% OBLIGATED		87.73%			
RURAL WATER SUPPLY:					
RURAL WATER SUPPLY	41,195,208	27,416,067	68,611,274	68,611,274	0
UNOBLIGATED RURAL WATER SUPPLY		38,340	38,340		38,340
% OBLIGATED		99.86%			
FLOOD CONTROL:					
FARGO	78,376,087	66,500,000	144,876,087	144,876,087	0
MOUSE RIVER	29,187,970	58,144,726	87,332,696	87,332,696	0
VALLEY CITY	13,693,459	2,700,354	16,393,813	16,393,813	0
LISBON	9,000,010	0	9,000,010	9,000,010	0
OTHER FLOOD CONTROL	36,063,386	1,614,825	37,678,211	37,678,211	0
PROPERTY ACQUISITIONS	16,849,083	7,408,241	24,257,324	24,257,324	0
WATER CONVEYANCE	19,914,006	(1,302,342)	18,611,664	18,611,664	0
UNOBLIGATED FLOOD CONTROL		934,195	934,195		934,195
% OBLIGATED		99.31%			
GENERAL WATER:					
GENERAL WATER	16,886,983	10,570,301	27,457,284	27,457,284	0
UNOBLIGATED GENERAL WATER		5,183,574	5,183,574		5,183,574
% OBLIGATED		67.10%			
REVOLVING LOAN FUND:					
GENERAL WATER PROJECTS	4,681,900	900,000	5,581,900	5,581,900	0
WATER SUPPLY	354,000	0	354,000	354,000	0
% OBLIGATED		100.00%			
TOTALS	381,246,045	300,233,286	681,479,327	660,585,359	20,893,968

### STATE WATER COMMISSION PROJECT SUMMARY 2017-2019 BIENNIUM

			Feb-19
	SWC/SE APPROVED	EXPENDITURES	REMAINING UNPAID
MUNICIPAL & REGIONAL WATER SUPPLY:	05 000 000	44 544 744	F2 400 F00
MUNICIPAL WATER SUPPLY	95,028,220	41,541,711	53,486,509 6,000,000
RED RIVER VALLEY OTHER REGIONAL WATER SUPPLY	17,000,000 108,402,877	11,000,000 54,769,929	53,632,948
RURAL WATER SUPPLY:			
RURAL WATER SUPPLY	68,611,274	38,593,976	30,017,298
FLOOD CONTROL:			
FARGO	144,876,087	22,714,494	122,161,593
MOUSE RIVER	87,332,696	32,345,685	54,987,010
VALLEY CITY	16,393,813	9,235,330	7,158,483
LISBON	9,000,010	7,303,372	1,696,638
OTHER FLOOD CONTROL	37,678,211	19,574,252	18,103,959
PROPERTY ACQUISITIONS WATER CONVEYANCE	24,257,324 18,611,664	21,879,437 7,995,973	2,377,887 10,615,690
	, ,		
GENERAL WATER:	27 457 294	10 174 106	15,283,098
GENERAL WATER	27,457,284	12,174,186	19,263,096
REVOLVING LOAN FUND:			
GENERAL WATER PROJECTS	5,581,900	5,581,900	0
WATER SUPPLY	354,000	354,000	U
TOTALS	660,585,359	285,064,246	375,521,113
	660,585,359	285,064,246	375,521,113

### STATE WATER COMMISSION PROJECT SUMMARY 2017-2019 Biennium

WATER SUPPLY

proved SI	wc				Approved	Total	Total	Feb-19
No		Dept	Sponsor	Project	Date	Approved	Payments	Balance
			Municipal Water Supply:					
	050-13	5000	Mandan	New Raw Water Intake	10/7/2013	1,515,672	270,291	1,245,38
	050-15	5000	Washburn	New Raw Water Intake	10/7/2013	2,281,927	233,049	2,048,87
	050-18	5000	Grafton	Water Treatment Plant Phase 3	10/7/2013	48,822	48,822	4 704 00
	050-20	5000	Dickinson	Capital Infrastructure	10/6/2015	1,731,926	0	1,731,92
	050-21	5000	Watford City	Capital Infrastructure	8/1/2015	536,627	13,873	522,75
	050-26	5000	Fargo	Fargo Water System Regionalization Improvements	7/29/2015	4,131,788	1,854,868	2,276,92
	050-28	5000	Mandan	Water Systems Improvement Project	10/6/2015	1,812,123	1,812,123	500.00
	050-29	5000	Minot	Water Systems Improvement Project	10/6/2015	3,478,647	2,879,346	599,30
	050-30	5000	Watford City	Water Systems Improvement Project	10/6/2015	5,374,639	548,390	4,826,24
	050-31	5000	West Fargo	Water Systems Improvement Project	10/6/2015	392,388	392,388	7.057.04
	050-32	5000	Williston	Water Systems Improvement Project	10/6/2015	7,857,010	0	7,857,01
	050-36	5000	Dickinson	Water Systems Improvement Project	10/6/2015	0	0	
	050-37	5000	Dickinson	Dickinson State Avenue South Water Main	12/11/2015	963,920	0	963,92
	050-44	5000	Beulah	Water Treatment Plant	3/9/2016	1,639,813	1,639,813	
	050-49	5000	Grand Forks	Grand Forks Water Treatment Plant	8/23/2017	50,645,520	30,536,713	20,108,80
	050-51	5000	Mercer	Connect to McLean-Sheridan	8/23/2017	0	0	
20	050-52	5000	New Town	Water Transmission Storage	10/11/2018	1,940,000	662,474	1,277,52
20	050-53	5000	West Fargo	Brooks Harbor Water Tower	8/23/2017	1,950,000	0	1,950,00
	050-54	5000	West Fargo	North Loop Connection	8/23/2017	510,000	0	510,00
20	050-55	5000	West Fargo	West Loop Connection	8/23/2017	1,110,000	0	1,110,00
	050-56	5000	Williston	US Highway 2 Water Main	8/23/2017	434,400	419,029	15,37
	050-66	5000	Lincoln	Lincoln Water System Improvement Project	2/8/2018	1,130,000	0	1,130,00
	050-67	5000	Williston	Williston Water System Improvements	2/8/2018	2,336,000	0	2,336,00
	050-69	5000	Mandan	Sunset Reservoir Water Transmission Line	4/12/2018	3,135,000	158,534	2,976,4
	050-70	5000	Wing	Water Tower Repair	4/12/2018	72,000	72,000	
				TOTAL MUNICIPAL WATER SUPPLY		95,028,220	41,541,711	53,486,50
			Regional Water Supply:					
4.	736-05	8000	SWPP	Southwest Pipeline Project	7/1/2017	52,249,989	32,661,365	19,588,6
					2/8/2018	27,108,462	3,996,440	23,112,0
	374	9000	NAWS	Northwest Area Water Supply	9/15/2014	155,603	155,603	23,112,0
3 1020 19		5000	WAWSA	WAWSA		•	•	2 052 0
	973-05	5000	WAWSA	WAWSA	10/6/2015	8,888,823	5,835,732	3,053,0
	973-06	5000 5000	WAWSA	WAWSA RRVWSP Garrison Diversion	12/8/2017 8/23/2017	20,000,000 17,000,000	12,120,789 11,000,000	7,879,2 6,000,0
3,	25-105	5000	RRVWSP	TOTAL REGIONAL WATER SUPPLY	0/23/2017	125,402,877	65,769,929	59,632,9
				TOTAL REGIONAL WATER SUFFLY		120,402,077	00,700,020	00,002,0
			Rural Water Supply:		0/44/0045	4 000 004	4 000 634	
	050-17	5000	Barnes Rural RWD	Improvements	3/11/2015	1,096,634	1,096,634	40.0
20	050-23	5000	Greater Ramsey WRD	SW Nelson County Expansion	8/23/2017	1,364,794	1,323,874	40,9
20	050-25	5000	All Seasons Water District	Bottineau County Extension, Phase I	7/29/2015	299,358	57,503	241,8
20	050-33	5000	Stutsman RWD	Phase V Storage & Pipeline Expansion Project	10/6/2015	1,172,760	1,172,760	
20	050-34	5000	North Prairie RWD	Storage and Water Main	10/6/2015	1,968,086	949,565	1,018,5
20	050-35	5000	Southeast Water Users Dist	System Wide Expansion Feasibility Study	8/23/2017	13,159,145	8,697,578	4,461,5
20	050-38	5000	Dakota Rural Water District	Reservoir C Expansion	12/11/2015	52,601	52,601	
20	050-41	5000	Northeast Regional WD	City of Devils Lake Water Supply Project	12/11/2015	12,789,020	12,623,392	165,6
_	050-42	5000	Walsh RWD	Phase 1 & 2 System Expansion	12/11/2015	1,639,753	1,382,441	257,3
	050-43	5000	All Seasons Water District	System 4 Connection to System 1	12/11/2015	4,900,000	0	4,900,0
_	050-45	5000	Garrison Rural Water District	System Expansion Project	3/9/2016	1,271,241	1,271,241	
	2050-50	5000	Grand Forks Traill RWD	Eastern Expansion & TRWD Interconnect Fesibility	8/23/2017	126,000	126,000	
	2373-39	5000	North Central Rural Water Consortium	•	4/1/2015	2,425,167	1,497,718	927,
	373-39 2373-41	5000	North Central Rural Water Consortium		10/24/2016	1,831,540	1,372,348	459,
			North Central Regional Water District	Mountrail Expansion Phase II	8/23/2017	3,086,000	47,128	3,038,
	2050-57	5000			8/23/2017	3,430,000	47,120	3,430,0
	2050-58	5000	North Central Regional Water District	Mountrail Co. Watery Phase III			0	1,846,
	2050-59	5000	Cass Rural Water District	Horace Storage Tank	10/11/2018	1,846,000		500,
	2050-60	5000	North Prairie Rural District	Reservoir 9 Water Supply	6/12/2018	1,114,620	613,716	
	2050-61	5000	North Prairie Rural District	Surrey/Silver Spring	6/12/2018	107,430	85,079	22,
	2050-62	5000	Traill Rural District	Expansion/Interconnect	8/23/2017	150,880	150,880	
2	2050-63	5000	Walsh RWD	System Expansion Project	4/12/2018	1,300,000	488,708	811,
2	2050-64	5000	McLean-Sheridan Water District	Turtle Lake Water Tower	8/9/2018	2,378,450	1,106,234	1,272,
	2050-65	5000	Tri-County Rural Water District	System Expansion Project	8/9/2018	2,803,250	151,191	2,652,
	2050-71	5000	East Central RWD	Grand Forks/Traill Project	12/7/2018	6,091,545	3,549,025	2,542,
	2050-72	5000	Stutsman RWD	Phase 6 Pettibone Project	4/12/2018	2,100,000	778,359	1,321,
	2050-72	5000	Northeast Regional WD	Master Plan	10/11/2018	107,000	0	107,
_			•	TOTAL RURAL WATER SUPPLY		68,611,274	38,593,976	30,017,2
						•		
					_			· ···

### STATE WATER COMMISSION PROJECT SUMMARY 2017-2019 Biennium

FLOOD CONTROL

pproved	swc				Approved	Total	Total	Feb-19
3y	No	Dept	Sponsor	Project	Date	Approved	Payments	Balance
			Flood Control:					
B 2020				Fargo Flood Control Project	4/19/2016	20,001,131	20,001,131	100 464 503
B 2020		5000		Fargo Metro Flood Diversion Authority 2015-2017	2/14/2019	124,874,956	2,713,363	122,161,593
	1771-01	5000		Grafton Flood Control Project	10/12/2016 12/18/2015	32,175,000 1,522	18,262,222 0	13,912,778 1,522
	1974-06 1974-09	5000 5000		Development of 2011 Flood Inundation Maps Mouse River Flood Control Design Engineering	4/12/2018	276,696	276,696	1,322
	1974-09	5000		Funding of 214 agreement between SRJB & USACE	12/5/2014	31,500	210,030	31,500
	1974-12	5000		Maple Diversion Design MI-4	4/12/2018	1,345,000	353,214	991,786
	1974-14	5000		StARR Program (Structure Acquisition, Relocation, or Ring Dike)	3/9/2016	5,895,975	3,691,691	2,204,284
	1974-13	5000	Souris River Joint WRD	Tierrecita Villejo Levee Design	4/12/2018	1,170,000	85,660	1,084,340
	1974-15	5000		Perkett Ditch Improvements	12/2/2016	404,593	274,341	130,252
	1974-16	5000		Corps of Engineers Feasibility Study MREFPP	4/12/2018	505,546	443,439	62,107
	1974-18	5000		Rural Reaches, Preliminary Engineering	10/12/2016	236,941	14,276	222,665
	1974-19	5000		4th Avenue Tieback Levee & Burlington Levee - Design Engineems		2,854,240	2,412,252	441,988
	1974-20	5000		Utility Relocations	10/12/2016	422,034	386,355	35,679
	1974-21	5000		Highway 83 Bypass & Bridge Replacement	10/12/2016	1,983,623	800,236	1,183,387 27,629,456
	1974-22	5000	Souris River Joint WRD	Broadway Pump Station Phases MI-1	3/29/2017	35,271,200	7,641,744 0	1,427,022
	1974-23	5000		Peterson Coulee Outlet	3/29/2017 7/20/2017	1,427,022 182,000	0	182,000
	1974-25	5000 5000		Flood Specific Emergency Action Plan for Ward Co. Phases MI-2, MI-3 Construction	8/23/2017	29,348,843	15,530,062	13,818,781
	1974-26 1974-27	5000	Souris River Joint WRD	Corps of Engineers Section 408 Review Through Section 2145	8/23/2017	74,750	74,750	10,010,701
	1974-27	5000	Souris River Joint WRD	Mouse River Park Bridge Design	4/12/2018	390,000	21,538	368,462
	1974-30	5000	Souris River Joint WRD	Sawer Bridge Design Project	4/12/2018	260,000	26,843	233,158
	1974-31	5000		Velva Bridge Design Project	4/12/2018	260,000	28,593	231,40
	1974-32	5000	Souris River Joint WRD	Phases MI-2, MI-3 Reallocation	4/12/2018	3,932,500	0	3,932,50
	2107-02	5000	City of Minot	SWIF 2018 Outfall Pipe Project	10/11/2018	756,211	90,069	666,14
	2122	5000	US Army Corps of Engineers	Development of Comprehensive Plan for Souris Basin	9/5/2017	302,500	193,929	108,57
	1344-04	5000	Valley City	Sheyenne River Valley Flood Control Project PHII	8/29/2016	58,414	38,278	20,13
	1504-01	5000	Valley City	Permanent Flood Protection Project	5/1/2015	477,445	422,018	55,42
	1504-03	5000	Valley City	Permanent Flood Protection PH III	12/9/2016	13,157,600	8,303,493	4,854,10
	1504-06	5000	Valley City	Permanent Flood Protection PH III & PH V	12/8/2017	914,175	471,542	442,63
	1504-07	5000	Valley City	Permanent Flood Protection PH III Construction	10/11/2018	1,786,179	0	1,786,17
	1344-02	5000	Lisbon	Sheyenne River Valley Flood Control Project	8/8/2016	1,000,582	896,611	103,97
	1991-01	5000	Lisbon	Permanent Flood Protection - Levee A Project	5/29/2014	0	0	
	1991-03	5000	Lisbon	Permanent Flood Protection - Levee C Project	3/11/2015	6,989	6,989	4
	1991-06	5000	Lisbon	Permanent Flood Protection - Levee E Project	3/9/2016	52,000	52,000	1
	1991-08	5000	Lisbon	Permanent Flood Protection - Levee D Project	4/12/2018	2,639,562	2,639,562	
	1991-10	5000	Lisbon	Permanent Flood Protection - Levee F Project	4/12/2018	4,264,000	3,708,211	555,789
	1991-13	5000	Lisbon	Permanent Flood Protection - Levee C & E Extension	2/14/2019	1,036,877	0	1,036,87
	2079-01	5000	Williston	West Williston Flood Control	12/9/2016	3,655,517	807,820 0	2,847,69 280,000
	2131	5000	Lower Heart River WRD	Flood Risk Reduction Project	6/14/2018	280,000	ŏ	391,74
	1059	5000	Bottineau Co WRD	Baumann Legal Drain	12/7/2018	391,742	0	274,54
	1180	5000	Richland Co WRD	Legal Drain #7 Channel Improvements	12/7/2018 4/12/2018	274,541 314,770	314,770	214,04
	2008	5000	City of Mapleton	Recertification of Flood Control Levee System Project Davenport Flood Risk Reduction	7/20/2017	35,000	34,999	
	2111	5000 5000	Maple River WRD Cass Count Joint WRD	Sheldon Subdivision Levee	10/11/2018	370,200	0,555	370,20
	2118 2124	5000	City of Belfield	Heart River & Tributaries Flood Control Study	11/8/2018	27,000	ŏ	27,00
	620	5000	Lower Heart WRD	Mandan Flood Control Protective Works (Levee)	6/22/2017	14,855	14,855	,
	1932	5000	Nelson Co. WRD	Michigan Spillway Rural Flood Assessment	3/9/2016	67,903	67,903	Ċ
	1705	5000		Red River Joint WRD Watershed Feasibility Study - Phase 2	9/21/2011	0	0	
	2073	5000	Walsh Co. WRD	Oslo Area Ag Levee Feasibility Study	7/6/2016	71,683	71,683	(
				Subtotal Flood Control		295,280,816	91,173,133	204,107,684
			Floodway Property Acquisitions:					
	1993-05	5000	Minot	Minot Phase - Floodway Acquisitions	4/12/2018	14,093,720	13,360,622	733,09
	1523-05	5000	Ward County/Minot	Ward County - Floodway Acquisitions	1/27/2012	6,015,347	5,878,250	137,09
	1504-05	5000	Valley City	Valley City - Floodway Acquisitions	12/8/2017	3,406,947	2,099,028	1,307,91
3 2371	2000-05	5000	Sawyer	Sawyer Phase - Floodway Acquisitions	6/13/2012	135,844	0	135,84
	1991-05 1987-05	5000 5000	Lisbon Burlington	Lisbon - Floodway Acquisition  Mouse River Enhanced Flood Plan Property Acquistion	12/9/2016 5/10/2017	603,300 2,166	539,371 2,166	63,92
	1567-05	5000	Bullington	Subtotal Floodway Property Acquisitions	0.1012011	24,257,324	21,879,437	2,377,887
				TOTAL 51 000 000TEO		240 522 440	113,052,569	206,485,571
			<b>-</b> .	TOTAL FLOOD CONTROL		319,538,140	113,032,509	200,400,07
			Revolving Loan Fund:					
	2077-16	1050	(General Water)	Valley City Flood Protection - Phase II Construction (LOAN)	12/9/2016	3,289,400	3,289,400	
			Valley City	Valley City Procedure Procedure Procedure Procedure Valley City Pre Design & Eng & Phase III Buyouts (LOAN)	12/9/2016	1,392,500	1,392,500	
	2077-15 2077-14	1050 1050		Permanent Flood Control	8/23/2017	900,000	900,000	
	2011-14	1050		remark rood control	0.20.20	555,555	,	
	2077-13	1050	(Water Supply) North Central Rural Water Consortium I	I Carpio Berhold Phase 2 (LOAN)	10/12/2016	215,000	215,000	
	2077-13	1050		Granville-Surrey-Deering Water Supply Project (LOAN)	10/12/2016	139,000	139,000	
	· ·-			REVOLVING LOAN TOTAL		5,935,900	5,935,900	

SWC Board Approved to Continue

### WATER CONVEYANCE

SE 1059 500 SWC 1070 500 SWC 1071 500 SWC 1088 500 SWC 1089 500 SE 1180 500 SE 1140 500 SWC 1222 500	VC	A						
SE 1056 200 SE 1059 500 SWC 1070 500 SWC 1071 500 SWC 1088 500 SE 1180 500 SE 1180 500 SE 1140 500 SWC 1222 500 SWC 1311 500 SWC 1331 500 SWC 1331 500 SWC 1520 5		Approved			Approved	Total	Total	
SE 1059 500 SWC 1070 500 SWC 1071 500 SWC 1088 500 SWC 1089 500 SE 1180 500 SWC 1222 500 SWC 1311 500 SWC 1314 500 SWC 1331 500 SWC 1331 500 SWC 1520 500 SWC 1520 500 SWC 1951 500 SWC 1950 500 SWC 1950 500 SWC 2088 500 SWC 2088 500 SWC 2108 500 SWC 2108 500 SWC 2108 500 SWC 2108 500	<u>Dep</u>	pt Biennum	Sponsor	Project	Date	Approved	Payments	Balance
EE 1059 500  EWC 1070 500  EWC 1071 500  EWC 1088 500  EE 1180 500  EE 1140 500  EWC 1311 500  EWC 1311 500  EWC 1314 500  EWC 1331 500  EWC 1520 500  EWC 1520 500  EWC 1520 500  EWC 1951 500  EWC 2049 500  EWC 2049 500  EWC 2088 500  EWC 2088 500  EWC 2108 500			Drain & Channel Improvemen	nt Projects:				
SWC 1070 500 SWC 1071 500 SWC 1088 500 SWC 1089 500 SE 1180 500 SE 1140 500 SWC 1311 500 SWC 1311 500 SWC 1314 500 SWC 1331 500 SWC 1520 500 SWC 1520 500 SWC 1520 500 SWC 1951 500 SWC 1951 500 SWC 1990 500 SWC 1990 500 SWC 2081 500 SWC 2088 500 SWC 2088 500 SWC 2108 500 SWC 2108 500 SWC 2108 500 SWC 2108 500	56 200	00 2015-17	Bottineau Co. WRD	Stead Legal Drain	2/16/2017	14,738	11,670	3,06
1071   500	59 500	00 2017-19	Bottineau Co WRD	Baumann Legal Drain	3/7/2018	41,427	0	41,42
### 1088	70 500	00 2015-17	Maple River WRD	Drain #14 Channel Improvements	3/29/2017	741,562	136,576	604,98
### 1089	71 500	00 2015-17	Maple River WRD	Cass County Drain #15 Channel Improvements	3/9/2016	282,561	179,516	103,04
E 1180 500 E 1140 500 WC 1222 500 WC 1311 500 WC 1314 500 WC 1331 500 WC 1486 500 WC 1520 500 WC 1520 500 WC 1951 500 WC 1951 500 WC 1978 500 WC 1990 500 E 2016 500 WC 2049 500 WC 2049 500 WC 2081 500 WC 2087 500 WC 2088 500 WC 2088 500 WC 2108 500 WC 2108 500 WC 2108 500	88 500	00 2015-17	Maple River WRD	Cass Drain #37 Channel Improvements	3/9/2016	215,157	77,902	137,2
E 1140 500 WC 1222 500 WC 1311 500 WC 1314 500 WC 1331 500 WC 1331 500 WC 1486 500 WC 1520 500 WC 1520 500 WC 1951 500 WC 1951 500 WC 1978 500 WC 1990 500 E 2016 500 WC 2049 500 WC 2081 500 WC 2081 500 WC 2081 500 WC 2088 500 WC 2088 500 WC 2108 500 E 2112 500	89 500	00 2015-17	Maple River WRD	Cass County Drain #39 Channel Improvements	3/9/2016	210,568	89,616	120,95
### 1222 500 ### 1	80 500	00 2015-17	Richland Co WRD	Legal Drain No. 7 Channel Improvements	5/11/2017	24,926	19,158	5,76
1311 500 1314 500 131	40 500	00 2015-17	Pembina Co. WRD	Drain 11 Outlet Extension Cost Overrun Project	7/7/2015	5,088	0	5,08
### 1314 500 ### 500 #	22 500	00 2015-17	Sargent Co WRD	Drain No 11 Channel Improvements	10/12/2016	1,378,376	0	1,378,37
### 1331	11 500	00 2015-17	Traill Co. WRD	Buxton Township Improvement District No. 68	3/9/2016	110,418	81,285	29,13
### 1331	14 500	00 2015-17	Wells Co. WRD	Hurdsfield Legal Drain	3/29/2017	644,292	0	644,29
### 1486			Richland Co WRD	Drain #14 Reconstruction	12/9/2016	252,738	179,852	72,88
WC         1520         500           WC         1520         500           WC         1951         500           WC         1951         500           WC         1978         500           WC         1990         500           EE         2016         500           WC         2049         500           WC         2088         500           WC         2081         500           WC         2081         500           WC         2088         500           WC         2088         500           WC         2108         500           EE         2112         500			Griggs Co. WRD	Thompson Bridge Outlet No. 4 Project	10/6/2015	621,661	0	621,60
### 1520			Walsh Co. WRD	Walsh County Drain 30-1	3/29/2017	282,307	184,245	98,00
WC 1951 500 WC 1951 500 WC 1978 500 WC 1990 500 E 2016 500 WC 2049 500 WC 2088 500 WC 2087 500 WC 2088 500 WC 2088 500 WC 2088 500 WC 2108 500 E 2112 500			Walsh Co. WRD	Walsh County Drain 30-2	10/11/2018	328,042	8,520	319,5
### 1951 500 ### 1978 500 ### 2016 500 ### 2016 500 ### 2016 500 ### 2049 500 ### 2088 500 ### 2081 500 ### 2081 500 ### 2088 500			Maple River WRD	Lynchburg Channel Improvements	7/6/2016	1,131,338	0	1,131,3
SWC 1978 500 SWC 1990 500 SWC 2016 500 SWC 2049 500 SWC 2081 500 SWC 2081 500 SWC 2087 500 SWC 2088 500 SWC 2108 500 SWC 2108 500			Maple River WRD	Lynchburg Channel Improvements	7/6/2016	23,412	2,829	20,58
### 1990			Richland-Sargent Joint WRD	RS Legal Drain #1 Extension & Channel Improvement	3/29/2017	378,000	301,388	76,6
EE 2016 500 WC 2049 500 WC 2088 500 WC 2081 500 WC 2087 500 WC 2088 500 WC 2088 500 EE 2112 500			Mercer Co. WRD	Lake Shore Estates High Flow Diversion Project	3/7/2012	43,821	. 0	43,82
SWC 2049 500 SWC 2088 500 SWC 2081 500 SWC 2087 500 SWC 2088 500 SWC 2108 500 SE 2112 500			Pembina Co. WRD	Establishment of Pembina County Drain No. 80	4/10/2017	74,965	39,404	35,56
#WC 2068 500 #WC 2081 500 #WC 2087 500 #WC 2088 500 #WC 2108 500 #E 2112 500			Grand Forks Co. WRD	Grand Forks Legal Drain No. 58	3/29/2017	1,481,850	0	1,481,85
WC 2081 500 WC 2087 500 WC 2088 500 WC 2108 500 EE 2112 500			Trail Co. WRD	Stavanger-Belmont Drain No. 52 Channel Impr	10/12/2016	414,652	294,513	120,1
WC 2087 500 WC 2088 500 WC 2108 500 EE 2112 500			Walsh Co. WRD	Drain #70	10/12/2016	562,429	474,246	88,18
SWC 2088 500 SWC 2108 500 SE 2112 500			Walsh Co. WRD	Drain #87/McLeod Drain	3/29/2017	5,273,586	2,186,498	3,087,0
WC 2108 500 E 2112 500			Pembina Co. WRD	Drain No. 79	12/9/2016	875,428	791,026	84,40
E 2112 500			Walsh Co. WRD	Walsh Co Drain #22	6/22/2017	266,086	184,910	81,1
			Pembina Co. WRD	Pembina Co Drain #81	7/30/2017	56,000	0	56,0
			Bottineau Co. WRD	Moen Legal Drain	9/6/2016	18,542	1,130	17,4
			Snagging & Clearing Project	e•				
SE 662 500	2 500	00 2015-17	Walsh Co. WRD	Park River Snagging & Clearing	2/17/2017	51,435	25,827	25,60
			Traill Co. WRD	Elm River Snagging & Clearing	6/21/2017	47,500	19,803	27,6
			Nelson Co WRD	Sheyenne River Snagging & Clearing	4/10/2017	19,700	0,000	19.70
			Ward Co. WRD	Meadowbrook Snagging & Clearing	6/21/2017	33,000	Ö	33,0

SWC Board Approved to Continue

TOTAL

5,289,915

15,905,605

10,615,690

### COMPLETED WATER CONVEYANCE

									Feb-19
• •	ed SWC		Approved		Btd	Approved Date	Total	Total	Balance
Ву	No	Dept	Biennum	Sponsor	Project	Date	Approved	Payments	Dalative
SWC	568	5000	2013-15	Southeast Cass WRD	Sheyenne River Reaches Snagging & Clearing Project	12/5/2014	10,312	10,312	1
SWC	568	5000	2015-17	Southeast Cass WRD	Sheyenne River Snagging & Clearing Reaches II	12/11/2015	27,905	2,451	25,45
SWC	568	5000	2015-17	Southeast Cass WRD	Sheyenne River Snagging & Clearing Reaches I	12/11/2015	73,902	0	73,90
SWC	568	5000	2015-17	Southeast Cass WRD	Sheyenne River Snagging & Clearing Reaches III	12/11/2015	87,035	0	87,03
SE	571	5000	2013-15	Oak Creek WRD	Oak Creek Snagging & Clearing Project	3/30/2015	1,107	0	1,10
SWC	710	5000	2015-17	Maple River WRD	Upper Swan Creek Channel Improvement Project	10/6/2015	62,061	33,484	28,57
SWC	1056	5000	2015-17	Bottineau Co. WRD	Tacoma Bitz Legal Drain	7/6/2016	210,572	49,978	160,59
SWC	1064	5000	2013-15	Rush River WRD	Cass County Drain No. 2 Channel Improvements Project	3/11/2015	41,683	0	41,68
SWC	1101	5000	2011-13	Dickey Co. WRD	Yorktown-Maple Drainage Improvement Dist No. 3	11/1/2017	798,562	459,210	339,35
SWC	1176	5000	2015-17	Richland Co. WRD	Legal Drain #2 Reconstruction/Extension Project	3/9/2016	224,231	33,758	190,47
SWC	1179	5000	2015-17	Richalnd Co. WRD	Legal Drain #5 (Lateral 27) Reconstruction	3/9/2016	180,353	10,937	169,41
SWC	1227	5000	2011-13	Traill Co. WRD	Mergenthal Drain No. 5 Reconstruction	9/15/2014	12,225	0	12,22
SWC	1231	5000	2015-17	Traill Co. WRD	Carson Drain No. 10 Channel Improvements	10/12/2016	141,322	110,912	30,41
SWC	1236	5000	2015-17	Traill Co. WRD	Murray Drain No. 17 Channel Improvements	10/12/2016	127,759	127,759	
SE	1328	5000	2015-17	North Cass Co. WRD	Drain No. 23 Channel Improv Preliminary Engineering	9/30/2015	921	0	92
SWC	1328	5000	2015-17	North Cass Co. WRD	Drain #23 Channel Improvements	3/9/2016	81,612	53,103	28,50
SE	1334	5000	2017-19	Traill Co WRD	Norway Drain No. 38	3/28/2018	61,917	61,917	
SWC	1891	5000	2015-17	Steele Co WRD	Drain No. 8 Channel Improvement	7/6/2016	2,599	2,599	1
SWC	1975	5000	2015-17	Walsh Co. WRD	Drain 31-1	10/12/2016	111,543	94,533	17,01
SWC	1977	5000			Jackson Township Improvement Dist. #1	5/20/2015	447,653	106,287	341,36
SE	1978	5000			RS Legal Dam #1 - Pre-Construction Engineering	10/24/2016	13,680	13,680	
SWC	2042	5000		Bottineau Co. WRD	Haas Coulee Legal Drain Phase II	6/22/2017	86,361	86,361	
SWC	2062	5000		Traill Co. WRD	Traill Co. Drain #64	7/6/2016	19,549	13,729	5,82
SWC	2074	5000		City of Wahpeton	Toe Drain & Encroachment Project	7/6/2016	1,125,482	1,125,482	·
	2074	5000		Southeast Cass WRD	Raymond-Mapleton Township Imp Dist #76	7/20/2017	3,043	3,043	
SE				Walsh Co. WRD	Sam Berg Coulee Drain	10/12/2016	182,775	86,233	96,54
SWC	2080	5000			Robinwood Bank Stabilization Project	10/6/2015	98,648	18,238	80,41
SWC	1523	5000		Ward Co. WRD		9/15/2014	47,768	10,250	47,76
SWC	1991	5000		City of Lisbon	Sheyenne Riverbank Stabilization Project	4/10/2017	8,177	8,170	47,10
SE	2058	5000	2015-17	City of Grafton	Grafton Debris Removal Plan	4/10/2017	0,177	0,170	
					SNAGGING & CLEARING PROJECTS				
SWC	568	5000	2015-17	Southeast Cass WRD	Sheyenne River Snagging & Clearing Reaches I,II,III	12/9/2016	150,073	150,073	
SE	1287	5000	2013-15	McHenry Co. WRD	Souris River Snagging & Clearing Project	2/3/2015	10,500	0	10,50
SE	1667	5000	2015-17	Traill Co. WRD	Goose River Snagging & Clearing	6/21/2017	47,500	43,811	3,68
					TOTAL		4,498,830	2,706,059	1,792,77

### GENERAL PROJECTS

									Feb-19
pprove	d SWC No	Dept	Approved Biennum	Sponsor	Project	Approved Date	Total Approved	Total Payments	Balance
				Hydrologic Investigations:					
E WC	1400 2041	3000 3000	2015-17 2017-19	Fireside Office Solutions USGS	Document Conversion (Water Permit Scanning) Stream Gage Joint Funding Agreement	3/28/2018 12/7/2018	21,125 422,870	19,899 140,957	1,22 281,91
200					Subtotal Hydrologic Investigations		443,995	160,856	283,13
				Devils Lake Basin Development:					
WC E	416-10 416-01	4700 5000	2015-17 2017-19	Operations Devils Lake Basin Joint WRB	Devils Lake Outlet Operations Board Manager	3/9/2016 6/14/2017	10,027,973 60,000	5,934,027 0	4,093,94 60,00
W. 1		3631501			Subtotal Devils Lake Basin Development		10,087,973	5,934,027	4,153,94
				General Water Management:					
wc	160	5000	2017-19	McLean Co WRD	Painted Woods Lake Flood Damage Reduction & Habital Neche Levee Certification Project	8/9/2018 3/21/2016	284,768 54,000	0 44,684	284,76 9,31
E E	274 364	5000 5000	2015-17 2017-19		Yanktonai Dam Emergency Action Plan	1/30/2019	11,793	0	11,79
Ē	390	5000	2015-17	Logan County WRD	Beaver Lake Dam Rehabilitation Feasibility Study	6/8/2016	16,076	0	16,07
	391	5000	2017-19	Sargent Co WRD	Silver Lake Dam Improvements	12/20/2018 12/7/2018	74,625 110,055	0	74,63 110,03
VC VC	394 399	5000 5000	2017-19 2017-19	Golden Valley Co WRD Barnes Co WRD	Odland Dam Rehabilitation Project Kathryn Dam Project	8/9/2018	754,875	0	754,8
	420	5000	2015-17	Hettinger Park Board	Mirror Lake Dam Emergency Action Plan	12/2/2016	24,400	12,827	11,5
	460	5000	2015-17	Griggs Co. WRD	Ueland Dam Rehabilitation Feasibility Study	5/20/2016	17,500	0	17,5
	477 512	5000 5000	2015-17 2015-17	Valley City Emmons County WRD	Mill Dam Rehabilitation Feasibilty Study Nieuwsma Dam Emergency Action Plan	6/8/2016 11/28/2016	15,073 7,532	12,136 812	2,9 6,7
	531	5000	2015-17	Benson Co WRD	Bouret Dam Rehabilitiation Feasibility Study	10/11/2016	12,118	10,109	2,0
	531	5000	2017-19	Benson Co WRD	Bouret Dam Rehabilitiation	12/20/2018	67,234	0	67,2
VC .	551	5000	2015-17	McHenry Co. WRD	Buffalo Lodge Lake Outlet	6/22/2017	134,915	73,375	61,5 40,0
,	561 667	5000 5000	2015-17 2017-19	City of Tioga Burke Co WRD	Tioga Dam EAP Northgate Dam 2 Emergency Action Plan	5/20/2016 9/5/2017	40,000 26,396	0	26,3
VC	848	5000	2017-19	Sargent Co WRD	Brummond/Lubke Dam	10/11/2018	317,111	0	317,1
:	849	5000	2015-17	Pembina Co. WRD	Renwick Dam Emergency Action Plan	9/29/2015	2,212	0	2,2
	849-01	5000	2017-19	Pembina Co. WRD	Goschke Dam Spillway Gate Retrofit	3/11/2019	75,000	0	75,0
VC VC	980 980	5000 5000	2015-17 2015-17	Cass Co. Joint WRD Cass Co. Joint WRD	Rush River Watershed Detention Study Upper Maple River Watershed Detention Study	1/7/2016 1/11/2016	127,697 128,039	12,487 46,371	115,2 81,6
VC	1264	5000	2013-17	Barnes Co WRD	Little Dam Repurposing Feasibility Study	6/17/2015	12,385	0	12,3
	1270	5000	2015-17	City of Wilton	Wilton Pond Dredging Recreation Project	12/29/2015	35,707	0	35,7
	1289	5000	2015-17	McKenzie Co. Weed Board	Control of Noxious Weeds on Sovereign Land	4/10/2017	44,010	16,461 24,055	27,5 80,6
IC IC	1296 1301	5000 5000	2015-17 2015-17	Pembina Co. WRD Richland Co. WRD	Tongue River NRCS Watershed Plan North Branch Antelope Creek NRCS Small Watershed	3/9/2016 3/9/2016	104,703 113,400	29,090	84,
C	1303	5000	2013-17	Sargent Co WRD	Gwinner Dam Improvement Feasibility Study Program	4/17/2015	20,181	0	20,
VC	1303	5000	2015-17	Sargent Co WRD	Shortfoot Creek Watershed Planning Program	3/9/2016	109,047	12,529	96,
VC	1389	5000	2013-15	Bank of ND	BND AgPace Program	12/13/2013	170,365	120,000	50,3 260,8
VC	1401 1403	5000 5000	2015-17 2017-19	Pembina Co. WRD NDSU	International Boundary Roadway Dike Pembina ND Water Resource Institute grant student stipends	7/20/2017 1/14/2019	294,528 25,000	33,653 0	25,0
	1444	5000	2017-19	City of Pembina	Flood Protection System Certification	4/19/2016	1,657	ō	1,6
	1453	5000	2015-17	Hettinger County WRD	Karey Dam Rehabilitation Feasibility Study	5/23/2016	6,853	0	6,8
	1453	5000	2017-19	Hettinger County WRD	Karey Dam Rehabilitation Design & Planning	12/14/2018	67,916	19,632 1,323,487	48,2 701,5
NC NC	1851-01 1859	5000 5000	2015-17 2017-15	ND State Water Commission ND Dept of Health	Drought Disaster Livestock Water Supply Assistance NPS Pollution	2/8/2018 8/23/2017	2,025,000 200,000	91,955	108,0
VC	2115	5000	2017-13	0	(PMP) Probable Maximum Precipitation Estimates	10/11/2018	600,000	0	600,0
VC	1968	5000	2015-17	Garrison Diversion	MM 15 Irrigation Project	3/29/2017	321,781	228,166	93,6
VC	1968	5000	2015-17	Garrison Diversion	MM 42L Irrigation Project	8/23/2017	937,207	888,547 0	48,6 1,673,1
VC VC	1968 2050-68	5000 5000	2017-19 2017-19	Garrison Diversion Valley City	MM 0 and MM 0.4 Irrigation Project Valley City Membrane Replacement Project	12/7/2018 2/8/2018	1,673,793 586,350	0	586,3
	2055	5000	2017-13	Red River Joint Water Resource Distrist	Lower Red Basin Regional Detention Study	7/17/2015	45,500	Ō	45,
vc	2059	5000	2015-17	Park River Joint WRD	North Branch Park River NRCS Watershed Study	10/6/2015	81,200	0	81,:
VC	2060	5000	2015-17	Walsh Co. WRD	Forest River Watershed Study	4/10/2017	154,012	0	154, 279,
VC	2060	5000 5000	2017-19 2015-17	Walsh Co. WRD Garrision Diversion Conservancy Dist	Matejcek Dam Rehabilitation Mile Marker 42 Irrigation Project	10/11/2018 5/20/2016	279,750 29,741	0	29,
	2070 2071	5000	2015-17	Foster County WRD	Alkali Lake High Water Feasibilitly Study	4/19/2016	4,830	o	4,
	2072	5000	2015-17	Barnes Co WRD	Ten Mile Lake Flood Risk Reduction Project	6/8/2016	36,812	0	36,
VC	2074	5000	2015-17	City of Wahpeton	Flood Control - Levee Certification	7/6/2016	247,500 265,000	0	247, 265,
IC IC	2074	5000 5000	2015-17 2015-17	City of Wahpeton Ward Co. WRD	Breakout Easements Second Larson Coulee Detention Pond	7/6/2016 7/6/2016	602,307	0	602
IC IC	2075 2083	5000	2015-17	Pembina Co. WRD	Herzog Dam Gate & Catwalk Retrofit - Construction	10/12/2016	114,632	809	113,
	2085	5000	2015-17	Adams Co WRD	Orange Dam Rehabilitation Feasibility Study	10/13/2016	10,770	1,930	8,
	2089	5000	2015-17	Maple River WRD	Tower Township Improvement District No. 77 Study	12/19/2016	28,175	11,717 11,944	16, 12,
	2090	5000 5000	2015-17 2017-19	International Water Institute International Water Institute	River Watch Program River of Dreams Program	1/12/2017 6/6/2018	24,150 23,275	11,944	23,
C	2090-02 2096	5000	2017-19	Southeast Cass WRD	Sheyenne-Maple Flood Control Dist #2 Improvements	3/29/2017	1,035,358	43,943	991,
	2109	5000	2017-19	Logan County WRD	McKenna Lake Feasibility Study	6/21/2017	2,247	0	2,
	2109	5000	2017-19	Logan County WRD	McKenna Lake Hydrologic Study	9/12/2018	72,167	0	72,
/C	2123	5000	2017-19 2013-15	Geotech, Inc. Trout, Raley, Montano, Witwer, & Freem	Airborne Electromagnetic (AEM) 2018	8/9/2018 11/17/2015	425,000 46,785	0 275	425, 46,
	1396-01 AOC/IRA	5000 5000	2013-15	ND Irrigation Association	Water Imgation Funding	10/3/2017	75,000	75,000	
VC	PS/IRR/LOW	5000	2017-19	Lower Yellowstone Irrigation District #2	Lateral W Irrigation Project	6/14/2018	692,500	116,706	575
	AOC/WEF	5000	2017-19	ND Water Education Foundation	ND Water Magazine	8/2/2017	26,000	19,500	6, 50,
VC	AOC/RRC	5000	2017-19	Red River Basin Commission	Red River Basin Commission Contractor ARBI's Outreach Efforts	6/22/2017 6/22/2017	200,000 100,000	150,000 50,000	50,
VC	AOC/ASS PS/WRD/UPP	5000 5000	2017-19 2017-19	Assiniboine River Basin Inititiative Upper Sheyenne River Joint WRB	USRJWB Operational Costs	6/20/2017	6,000	5,143	00,
	PS/WRD/MRJ	5000	2017-19	Missouri River Joint WRB	MRRIC Terry Fleck	6/7/2017	45,000	18,140	26,
	PS/WRD/MRJ	5000	2017-19	Missouri River Joint WRB	Board Operational Costs	6/7/2017 5/10/2017	10,000 21,140	4,658 0	5, 21,
E	PS/WRD/LOW	5000	2015-17	Lower Heart WRD	Lower Heart Flood Contral Study  Subtotal General Projects	3/ 10/2017	14,356,153	3,510,140	10,846,0
27.69	The state of		-010 3050		Subtotal General Projects		14,000,100	0,010,140	10,010,0

SWC Board Approved to Continue

COMPLETED GENERAL PROJECTS

							T-4-1	Tatal	Feb-19
opproved By	SWC No	Dept	Approved		Project	Approved Date	Total Approved	Total Payments	Balance
<u>y</u>	NU	рері	Dieiuiuiii	Оронзон	110)04				
					Hydrologic Investigations:	0005/0047	10.500	10.500	(
	1396		2017-19		Maintain Gaging Station East of Lisbon Sheyenne River	9/25/2017		105,500	, i
_	989	3000			Water Sampling Testing	9/25/2017	105,500	553,790	
	2041		2017-19		Stream Gage Joint Funding Agreement	12/8/2017	553,790	•	
WC	2041	3000	2015-17	USGS	Stream Gage Joint Funding Agreement	10/12/2016	136,028	136,028	•
					Subtotal Hydrologic Investigations		805,818	805,818	•
WC	322	5000	2009-11	ND Water Education Four	ND Water: A Century of Challenge	2/22/2010	36,800	35,000	1,80
	346	5000	2015-17	Williams County WRD	Epping Dam Spillway Reconstruction	3/29/2017	19,499	19,439	6
	347	5000		City of Velva	City of Velva's Flood Control Levee System Certification	3/28/2011	32,497	32,497	
	394			Golden Valley Co WRD	Odland Dam Rehabilitiation Feasibility Study	10/13/2016	13,220	13,220	
	399	5000	2013-15	Barnes Co WRD	Kathryn Dam Feasibility Study	9/19/2014	12,742	7,061	5,68
	479	5000	2017-19	Morton Co Parks & Recre	Fish Creek Dam Rehabilitiation	10/4/2017	62,970	62,970	
	494			Nelson Co. WRD	McVille Dam Emergency Action Plan	5/3/2018	10,000	10,000	
	841			Maple River WRD	Garsteig Dam Repair Project	1/26/2015	18,661	0	18,66
	848			Sargent Co WRD	Tewaukon WS-T-7 (Nelson) Dam EAP	12/18/2015	12,180	1,132	11,04
	848			Sargent Co WRD	Tewaukon WS-T-1-A (Brummond-Lubke) Dam EAP	12/18/2015	12,016	1,180	10,83
	980			Cass Co. Joint WRD	Swan Creek Watershed Detention Study PHII	3/11/2015	122,666	2,152	120,51
	1273			City of Oakes	James River Bank Stabilization	12/11/2015	262,500	76,927	185,57
E	1296	5000		Pembina Co. WRD	Bathgate-Hamilton & Carlisle Watershed Study	10/17/2013	6,726	6,726	
E	1303			Sargent Co WRD	Gwinner Dam Breach Project	3/21/2018	44,364	42,673	1,69
E	1396		2017-19		Water Level Monitoring of Missouri River	9/7/2017	15,000	15,000	
E	1403		2017-19		ND Water Resource Institute grant student stipends	1/9/2018	25,000	25,000	
E E	1418	5000		City of Bisbee	Big coulee Dam EAP	5/10/2017	11,320	11,095	22
				Carlson McCain, Inc.	Ordinary High Water Mark Delineations Left Bank of Missouri F	12/2/2016	2,000	2,000	
E	1625				Red River Basin Non-NRCS Rural/Farmstead Ring Dike Progr.	6/23/2009	177,864	2,000	177.86
WC	1638		2009-11			5/23/2016	2,625	2,625	,,,,,,
E	1808			Steele Co WRD	Beaver Creek Dam Safety Inspection	5/20/2016	12,800	6,146	6,65
E	1878-02			Maple-Steele Joint WRD	Upper Maple River Dam EAP	3/17/2014	51,614	0,140	51,61
WC	1968			Garrison Diversion	McClusky Canal Mile Marker 10 & 49 Irrigation Project		23,200	23.200	31,01
E	1974		2015-17		Installation of 5 Rapid Deployment Gages in the Mouse River	3/23/2017	12,367	12,367	
E	1974		2015-17		Regulated Streamflow Frequency for the Upper Souris River B:	12/16/2016	125.000	125.000	
	1986			ND Dept Agriculture	Wildlife Services 17-201	8/22/2017			
WC	2065			Cass Co. Joint WRD	Lake Bertha Flood Control Project No. 75	3/9/2016	201,350	201,350	
WC	2066			Southeast Cass WRD	Sheyenne-Maple Flood Control Dist #1 Mitigation Improvement	3/9/2016	169,201	169,201	
E	2069			Center Township	Wild Rice River Bank Stabilization	4/19/2016	954	954	
E	2076			Elm River Joint WRD	Elm River Dam #1 Modification Study	7/6/2016	9,503	9,503	
E	2094	5000	2015-17	McLean Co WRD	Lower Buffalo Creek Flood Management Feasibility	6/7/2017	7,539	7,534	
E	2079-01	5000	2015-17	City of Williston	West Williston Flood Control	10/24/2016	39,800	39,900	
E	2099	5000	2017-19	City of Hunter	Hunter Dam Emergency Action Plant	2/22/2018	46,108	46,108	
WC	2107-01	5000	2015-17	City of Minot	Levee Repair & Bank Stabilization Project	6/14/2018	581,476	581,476	
E	2114	5000	2017-19	HDR Engineering	LCCA & EA Guidance Workshop	5/17/2018	9,804	9,804	
(B1020	2114	5000	2017-19	HDR Engineering	Economic Analysis-Flood Control & Conveyance Projects	12/28/2017	74,093	74,093	
B1020				HDR Engineering	Life Cycle Cost Analysis Guidelines & Process Development	12/28/2017	59,263	59,263	
SE	AOC/MIS			Missouri River Advisory (		8/3/2017	2,000	2,000	
E	AOC/WRD				r ND Water Managers Handbook	6/21/2017	24,750	24,750	
SE	AOC/WEF/TO			ND Water Education Fou		4/30/2018	2,500	2,500	
SE	NDAWN		2017-19		NDAWN CENTER	3/13/2018	1,500	1,500	
SWC	PS/WRD/ELM			Elm River Joint WRD	Dam #3 Safety Improvements Project	9/15/2014	5,672	. 0	5,6
					Subtotal General Projects		2,361,243	1,763,346	597,89
				<del></del>	TOTAL		3,167,061	2,569,164	597,89

Water Supply Bucket 2017-2019					
Bucket Total		\$120,125,000			
Obligated This Biennium	Grand Forks - Water Treatment Plant	\$30,000,000			
	Lake Agassiz Water Authority - Red River Valley Water Supply	\$17,000,000			
	Lincoln - Water Supply Main	\$1,130,000			
	Mandan - Sunset Reservoir Transmission Line	\$3,135,000			
	Mercer - McLean Sheridan Connection	\$166,950			
	State Water Commission - Northwest Area Water Supply	\$14,600,000			
	New Town - Water Tower	\$1,940,000			
	State Water Commission - Southwest Pipeline Project	\$13,500,000			
	West Fargo - Brooks Harbor Water Tower	\$1,950,000			
	West Fargo - North Loop Connection	\$510,000			
	West Fargo - West Loop Connection	\$1,110,000			
	Western Area Water Supply - Phase 5	\$20,000,000			
	Williston - US Highway 2 Water Main	\$434,400			
	Williston - 9th Ave E Water Main	\$246,000			
	Williston - 18th St Water Main	\$2,090,000			
	Wing - Water Tower	\$72,000			
Remaining Balance	e	\$12,240,650			
Money Turned Back		\$2,497,208			
Remaining Balance	P	\$14,737,858			
Tromaining Data ne					
April 2019 Agenda		\$0			
Remaining Balance	e	\$14,737,858			
Pending Request	Mandan - Raw Water Intake	\$10,977,000			
Previously Planned	Lake Agassiz Water Authority - Red River Valley Water Supply	\$13,000,000			

	Rural Water Supply Bucket 2017-2019	
Bucket Total		\$27,000,000
Obligated This Biennium	East Central Regional Water District - Grand Forks System	\$4,150,000
	East Central Regional Water District - Traill System	\$1,396,880
	East Central Regional Water District - Agassiz WUD	\$232,795
	East Central Regional Water District - Larimore	\$513,750
	Greater Ramsey Water District - Devils Lake Regionalization	\$599,000
	Northeast Regional Water District - Master Plan	\$107,000
	North Prairie Rural Water District - Mountrail County	\$6,516,000
	Southeast Water User District - Expansion System Wide	\$2,749,000
	Stutsman Rural Water District - Phase 6 Pettibone	\$2,100,000
	Walsh Rural Water District - System Improvements	\$1,300,000
	North Prairie Rural Water District - Silver Spring Surrey	\$107,430
	North Prairie Rural Water District - Reservoir 9	\$1,114,620
	Cass Rural Water User District - Horace Tank	\$1,846,000
	McLean-Sheridan Rural Water District - Turtle Lake Tower	\$2,378,450
	Tri-County Rural Water District - McVille Connection	\$2,803,250
Remaining Balance		(\$914,175.00)
Money Turned Back		\$952,515
Remaining Balance		\$38,340
April 2019 Agenda		\$0
Remaining Balance		\$38,340
Planned Yet This Biennium		\$0
Remaining Balance		\$38,340

Flood Control Bucket 2017-2019				
Bucket Total	\$136,000,000			
Obligated This Biennium	Mouse River Flood Control	\$63,907,784		
	Valley City Flood Control	\$2,171,925		
	*Pembina Co. WRD	\$56,000		
	*SE Cass WRD	\$3,043		
	*Bottineau Co. WRD	\$41,427		
	*Traill Co. WRD	\$61,917		
	Mapleton Re-Certification	\$213,670		
	Lower Heart Flood Control	\$280,000		
	Davenport Flood Risk Reduction	\$35,000		
	Michigan Spillway Flood Assessment	\$42,053		
	Valley City Flood Control Phase III Construction	\$1,786,179		
	City of Minot SWIF	\$387,433		
	Sheldon Subdivision Levee	\$370,200		
	City of Belfield	\$27,000		
	*Walsh County Drain 30-2	\$328,042		
	*Richland County Drain 7	\$274,541		
	*Bottineau County Bauman Drain	\$391,742		
	Fargo Flood Control	\$66,500,000		
Remaining Balance		(\$877,956)		
Money Turned Back		\$1,812,153		
Remaining Balance		\$934,197		
Considered This Mastir	Valley City	\$480,283		
Considered This Meeting	Minot SWIF	\$214,279		
Remaining Balance	,	\$239,635		
Not In Water Plan	City of Davenport	\$2,083,600		
Remaining Conveyance	*Tri-County Drain	\$737,050		

<sup>\*</sup> Conveyance Projects

	General Water Management Bucket 2017-2019	
Bucket Total		\$15,750,000
Obligated This Biennium	Garrison Diversion Unit, Mile 42 Irrigation	\$937,207
	Drought Disaster Livestock Water Supply	\$500,000
	Drought Disaster Livestock Water Supply	\$775,000
	Drought Disaster Livestock Water Supply	\$500,000
	Valley City Water Treatment Plant	\$586,350
	USGS Cooperative Hydrologic Monitoring	\$553,790
	Wildlife Services - ND Dept. of Agriculture	\$125,000
	Yellowstone Irrigation District	\$692,500
	NPS Pollution - Dept. of Health	\$200,000
	Red River Basin Commission	\$200,000
	Painted Woods Lake Flood Damage Reduction	\$284,768
	Kathryn Dam	\$754,875
	AEM	\$425,000
	Assiniboine Outreach	\$100,000
	Various State Engineer Approvals	\$916,479
	Matacjek Dam	\$279,750
	Brummond-Lubke Dam	\$317,111
	PMP Update	\$600,000
	Garrison Diversion MM 0 and 0.4 Irrigation Project	\$1,673,793
	USGS Cooperative Gaging Network	\$422,870
	Odland Dam Engineering	\$110,055
	Karey Dam Rehabilitation Engineering	\$67,916
	Silver Lake Dam Improvements	\$74,625
	Bouret Dam Rehabilitation Engineering	\$67,234
Remaining Balance		\$4,585,677
Money Turned Back	T	\$597,897
Remaining Balance		\$5,183,574
	Davila Laka Mitigation*	<b>\$2.500.000</b>
	Devils Lake Mitigation*	\$2,500,000
Considered This Mastine	Upper Maple River Dam  Bouret Dam	\$84,240
Considered This Meeting		\$397,000
	Karey Dam	\$617,000
Devet de Dele	Goschke Dam	\$44,010
Remaining Balance		\$1,541,324

City Hall 254 2nd Ave NE PO Box 390 Valley City, ND 58072-0390



### **APPENDIX B**

Phone: 701-845-1700 Fax: 701-845-4588 www.valleycity.us

February 22, 2019

North Dakota State Water Commission ATTN: Cost-Share Program 900 E Boulevard Ave Bismarck, ND 58505-0850

Re: City of Valley City
Permanent Flood Protection
Cost-Share Request

Dear State Water Commission:

RECEIVED
FEB 2 5 2019
STATE WATER COMMISSION

The City of Valley City is requesting funding to move forward with bidding the next phase of Permanent Flood Protection. As discussed in previous meetings and requests, the City of Valley City has experienced numerous flood events in recent years and the proposed flood projects will mitigate these impacts and provide a long-term solution to flooding. The proposed request includes the construction aspects of the project.

The proposed erosion control sites cover two areas where the Sheyenne River has eroded the bank and is threatening to impede emergency flood protection measures when needed (see Attachments). This project will consist of earthwork, fabric, riprap, and erosion control items. Permanent flood protection is not planned in these areas for several years; however, the erosion control is necessary at this time to ensure emergency measures may be implemented, if needed. The estimated construction cost for these sites is approximately \$600,354. The current funding request includes monies for construction and construction engineering. A previous request in December 2017 included surveying, design engineering, and permitting of the project areas. Attached is a preliminary opinion of cost for the project and the preliminary construction plans. The City is requesting 80% cost-share or \$480,283 (State) in grant for construction and construction engineering of the project. This is consistent with cost-share requests for construction costs previously established.

Below is a summary of the cost-share request for construction:

Erosion Control Sites	Total	State	Local
Construction (80%)	\$ 496,160	\$ 396,928	\$ 99,232
Construction Contingency (80%)	\$ 49,616	\$ 39,693	\$ 9,923
Construction Engineering (80%)	\$ 54,578	\$ 43,662	\$ 10,916
Total	\$ 600,354	\$ 480,283	\$ 120,071

The City of Valley City is also requesting a waiver from the selection process and to continue utilizing our engineer, KLJ for the continuation of this project.

If you have any questions or concerns, please contact me at 701-845-1700.

Sincerely,

City of Valley City

David Schelkoph City Administrator

Attachments: Cost Estimate, Cost-Share Form, Preliminary Construction Plans



RECEIVED

FEB 2 5 2019

STATE WATER COMMISSION

This form is to be filled out by the project or program sponsor with State Water Commission staff assistance as needed. Applications for cost-share are accepted at any time. However, applications received less than 45 days before a State Water Commission meeting will be held for consideration at the next scheduled meeting.

Please answer the following questions as completely as possible. Supporting documents such as maps, detailed cost estimates, and engineering reports should be attached to this form. If additional space is required, please use extra sheets as necessary.

For information regarding cost-share program eligibility see the State Water Commission Cost-Share Policy, Procedure, and General Requirements – available upon request or at www.swc.nd.gov.

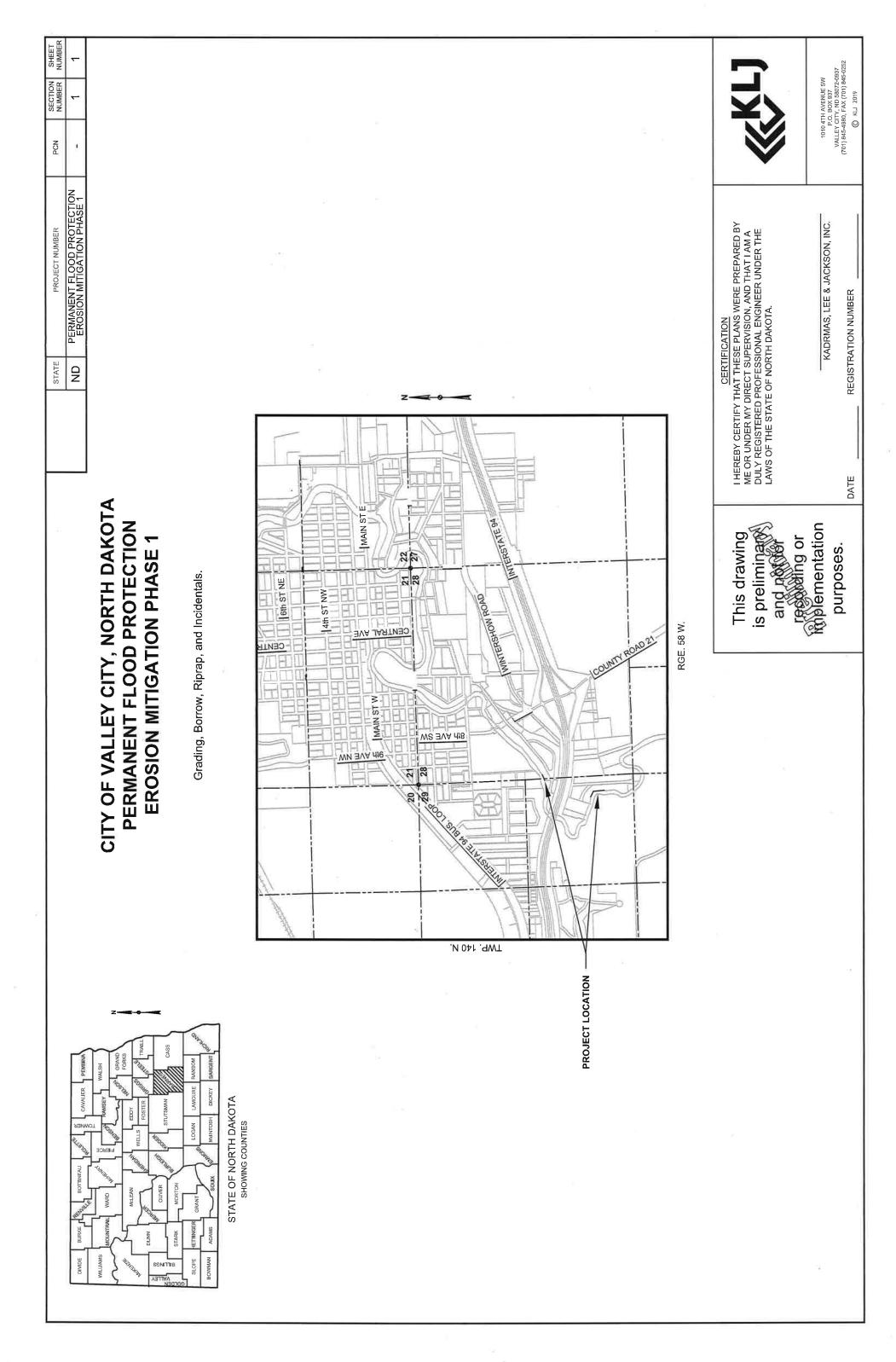
Project, Program, Or Stu- VC Permanend Flood P		Control Sites				
Sponsor(s) City of Valley City						
County Barnes		City Valley City				Township/Range/Section T140 N / R58W
Description Of Request	✓ New U	odated (previou	ısly submitte	d)		
Specific Needs Addresse Construction Cost Share		gram, Or Study				
If Study, What Type	☐ Water Supply	Hydrologic	Floodp	olain Mgmt.	☐ Feasi	bility
If Project/Program						
✓ Flood Control	Multi-Purpose	<b>☑</b> Ba	ank Stabiliza	ation	☐ Dam	Safety/EAP
Recreation	☐ Water Supply	☐ Sı	nagging & C	learing	Prope	erty Acquisition
☐ Irrigation	☐ Water Retention	on R	ural Flood C	ontrol	Other	r
Are Connections Of New	Rural Customers Loca	ated Within The	Extra-Territ	orial Jurisdic	tion Of Mu	nicipality? Yes No
Jurisdictions/Stakeholder City of Valley City	rs Involved					
Description Of Problem C	or Need And How Proj	ect Addresses	That Probler	n Or Need		
City encountered a reco the natural vegetation the accelerated during ever	ord flood only to repenat supported the riven non-flooding years. Formanent flood prote	at it with a ne- er banks at the The propose ction is not pla	ar record floor e erosion s d project is anned in the	ood in the spites. Withou to armor the	pring of 20 It the natu e two eros	elt. During the spring of 2009, Valley 011. Repeated flooding has eroded ral vegetation, the erosion has been sion sites by utilizing riprap within the years; however, erosion control in
Has Feasibility Study Bee	en Completed?	✓ Yes	□No	Ongoing	g 🔲	Not Applicable
Has Engineering Design	Been Completed?	<b>✓</b> Yes	☐ No	Ongoing	g 🔲	Not Applicable
Have Land Or Easements	s Been Acquired?	✓ Yes	☐ No	Ongoing	g 🔲	Not Applicable

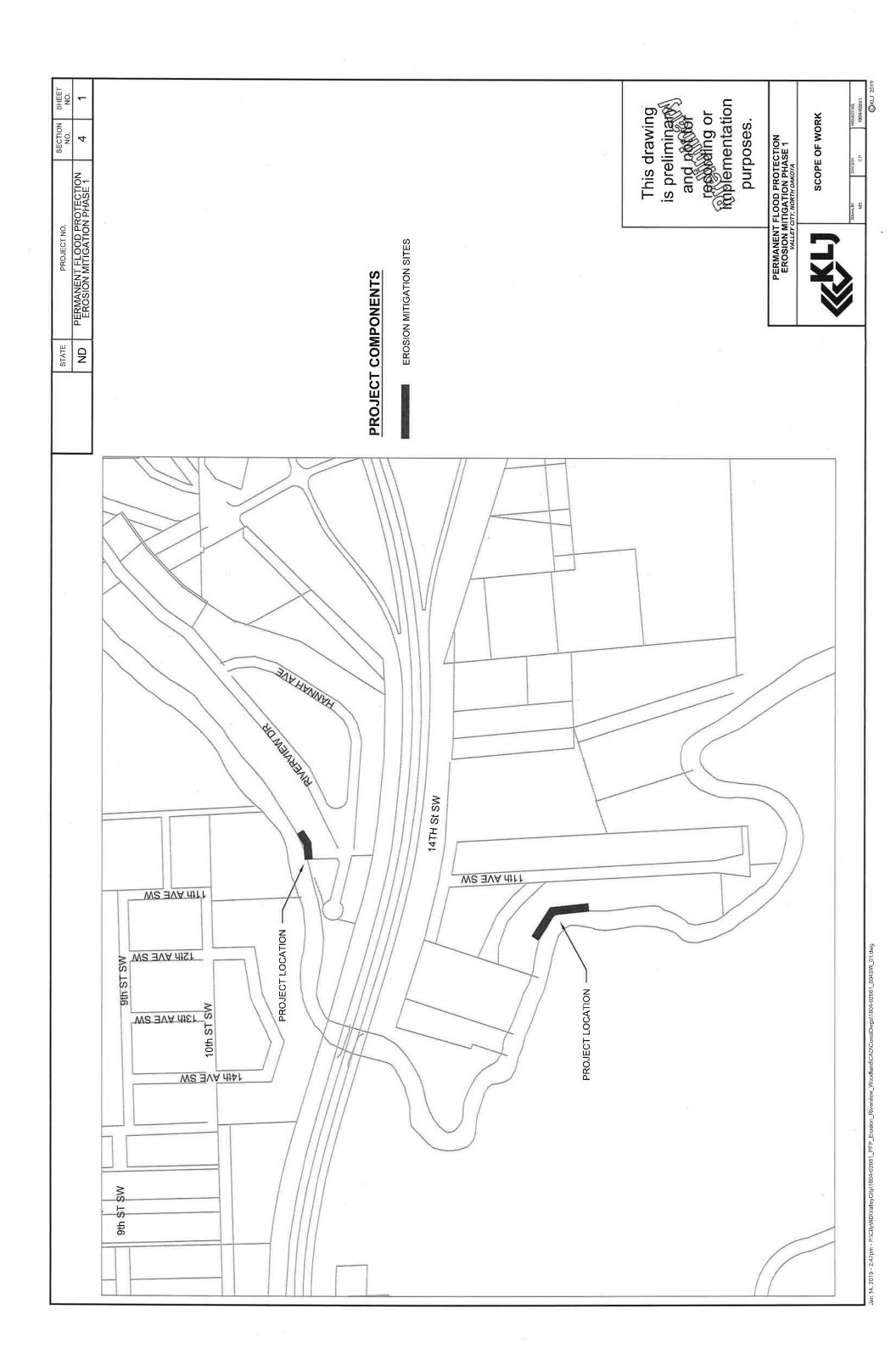
Page 2 of 2					
Have You Applied For Any	State Permits?	Yes	<b>☑</b> No	☐ Not Applicable	
If Yes, Please Explain					
Have You Been Approved	For Any State Permits?	Yes	<b>☑</b> No	☐ Not Applicable	
If Yes, Please Explain					
Have You Applied For Any	Local Permits?	Yes	<b>☑</b> No	☐ Not Applicable	
If Yes, Please Explain					
Have You Been Approved	For Any Local Permits?	Yes	<b>☑</b> No	☐ Not Applicable	
If Yes, Please Explain					
Briefly Explain The Level C The project has been pre	esented at 7 neighborho	ood meetings	in 2015/201		
concerns, etc.)? No		100 May 200 Ma		uisition, permits, funding, local	, opposition, environmental
Funding Timeline (carefully	consider when SWC cos	t-share will be	needed)		
Source	Total Cost		017-2019 17-6/30/19	2019-2021 7/1/19-6/30/21	Beyond 7/1/21
Federal	\$	\$		\$	\$
State Water Commission	\$ 113,000,000.00	\$ 480,28	3.00	\$ 11,260,000.00	\$ 66,740,000.00
Other State	\$	\$		\$	\$
Local	\$ 30,000,000.00	\$ 120,07	1.00	\$ 2,790,000.00	\$ 16,210,000.00
Total	\$ 143,000,000.00	\$ 600,35	4.00	\$ 14,050,000.00	\$ 82,950,000.00
List All Other State Of Nor None	th Dakota Funding Source	es (Grant or Lo	an), For Whi	ch You Have Applied	
Please Explain Implement Bid late spring, early sur			And Their C	Current Status	
Have Assessment Districts	s Been Formed?	Yes	<b>☑</b> No	Ongoing Not	Applicable
Submitted By David Schelkoph, City A	dministrator				Date
Address		City	8	State	ZIP Code
PO Box 390		Valley Cit		ND	58072
Telephone Number 701-845-1700			Enginee 701-845	er Telephone Number 5-9446	
Sponsor Email Address dschelkoph@valleycity.u	IS		1.00	er Email Address etersen@kljeng.com	
I Certify That, To The Best	Of My Knowledge, The P	rovided Inform	nation Is True	e And Accurate.	
Signature		1			Date /22/19
		_			

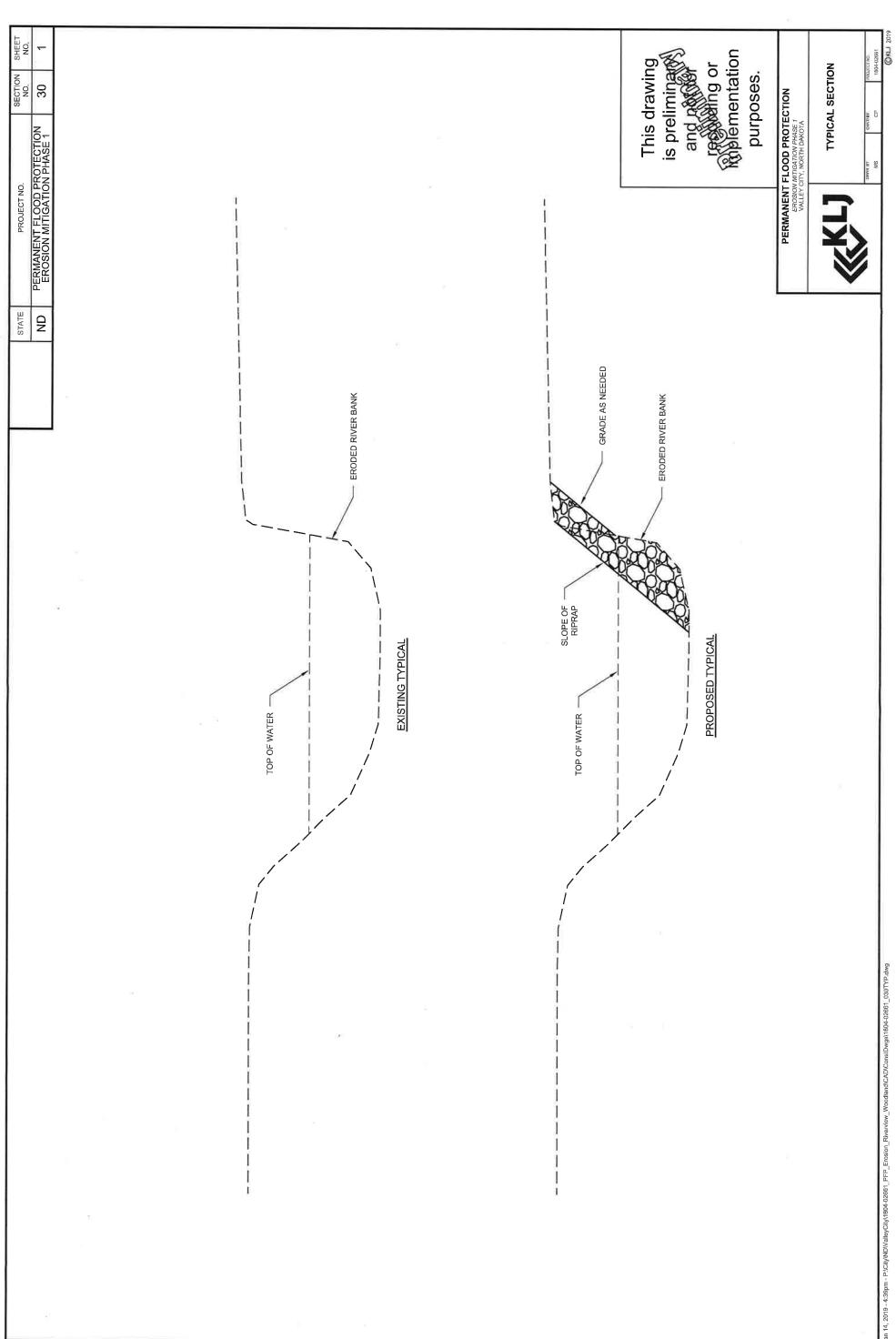
MAIL TO:

# OPINION OF COST PERMANENT FLOOD PROTECTION Erosion Mitigation Phase 1 Valley City, North Dakota


0.8 1 L SUM \$ 100,000.00 \$ 100,000.00 14 17 EA \$ 1,000.00 \$ 17,000.00 0.23 0.29 ACRE \$ 20,000.00 \$ 5,800.00 500 CY \$ 30.00 \$ 15,000.00 2,222 2,778 CY \$ 120.00 \$ 333,360.00 2,222 2,778 CY \$ 40.00 \$ 333,360.00 CONTINGENCY (10%) = \$ 496,160.00 \$ 396,928.00 CONTINGENCY (10%) = \$ 496,160.00 \$ 34,662.00 1	RIVERVIEW DR	WOODLAND	TOTAL	TIND		UNIT		CURRENT			
14 17 EA \$ 1,000.00 \$ 17,000.00  0.23 ACRE \$ 20,000.00 \$ 5,800.00  400 625 CY \$ 30.00 \$ 15,000.00  2,222 2,778 CY \$ 120.00 \$ 333,360.00  ESTIMATED CONSTRUCTION ENGINEERING \$ 39,693.00 \$ 10 and the construction engineering \$ 100,000 \$ 10	0.2	0.8	<b>~</b>	L SUM	<b>↔</b>	100,000.00	€9	100,000.00			
0.23	3	4	17	ā	G	1,000.00	₩	17,000.00			
400         500         CY         \$ 30.00         \$ 15,000.00           500         625         CY         \$ 40.00         \$ 333,360.00           2,222         2,778         CY         \$ 120.00         \$ 333,360.00           State Share (80%)         Local Share (80%)         Local Share (80%)         Local Share (80%)         \$ 496,160.00         \$ 396,928.00         \$ 1000 CY           CONTINGENCY (10%) = 349,160.00         \$ 496,160.00         \$ 39,693.00         \$ 1000 CY	90.0	0.23	0.29	ACRE	49	20,000.00	€9	5,800.00			
500 625 CY \$ 40.00 \$ 25,000.00  2,222 2,778 CY \$ 120.00 \$ 333,360.00  ESTIMATED CONSTRUCTION COST = \$ 496,160.00 \$ 396,928.00 \$ CONTINGENCY (10%) = \$ 496,160.00 \$ 396,928.00 \$ CONSTRUCTION ENGINEERING = \$ 54,578.00 \$ 43,662.00 \$ 100.283.00	100	400	200	გ	G	30.00	€9	15,000.00			
2,222 2,778 CY \$ 120.00 \$ 333,360.00  ESTIMATED CONSTRUCTION COST = \$ 496,160.00 \$ 396,928.00 \$ CONTINGENCY (10%) = \$ 49,616.00 \$ 39,693.00 \$ CONSTRUCTION ENGINEERING = \$ 54,578.00 \$ 43,662.00 \$ 1  TOTAL COST = \$ 600,354.00 \$ 480,283.00 \$ 1	125	200	625	გ	<b>6</b>	40.00	<del>69</del>	25,000.00			
State Share (80%) Local Shates (80%) Local Shates (80%) Local Shates (80%) Local Shates (80%) Sh	556	2,222	2,778	≿	<b>↔</b>	120.00	↔	333,360.00			
\$ 496,160.00 \$ 396,928.00 \$ \$ 49,616.00 \$ 39,693.00 \$ \$ 54,578.00 \$ 43,662.00 \$ \$ 600,354.00 \$ 480,283.00 \$									State Share (80%)		al Share (20%)
\$ 49,616.00 \$ 39,693.00 \$ \$ 54,578.00 \$ 43,662.00 \$ \$ 600,354.00 \$ 480,283.00 \$			ESTIMA.	TED CONSTR	UCTIC	N COST =	₩	496,160.00	\$ 396,928.0	<b>\$</b>	99,232.0
\$ 54,578.00 \$ 43,662.00 \$ \$ 600,354.00 \$ 480,283.00 \$				CONTI	NGEN	:Y (10%) =	69	49,616.00	\$ 39,693.0	<b>₽</b>	9,923.0(
\$ 600,354.00 \$			CON	ISTRUCTION	ENGIN	EERING =	69	54,578.00	\$ 43,662.0	<b>\$</b>	10,916.00
					<b>TOT</b>	AL COST =	69	600,354.00	\$ 480,283.0	\$	120,071.00







# Riverview District Erosion Map



**Riverview Erosion Site** 



# Woodland District Erosion Map



**Woodland Erosion Site** 



## APPENDIX C

**Public Works Department** 

March 11, 2019

Mr. Garland Erbele, P.E., Chief Engineer North Dakota State Water Commission 900 East Boulevard Avenue, Dept. 770 Bismarck, ND, 58505-0850

RE: Minot SWIF "D" funding

Mr. Erbele:

The City of Minot has been addressing deficiencies in the existing federal flood protection system through the city of Minot over the past 3 years.

These deficiencies are required to be addressed in order for the city to remain in the USACE PL-84-99 program.

The North Dakota State Water Commission has provided funding on the last 4 projects, and the City of Minot is very appreciative of the assistance in making these repairs.

In June of 2018 we prepared and bid another series of improvements known as SWIF "D" through he City and the State Water Commission was able to provide a limited amount of funding for these improvements in the amount of \$368,778.00. The City of Minot adjusted the project scope to work within this funding amount and requested additional funding from the Water Commission in October of 2018 and was awarded an additional \$387,433.00 as funding was available.

We recently became aware that additional funding may be available to complete this project and we would like to request the final amount of \$214,279.00 to complete SWIF "D".

I have attached a breakdown of the project costs for the areas within SWIF "D" that are eligible for SWC funding, along with previous amounts allocated to this project.

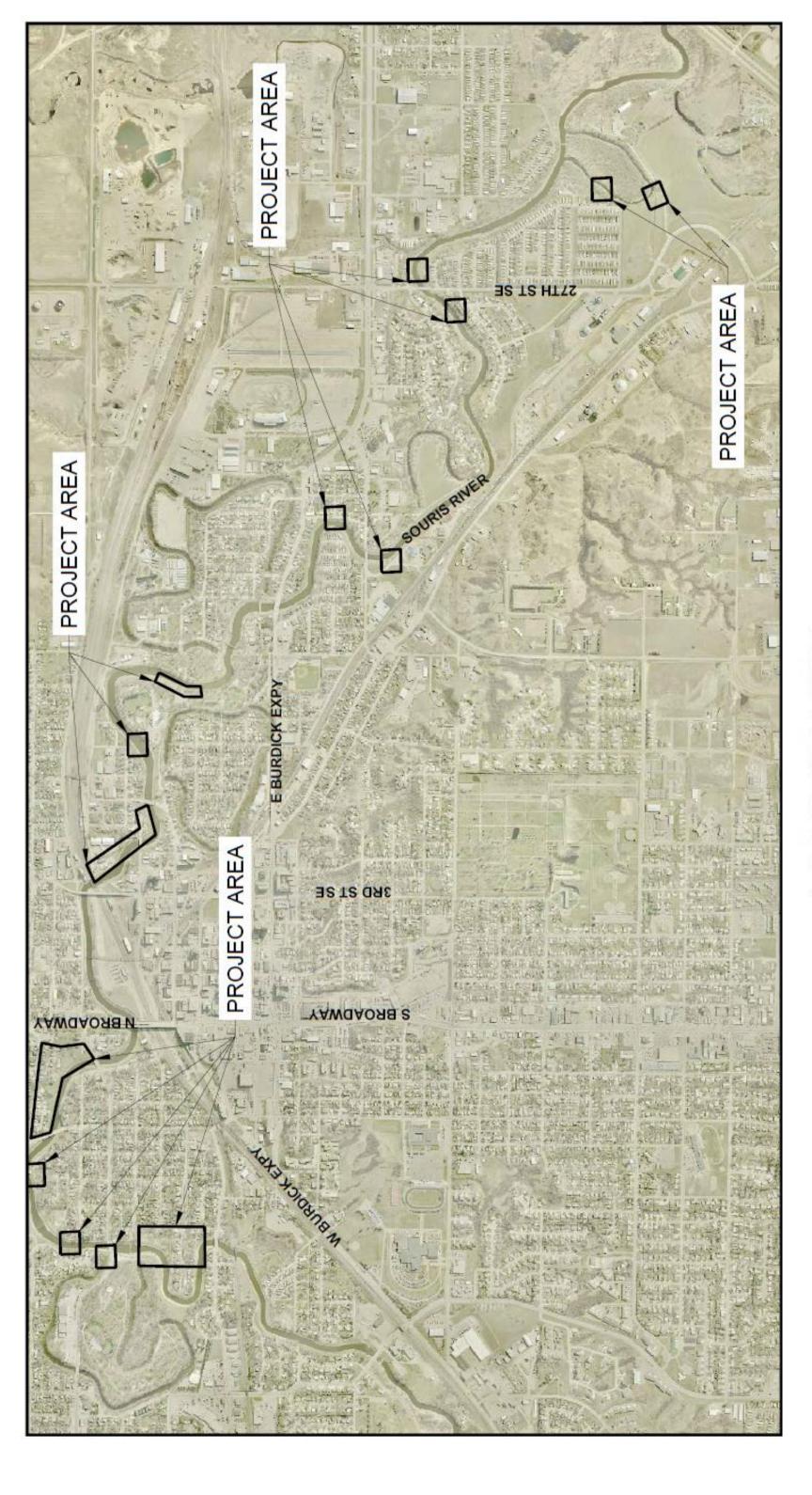
We appreciate the continued support in correcting identified deficiencies in our existing flood protection project.

Sincerely.

Dan Jonasson

Director of Public Works, City of MInot

Minot SWIF Action D - Cost Share Calculations						
Item	Total Est. Project Cost	SWC Cost Share	Local Cost Share			
Area 4 Construction - Flood Protection	\$567,409.70	60%	\$340,445.82	\$226,963.88		
Area 9 Construction - Flood Protection	\$763,726.95	\$458,236.17	\$305,490.78			
Area 22 Construction - Bank Stabilization	\$34,307.95	\$34,307.95				
Construction Engineering	\$77,500.00	\$77,500.00				
Construction Eng Addendum	\$60,000.00	\$60,000.00				
Totals	\$970,490.00	\$704,262.61				
SWC cost share 1 allocation (6-14-2018)	\$368,778.00					
SWC cost share 2 allocation(10-11-2018)	\$387,433.00					
	Total	Allocated Thus Far	\$756,211.00			
SWC Requested Cost Share 3			\$214,279.00			





Date: February 20, 2019

SWC Date Received: 2/20/19

Garland Erbele, PE State Engineer, North Dakota State Water Commission, 900 E. Boulevard Ave, Bismarck, ND 58505

**Subject:** Construction Funding Request for Bouret Dam Rehabilitation Project Sheyenne River, Benson County, ND

Dear Mr. Erbele,

The Benson County Water Resource Board (Board) is developing a long-term solution to Bouret Dam (Dam) located on the Sheyenne River, below the West End Outlet of Devils Lake. The Dam is under the Board's jurisdiction according to N.D.C.C. § 61-16.1-39 and § 61-16.1-40. The Dam was built in 1939 by the Works Progress Administration for livestock purposes. Over last eight decades, the Dam has become an integral part of regional landscape and provides tangential benefit of regional recreation. The Dam is in poor physical condition with substantial structural degradation and downstream erosion. The abutments have washed out, and face of the Dam is severely deteriorated. Under its current conditions, the Dam poses significant risk to public safety as a drowning hazard. In May 2018, the Board completed feasibility study on the Dam where preferred alternative of engineered rock ramp for the rehabilitated structure was advanced to 30% level of design. Current height of the Dam is 10 feet. Modified height of the Dam will be 8 feet. The feasibility study was completed by securing cost-share assistance from the North Dakota State Water Commission at 35% cost share percentage. In January 2019, the Board advanced 30% design of the preferred alternative of engineered rock ramp to final design and permitting. At this time, the Board has advanced the project to 90% level design including engineering plans and cost estimate corresponding to it. The Board plans to apply for permits within the next 2 months – before the next State Water Commission Meeting on April 9, 2019. The Board anticipates up to six months to secure required permits. The Board anticipates to begin construction by late-Fall 2019 to early-Spring 2020, depending upon weather conditions. In December 2018, the North Dakota State Water Commission approved final design and permitting phase of the project at 75% cost share percentage.

The advancement to the 90% level design has improved our initial estimates for the project corresponding to quantities and construction costs. The 90% cost estimates are equivalent to Class 1 per ASTM E 2516-06. The mid-range construction cost estimated for the project is \$789,000. This includes construction contingency of 10% and estimated construction engineering support (estimated at 10%).

Bouret Dam Rehabilitation is an important project for Benson County residents and there is public support within the County for the project construction. With this letter and submission of supporting data, the Board respectfully requests cost-share assistance from the North Dakota State Water Commission at 75% of the eligible costs for \$591,750 under the Commission's current cost-share policy, to complete the project construction.

The Board looks forward to attend the upcoming State Water Commission meeting on April 9, 2019 to present the project.

Enclosed are a cost-share request form, project location map, copy of 90% Design Plan Sheets and Class 1 Cost Estimate. If you have any questions, please free to contact me at (701) 771-2311.

Sincerely,

Kenneth Zaffin

**Ken Hoffert** 

Chairman

BENSON COUNTY WATER RESOURCE BOARD



This form is to be filled out by the project or program sponsor with State Water Commission staff assistance as needed. Applications for cost-share are accepted at any time. However, applications received less than 45 days before a State Water Commission meeting will be held for consideration at the next scheduled meeting.

Please answer the following questions as completely as possible. Supporting documents such as maps, detailed cost estimates, and engineering reports should be attached to this form. If additional space is required, please use extra sheets as necessary.

For information regarding cost-share program eligibility see the State Water Commission Cost-Share Policy, Procedure, and General Requirements – available upon request or at www.swc.nd.gov.

Project, Program, Or Study Name Bouret Dam Rehabilitation Project  Sponsor(s) Benson County Water Resources Board  County Benson   City   Minnewaukan   Township/Range/Section   T151N, R65W, S27    Description Of Request   New   Updated (previously submitted)  Specific Needs Addressed By The Project, Program, Or Study Construction on Bouret Dam Rehabilitation Project to address concerns associated with dam safety & aging infrastructure  If Study, What Type   Water Supply   Hydrologic   Floodplain Mgmt.   Feasibility   Other  If Project/Program   Flood Control   Multi-Purpose   Bank Stabilization   Property Acquisition   Property Acquisition   Irrigation   Water Supply   Snagging & Clearing   Property Acquisition   Irrigation   Water Retention   Rural Flood Control   Other  Are Connections Of New Rural Customers Located Within The Extra-Territorial Jurisdiction Of Municipality?   Yes   No  Jurisdictions/Stakeholders Involved   Benson County Water Resource Board   Description Of Problem Or Need And How Project Addresses That Problem Or Need  The Bouret Dam (Dam)was originally built by the Works Progress Administration (WPA) on the Sheyenne River in 1939. According to N.D.C.C. Sections 61-16.1-39 and 61-16.1-40, the Benson County Water Resource Board (Board) has the responsibility towards the safety and maintenance of the Dam. The Dam is currently facing significant downstream and structural errosion along with severe cracks at the abutments and separated wing walls. In May 2018, the Board completed feasibility study to determine alternatives for the Dam. The preferred alternative involves removing the existing failing dam an										
Benson County Water Resources Board  County Benson										
Benson   Minnewaukan   T151N, R65W, S27    Description Of Request   New   Updated (previously submitted)    Specific Needs Addressed By The Project, Program, Or Study    Construction on Bouret Dam Rehabilitation Project to address concerns associated with dam safety & aging infrastructure    If Study, What Type   Water Supply   Hydrologic   Floodplain Mgmt.   Feasibility   Other    If Project/Program   Hold Control   Multi-Purpose   Bank Stabilization   Dam Safety/EAP    Recreation   Water Supply   Snagging & Clearing   Property Acquisition    Irrigation   Water Retention   Rural Flood Control   Other    Are Connections Of New Rural Customers Located Within The Extra-Territorial Jurisdiction Of Municipality?   Yes   No    Jurisdictions/Stakeholders Involved    Benson County Water Resource Board    Description Of Problem Or Need And How Project Addresses That Problem Or Need    The Bouret Dam (Dam)was originally built by the Works Progress Administration (WPA) on the Sheyenne River in 1939.    According to N.D.C.C. Sections 61-16.1-39 and 61-16.1-40, the Benson County Water Resource Board (Board) has the responsibility towards the safety and maintenance of the Dam. The Dam is currently facing significant downstream and structural erosion along with severe cracks at the abutments and separated wing walls. In May 2018, the Board completed feasibility study to determine alternatives for the Dam. The preferred alternative involves removing the existing failing dam an	• • • • • • • • • • • • • • • • • • • •									
Specific Needs Addressed By The Project, Program, Or Study Construction on Bouret Dam Rehabilitation Project to address concerns associated with dam safety & aging infrastructure  If Study, What Type										
Construction on Bouret Dam Rehabilitation Project to address concerns associated with dam safety & aging infrastructure  If Study, What Type	Description Of Request New Updated (previously submitted)									
If Project/Program    Flood Control   Multi-Purpose   Bank Stabilization   Dam Safety/EAP     Recreation   Water Supply   Snagging & Clearing   Property Acquisition     Irrigation   Water Retention   Rural Flood Control   Other										
Flood Control   Multi-Purpose   Bank Stabilization   Dam Safety/EAP   Recreation   Water Supply   Snagging & Clearing   Property Acquisition   Irrigation   Water Retention   Rural Flood Control   Other    Are Connections Of New Rural Customers Located Within The Extra-Territorial Jurisdiction Of Municipality?   Yes   No    Jurisdictions/Stakeholders Involved   Benson County Water Resource Board    Description Of Problem Or Need And How Project Addresses That Problem Or Need    The Bouret Dam (Dam)was originally built by the Works Progress Administration (WPA) on the Sheyenne River in 1939. According to N.D.C.C. Sections 61-16.1-39 and 61-16.1-40, the Benson County Water Resource Board (Board) has the responsibility towards the safety and maintenance of the Dam. The Dam is currently facing significant downstream and structural erosion along with severe cracks at the abutments and separated wing walls. In May 2018, the Board completed feasibility study to determine alternatives for the Dam. The preferred alternative involves removing the existing failing dam an	If Study, What Type									
Recreation Water Supply Snagging & Clearing Property Acquisition    Irrigation Water Retention Rural Flood Control Other    Are Connections Of New Rural Customers Located Within The Extra-Territorial Jurisdiction Of Municipality? Yes No   Jurisdictions/Stakeholders Involved	If Project/Program		E							
Irrigation Water Retention Rural Flood Control Other  Are Connections Of New Rural Customers Located Within The Extra-Territorial Jurisdiction Of Municipality? Yes No  Jurisdictions/Stakeholders Involved Benson County Water Resource Board  Description Of Problem Or Need And How Project Addresses That Problem Or Need  The Bouret Dam (Dam)was originally built by the Works Progress Administration (WPA) on the Sheyenne River in 1939. According to N.D.C.C. Sections 61-16.1-39 and 61-16.1-40, the Benson County Water Resource Board (Board) has the responsibility towards the safety and maintenance of the Dam. The Dam is currently facing significant downstream and structural erosion along with severe cracks at the abutments and separated wing walls. In May 2018, the Board completed feasibility study to determine alternatives for the Dam. The preferred alternative involves removing the existing failing dam an	Flood Control	] Multi-Purpose	□ Ва	nk Stabiliza	tion	☑ Dam	Safety/EAP			
Are Connections Of New Rural Customers Located Within The Extra-Territorial Jurisdiction Of Municipality? Yes No  Jurisdictions/Stakeholders Involved Benson County Water Resource Board  Description Of Problem Or Need And How Project Addresses That Problem Or Need  The Bouret Dam (Dam)was originally built by the Works Progress Administration (WPA) on the Sheyenne River in 1939.  According to N.D.C.C. Sections 61-16.1-39 and 61-16.1-40, the Benson County Water Resource Board (Board) has the responsibility towards the safety and maintenance of the Dam. The Dam is currently facing significant downstream and structural erosion along with severe cracks at the abutments and separated wing walls. In May 2018, the Board completed feasibility study to determine alternatives for the Dam. The preferred alternative involves removing the existing failing dam and	Recreation	Water Supply	☐ Sn	agging & Cl	earing	☐ Prope	erty Acquisition			
Jurisdictions/Stakeholders Involved Benson County Water Resource Board  Description Of Problem Or Need And How Project Addresses That Problem Or Need  The Bouret Dam (Dam)was originally built by the Works Progress Administration (WPA) on the Sheyenne River in 1939. According to N.D.C.C. Sections 61-16.1-39 and 61-16.1-40, the Benson County Water Resource Board (Board) has the responsibility towards the safety and maintenance of the Dam. The Dam is currently facing significant downstream and structural erosion along with severe cracks at the abutments and separated wing walls. In May 2018, the Board completed feasibility study to determine alternatives for the Dam. The preferred alternative involves removing the existing failing dam an	☐ Irrigation ☐ Water Retention ☐ Rural Flood Control ☐ Other									
Description Of Problem Or Need And How Project Addresses That Problem Or Need  The Bouret Dam (Dam)was originally built by the Works Progress Administration (WPA) on the Sheyenne River in 1939. According to N.D.C.C. Sections 61-16.1-39 and 61-16.1-40, the Benson County Water Resource Board (Board) has the responsibility towards the safety and maintenance of the Dam. The Dam is currently facing significant downstream and structural erosion along with severe cracks at the abutments and separated wing walls. In May 2018, the Board completed feasibility study to determine alternatives for the Dam. The preferred alternative involves removing the existing failing dam an	Are Connections Of New Rural Customers Located Within The Extra-Territorial Jurisdiction Of Municipality?									
The Bouret Dam (Dam)was originally built by the Works Progress Administration (WPA) on the Sheyenne River in 1939. According to N.D.C.C. Sections 61-16.1-39 and 61-16.1-40, the Benson County Water Resource Board (Board) has the responsibility towards the safety and maintenance of the Dam. The Dam is currently facing significant downstream and structural erosion along with severe cracks at the abutments and separated wing walls. In May 2018, the Board completed feasibility study to determine alternatives for the Dam. The preferred alternative involves removing the existing failing dam an										
According to N.D.C.C. Sections 61-16.1-39 and 61-16.1-40, the Benson County Water Resource Board (Board) has the responsibility towards the safety and maintenance of the Dam. The Dam is currently facing significant downstream and structural erosion along with severe cracks at the abutments and separated wing walls. In May 2018, the Board completed feasibility study to determine alternatives for the Dam. The preferred alternative involves removing the existing failing dam an	Description Of Problem Or Need	d And How Proje	ct Addresses T	hat Problem	Or Need					
replacing it with engineered and constructed rock and boulder ramp. The engineered rock ramp will eliminate the existing risk posed by the hydraulic roller, improve river connectivity, enhanced recreational opportunities, and reduce the long-term maintenance requirements at the Dam. The Board has advanced the project to 90% design under cost share assistance from the State Water Commission. The project has broad and strong local support from within the community. Construction is anticipated to begin in either Fall 2019 or Spring 2020. With this request, the Board would like to request estimated construction funding on the project, based on 90% cost estimate (equivalent to Class 1 per ASTM E 2516-06)										
Has Feasibility Study Been Completed? ✓ Yes ☐ No ☐ Ongoing ☐ Not Applicable	Has Feasibility Study Been Com	npleted?	✓ Yes [	] No	Ongoing		Not Applicable			
Has Engineering Design Been Completed?	Has Engineering Design Been C	Completed?	✓ Yes [	No	Ongoing		Not Applicable			
Have Land Or Easements Been Acquired? ☐ Yes ☐ No ☑ Ongoing ☐ Not Applicable	Have Land Or Easements Been	Acquired?	Yes [	No	Ongoing		Not Applicable			

Have You Applied For Any	State Permits?	Yes [	✓ No	Not Applicable						
If Yes, Please Explain										
Have You Been Approved For Any State Permits? ☐ Yes ☑ No ☐ Not Applicable										
If Yes, Please Explain										
Have You Applied For Any Local Permits? ☐ Yes ☑ No ☐ Not Applicable										
If Yes, Please Explain										
Have You Been Approved For Any Local Permits? ☐ Yes ☑ No ☐ Not Applicable										
If Yes, Please Explain										
Briefly Explain The Level Of Review The Project Or Program Has Undergone The Board completed feasibility study at 30%-level in May 2018. Public meeting was hosted in May 20281. A final design meeting with the community will take place in May 2019.										
Do You Expect Any Obstacles To Implementation (i.e., problems with land acquisition, permits, funding, local, opposition, environmental concerns, etc.)? None anticipated. Project has strong local support.										
Funding Timeline (carefully consider when SWC cost-share will be needed)										
Source	2019-2021 7/1/19-6/30/21	Beyond 7/1/21								
Federal	ederal \$ \$									
State Water Commission	\$									
Other State										
Local	\$ 197,250.00	\$ 50,000.00	\$ 147,250.00		000.00 \$ 147,250.00		\$			
Total	\$ 789,000.00	\$ 160,000.0	00	\$ 629,000.00	\$ 0.00					
List All Other State Of North Dakota Funding Sources (Grant or Loan), For Which You Have Applied										
Please Explain Implementation Timelines, Considering All Phases And Their Current Status  Permit applications will be submitted in April 2019. SHPO Concurrence will occur by July 2019. Project will go to bid by  October 2019. Anticipated to begin construction by late Fall 2019/early Spring 2020 depending upon weather conditions.										
Have Assessment Districts Been Formed? ☐ Yes ☐ No ☐ Ongoing ☑ Not Applicable										
Submitted By Mr. Ken Hoffert, Chairman, Benson County Water Resource Board  Date 02/20/2019										
Address City State ZIP Code										
PO Box 347 Minnewaukan ND 58351										
Telephone Number Engineer Telephone Number (701-771-2311 (701) 255-5474										
Sponsor Email Address KHoffert62@gmail.com			Engineer Em MNangare@							
I Certify That, To The Best	Of My Knowledge, The Prov	vided Informati	on Is True And	d Accurate.						
I Certify That, To The Best Of My Knowledge, The Provided Information Is True And Accurate.  Signature Lemeth Date 20/19										



## PREPARED BY: BARR ENGINEERING CO.

## 90% Design Level

## ENGINEER'S OPINION OF PROBABLE COST

PROJECT: Bouret Dam Rehabilitation LOCATION: Benson County, North Dakota

PROJECT #: 34031003.01

	EST	TIMATED COSTS	5		
Item No:	Item Description	Unit	Estimated Quantity	Unit Cost	Total Cost
1	Mobilization & Demobilization	LS	1	\$ 64,000.00	\$ 64,000.00
2	Temporary Erosion Control	LS	1	\$ 10,000.00	\$ 10,000.00
3	Clearing and Grubbing	LS	1	\$ 5,000.00	\$ 5,000.00
4	Strip and Stockpile Topsoil	LS	1	\$ 4,000.00	\$ 4,000.00
5	Water Control	LS	1	\$ 135,000.00	\$ 135,000.00
6	Remove Existing Dam	LS	1	\$ 40,000.00	\$ 40,000.00
7	Sediment Removal	CY	1200	\$ 35.00	\$ 42,000.00
8	PS-27.5 Sheetpile	LF	160	\$ 200.00	\$ 32,000.00
9	Geotextile Fabric (NDDOT Type RR)	SY	1690	\$ 2.50	\$ 4,225.00
10	Granular Filter (12" USACE Type B2)	TON	750	\$ 65.00	\$ 48,750.00
11	Base Rock (30" NDDOT Grade I Riprap)	TON	1875	\$ 70.00	\$ 131,250.00
12	Boulders (3'-4' Nominal Diameter)	EA	111	\$ 600.00	\$ 66,600.00
13	Chinking Rock	TON	75	\$ 95.00	\$ 7,125.00
14	Cobbles	TON	150	\$ 80.00	\$ 12,000.00
15	Bank Excavation and Removal	CY	1960	\$ 12.00	\$ 23,520.00
16	Bank Place and Compact Salvaged Fill	CY	110	\$ 7.00	\$ 770.00
17	Bank Grading	SY	670	\$ 10.00	\$ 6,700.00
18	Place Salvaged Topsoil	CY	110	\$ 5.00	\$ 550.00
19	Place Imported Topsoil	CY	550	\$ 20.00	\$ 11,000.00
20	Mulch and Seed	LS	1	\$ 7,500.00	\$ 7,500.00
	Construction Cost Subtotal				\$652,000
	10% Construction Cost Contingency				\$65,000
	10% Construction Engineering Support				\$72,000
	TOTAL PROJECT COST (Mid Range Estimate)				\$789,000
	Low Range Estimate (-5%)				\$750,000
	High Range Estimate (+10%)				\$868,000

## Notes:

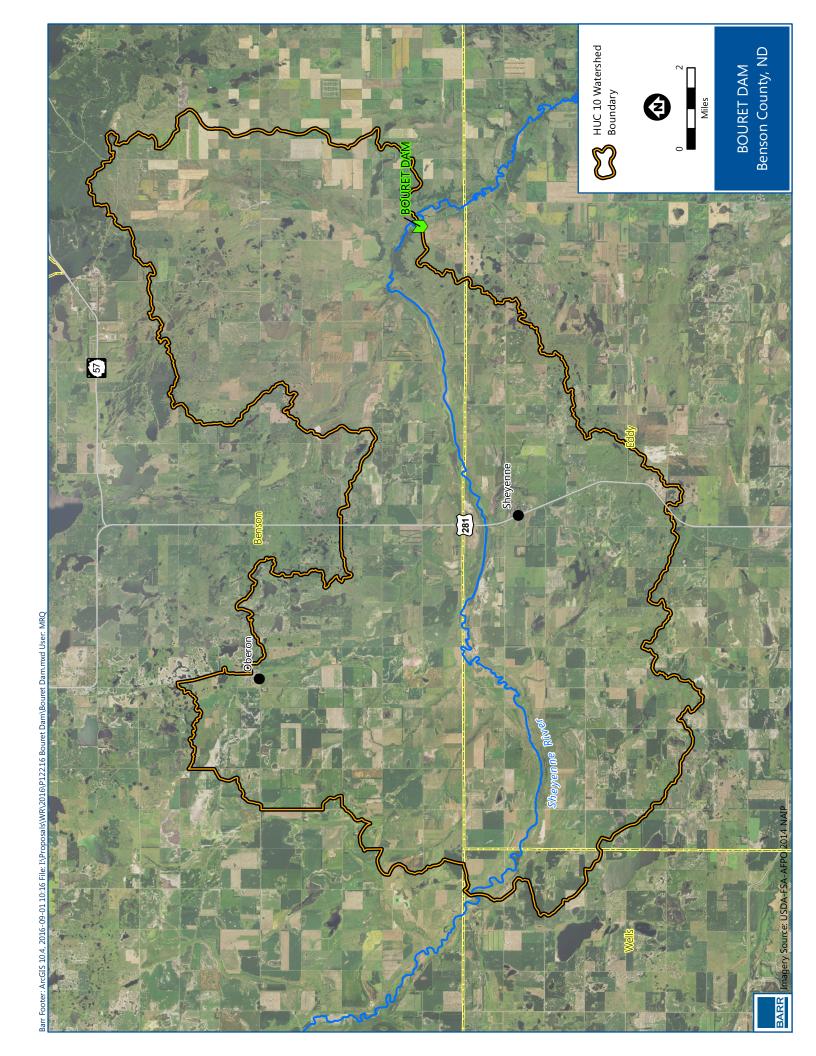
<sup>&</sup>lt;sup>1</sup> Design Work Completed to Approximately 90% Design Level.

<sup>&</sup>lt;sup>2</sup> Quantities Based on Design Work Completed.

<sup>&</sup>lt;sup>3</sup> Unit Prices Based on Information Available at This Time.

<sup>&</sup>lt;sup>4</sup> This 90% Design Level (Class 1 per ASTM E 2516-06) cost estimate is based on designs, quantities and unit prices. Costs will change with further design. Time value-of-money escalation costs are not included. Contingency is an allowance for the net sum of costs that will be in the Final Total Project Cost at the time of the completion of design, but are not included at this level of project definition. The estimated accuracy range for the Total Project Cost as the project is defined is -5% to +10%. The accuracy range is based on professional judgement considering the level of design completed, the complexity of the project and the uncertainties in the project as scoped. The contingency and the accuracy range are not intended to include costs for future scope changes that are not part of the project as currently scoped or costs for risk contingency. Operation and Maintenance costs are not included.





# **JURET DAM REHABILITATION PROJECT** BENSON COUNTY WATER RESOURCE BOARD SHEYENNE RIVER MINNEWAUKAN, NORTH DAKOTA

PROJECT LOCATION BENSON COUNTY



VICINITY MAP

NOT TO SCALE

TABLE G-01

유물

SECTION VIEW TITLE

SECTION: GRAPHICS STANDARDS

SECTION IDENTIFIER (TYP.)

SECTION VIEW CALL OUT

SECTION REFERENCES (SHEET SECTION IS LOCATED ON)

SECTION IDENTIFIER

**DETAIL VIEW TITLE** 

DETAIL REFERENCES (TYP. (SHEET DETAIL IS CALLED -OUT ON)

DETAIL: GRAPHICS STANDARDS

DETAIL IDENTIFIER (TYP.)

SECTION REFERENCES (TYP.) (SHEET SECTION IS CALLED-OUT ON)



2

## GENERAL NOTE:

NORTH BAKOTA
NORTH EAST
SOUTH EAST
SQUARE FEET
SQUARE MILES
STATION
TO BE DETERMINED

LEFT BANK AND RIGHT BANK NOMENCLATURE IN THIS DRAWING SET REFERS TO THE LEFT AND RIGHT BANKS WHEN LOOKING DOWNSTREAM.

SEDIMENT REMOVAL - PLAN, SECTION AND PROFILE

DAM DEMOLITION - PLAN AND SECTION

C-05 C-06

SITE ACCESS AND STAGING - PLAN

C-03 C-04

WATER CONTROL - PLAN

INDEX, LOCATION MAP, AND VICINITY MAP

DWG NO. G-01 G-02 G-03

**DRAWING INDEX** 

HYDRAULICS AND HYDROLOGY HYDRAULICS AND HYDROLOGY

**EXISTING CONDITIONS - PLAN** 

C-01 C-02

PROJECT LAYOUT - PLAN

ROCK RIFFLES CONSTRUCTION - PLAN AND TABLE ROCK RIFFLES - PLAN, PROFILE AND SECTION

> C-08 C-09

C-07

TEMPORARY EROSION CONTROL - DETAILS

TEMPORARY EROSION CONTROL - PLAN

SITE RESTORATION - PLAN

C-10

ROCK RIFFLES - DETAILS



NORTH DAKOTA ONE CALL: CALL BEFORE YOU DIG. 1-800-795-0555 or 811

FOR FIELD-LOCATING ALL SITE UTILITIES, PRIVATE WORK, ALL UTILITIES SHOWN ON THE PLANS ARE ED BY CONTRACTOR SHALL BE REPAIRED BY

THIS DOCUMENT WAS ORIGINALLY ISSUED AND SEALED BY XXXXX XXXXXXXXXXXX REGISTRATION NUMBER PEXXXX ON XXXXXXXXX AND THE ORIGINAL DOCUMENT IS STORED AT BARR ENGINEERING COMPANY, 234 WEST CENTLURY A/ENUE, BISMARCK, ND 88503

					ſ
AS SHOWN	10/25/2017	RRR2	MAN	JKH2	
Scale	Date	Drawn	Checked	Designed	
Project Office:	BARR ENGINEERING CO.	234 WEST CENTURY AVENUE	DISMIRANCY, IND 30303	Fax: (701) 222-6371	more part com

BARR

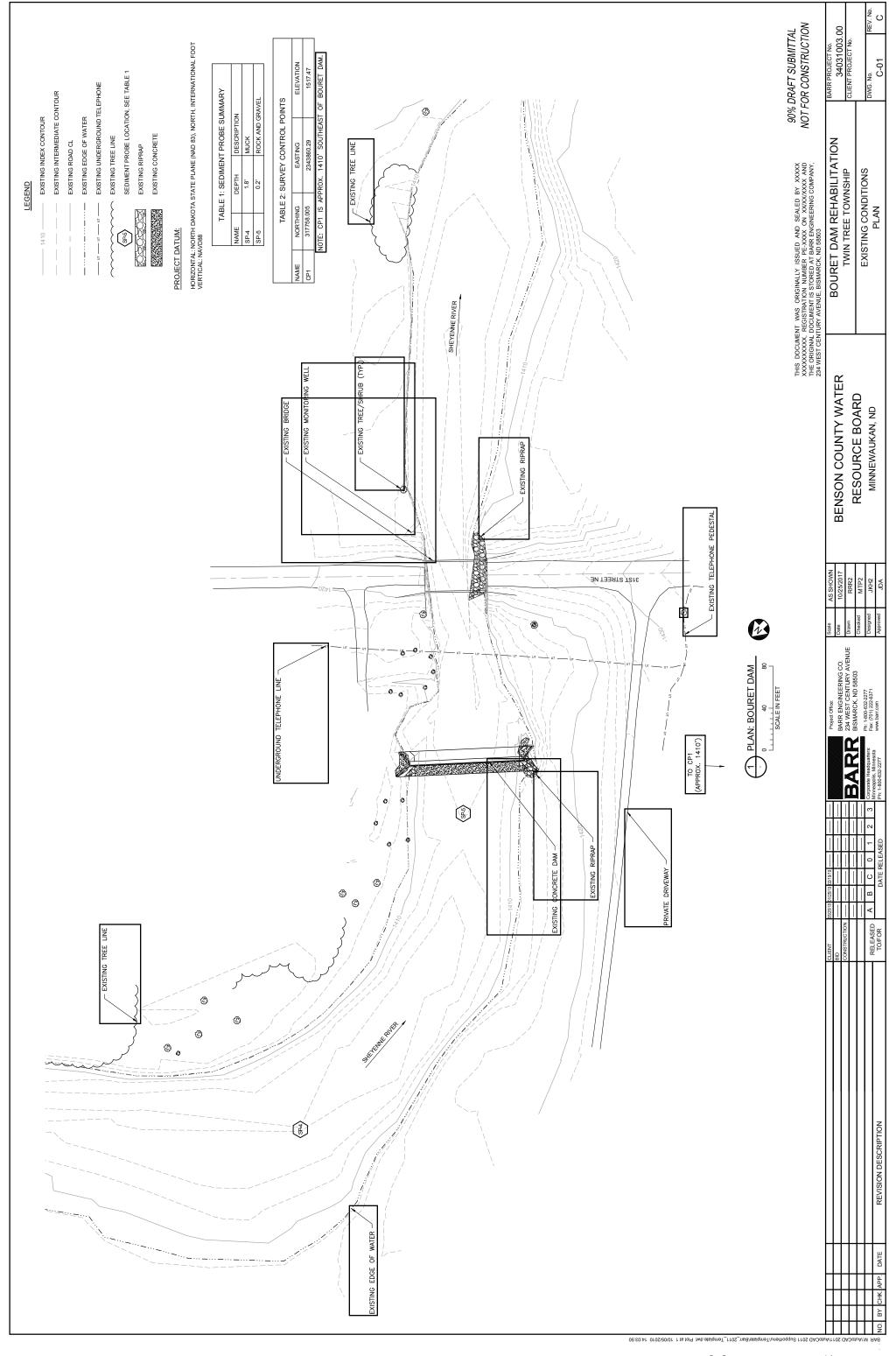
10/25/2017	RRR2	MAN	JKH2	
Date	Drawn	Checked	Designed	
.00	AVENUE	_		

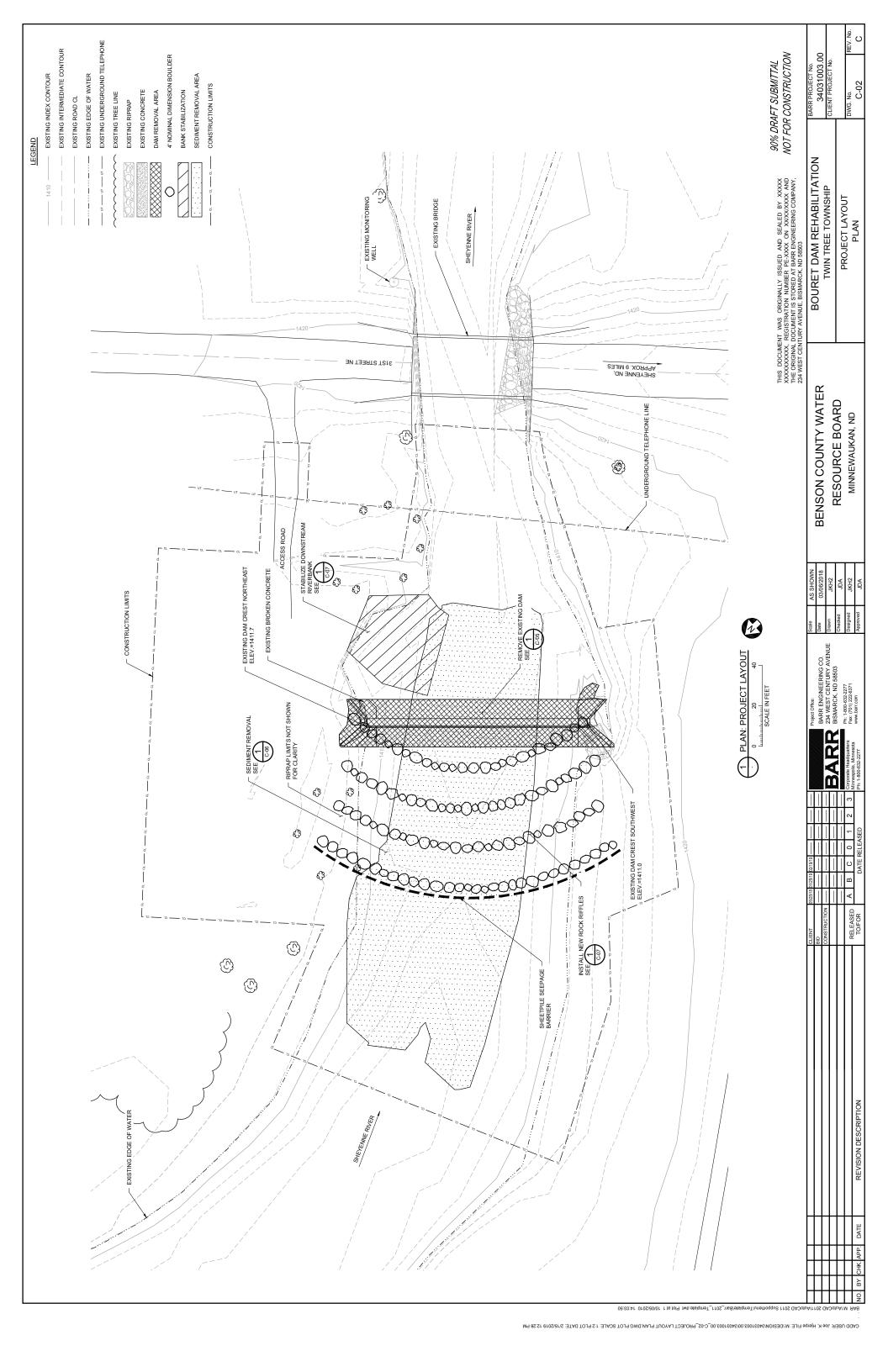
**BENSON COUNTY WATER** RESOURCE BOARD MINNEWAUKAN, ND

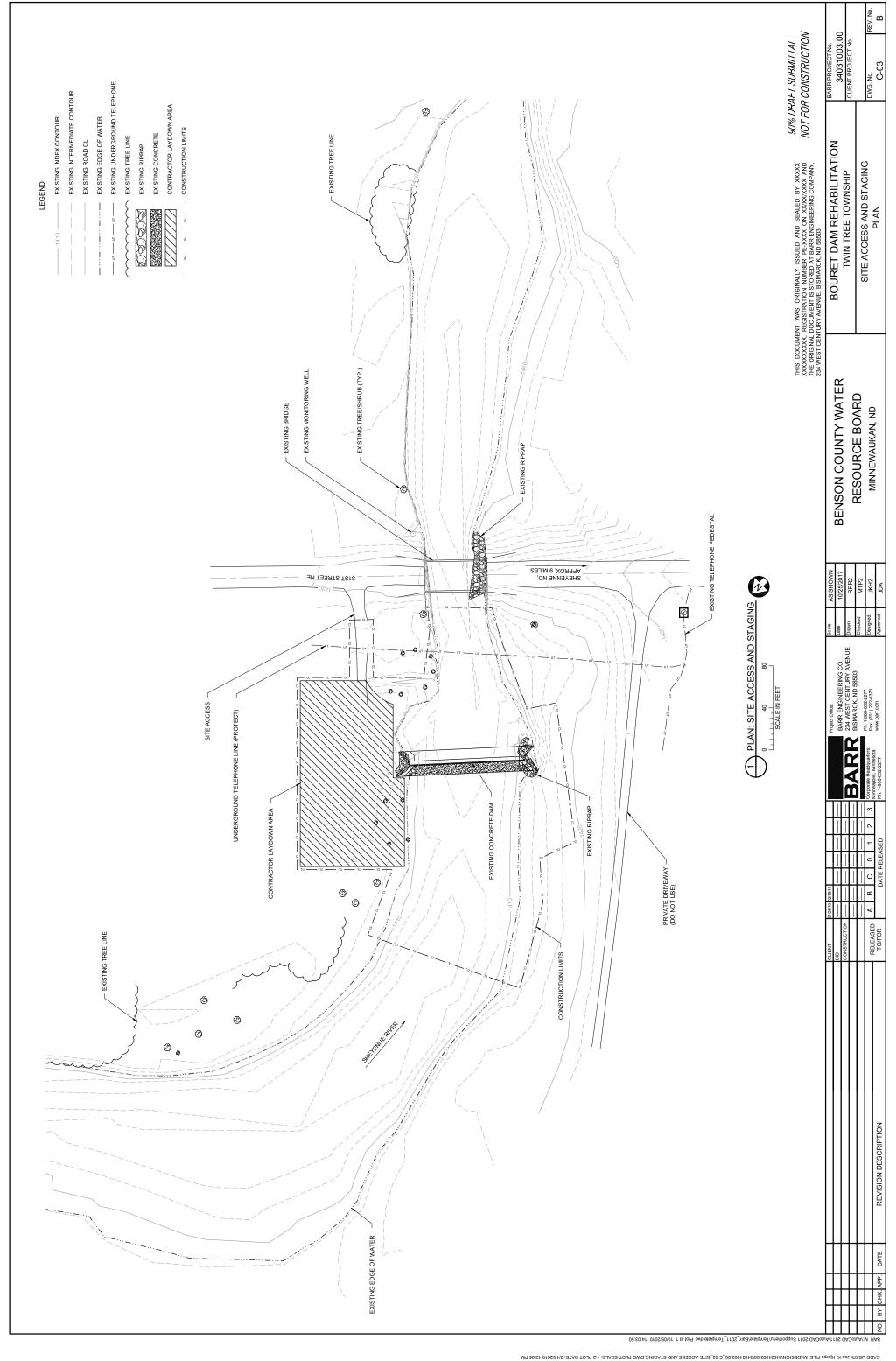
34031003.00 INDEX, LOCATION MAP AND VICINITY MAP **BOURET DAM REHABILITION** TWIN TREE TOWNSHIP


90% DRAFT SUBMITTAL NOT FOR CONSTRUCTION

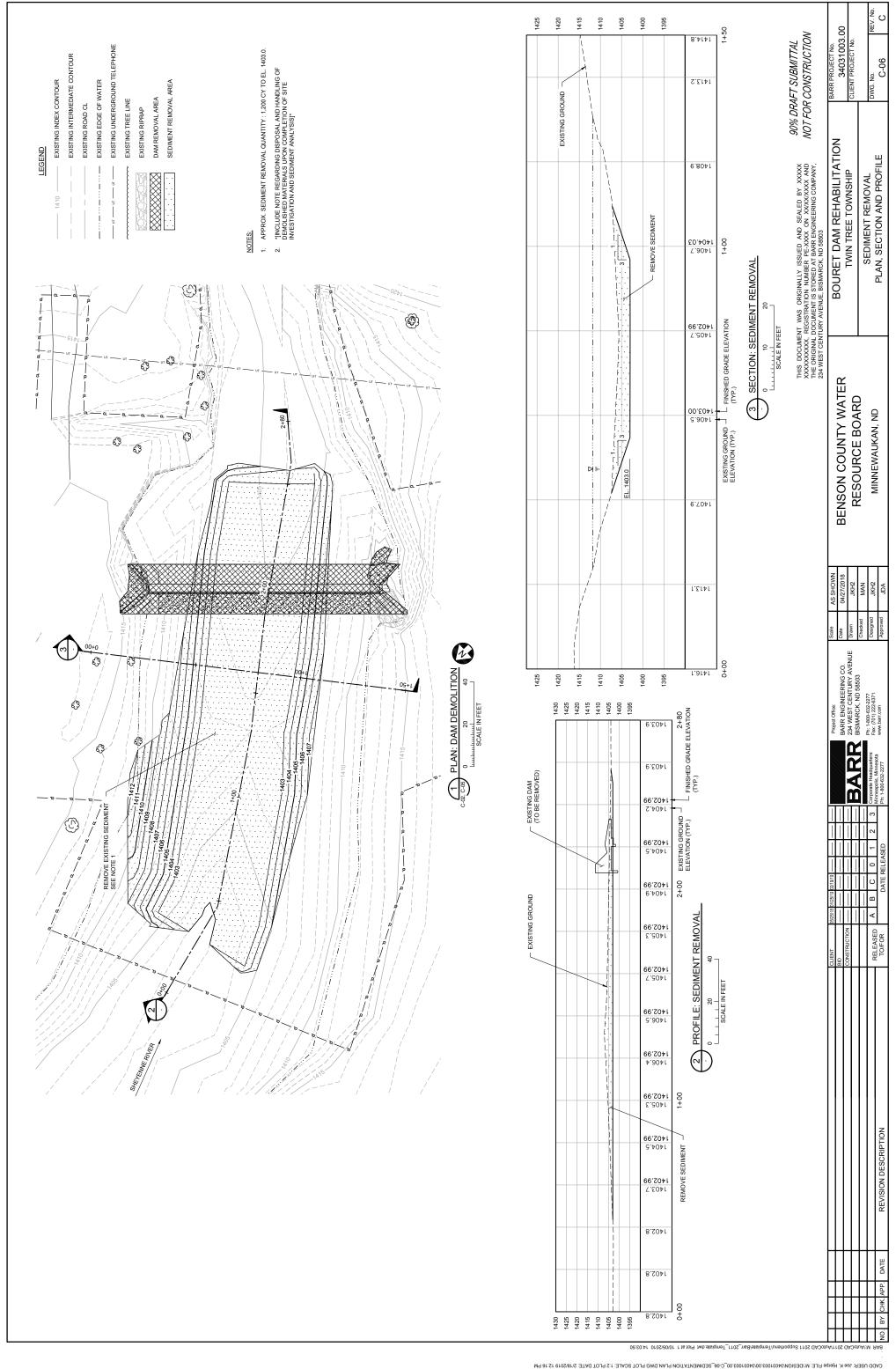
2PDD 0/2EH2: 106 K. Hjerpe FILE: M:/DESIGN/34031003.00/34031003.00\_G-0₁ TITLE SHEET.DWG PLOT SCALE: 1:2 PLOT DATE: 2/18/2019 12:04 PM

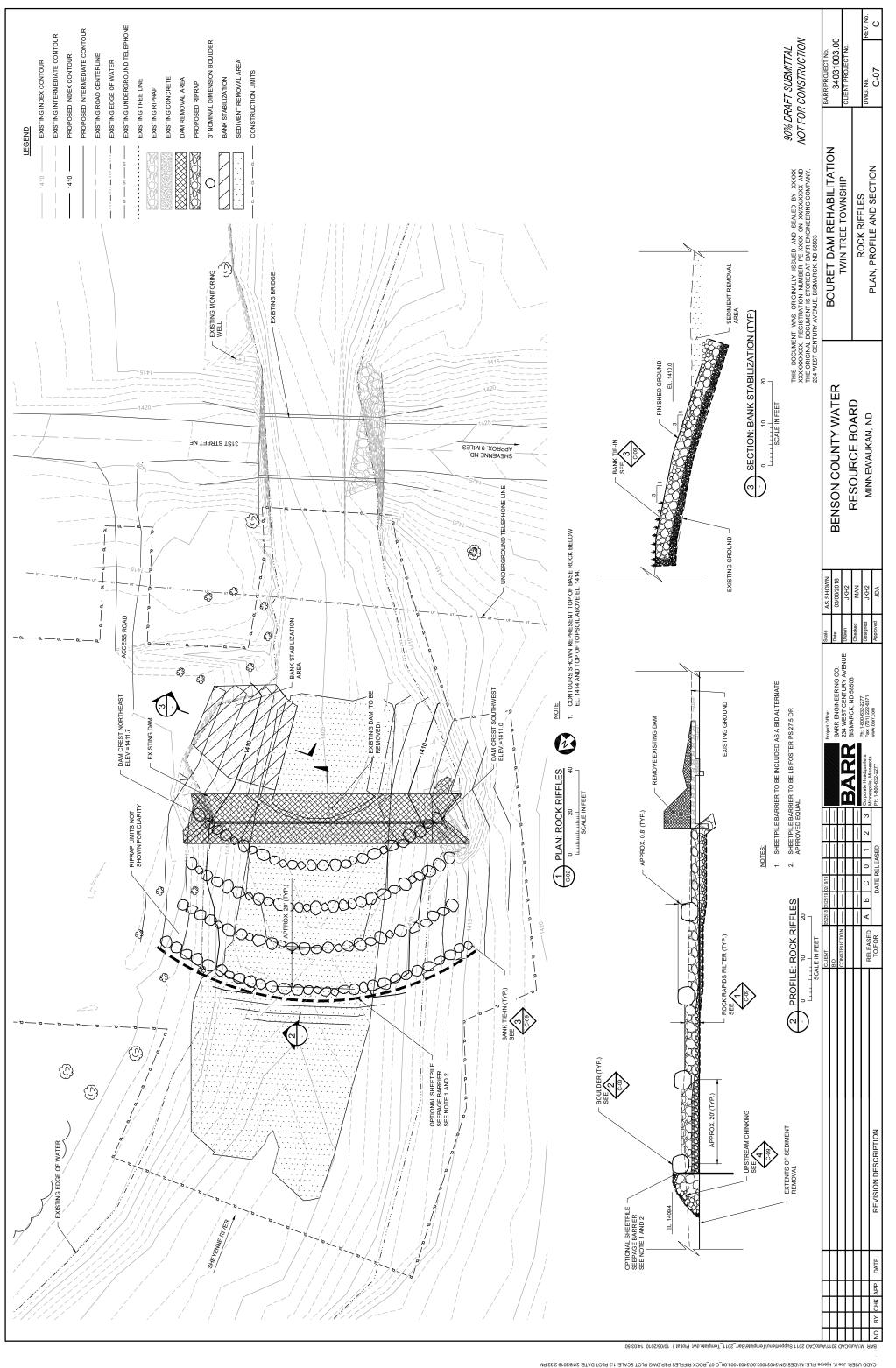


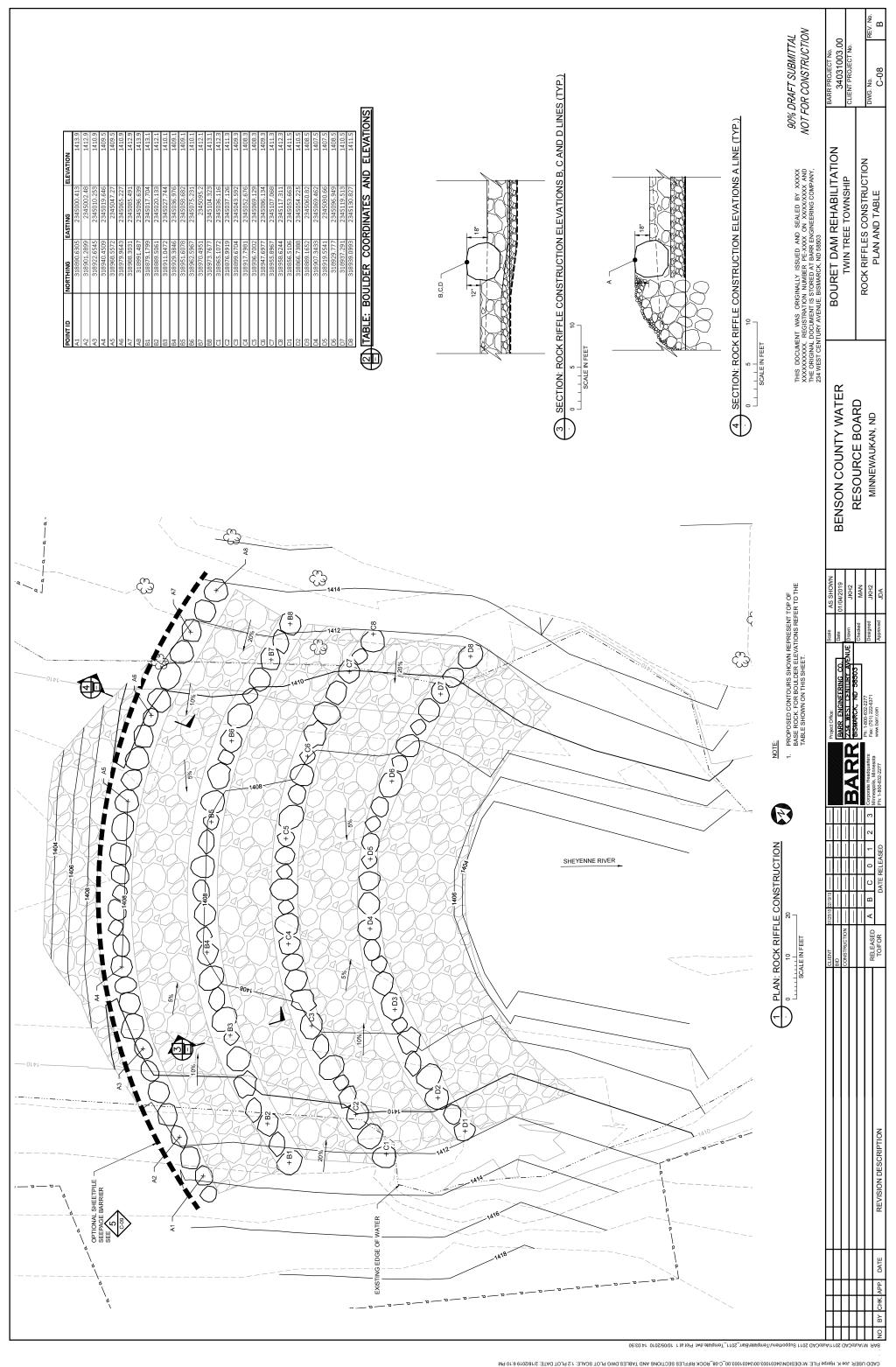


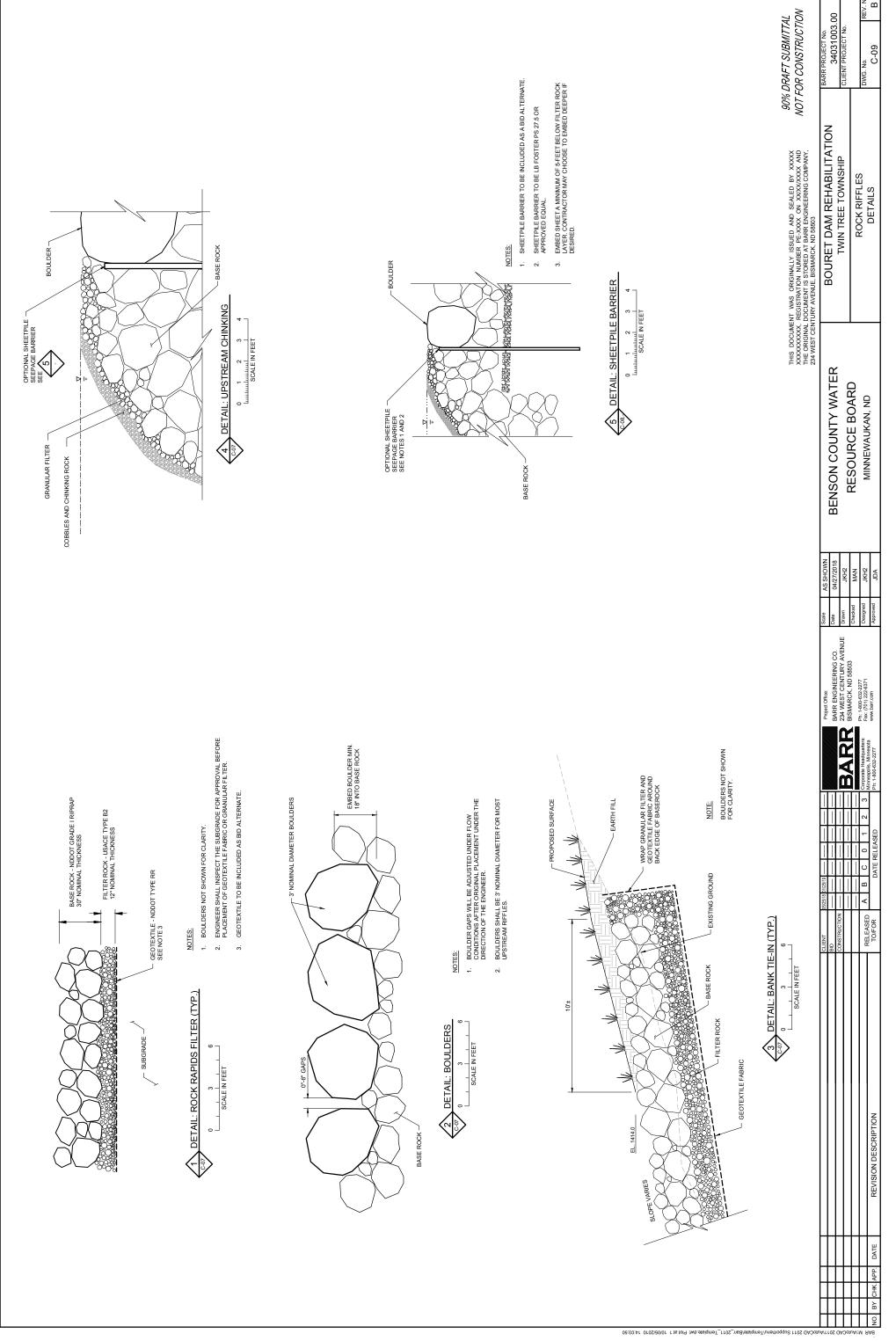


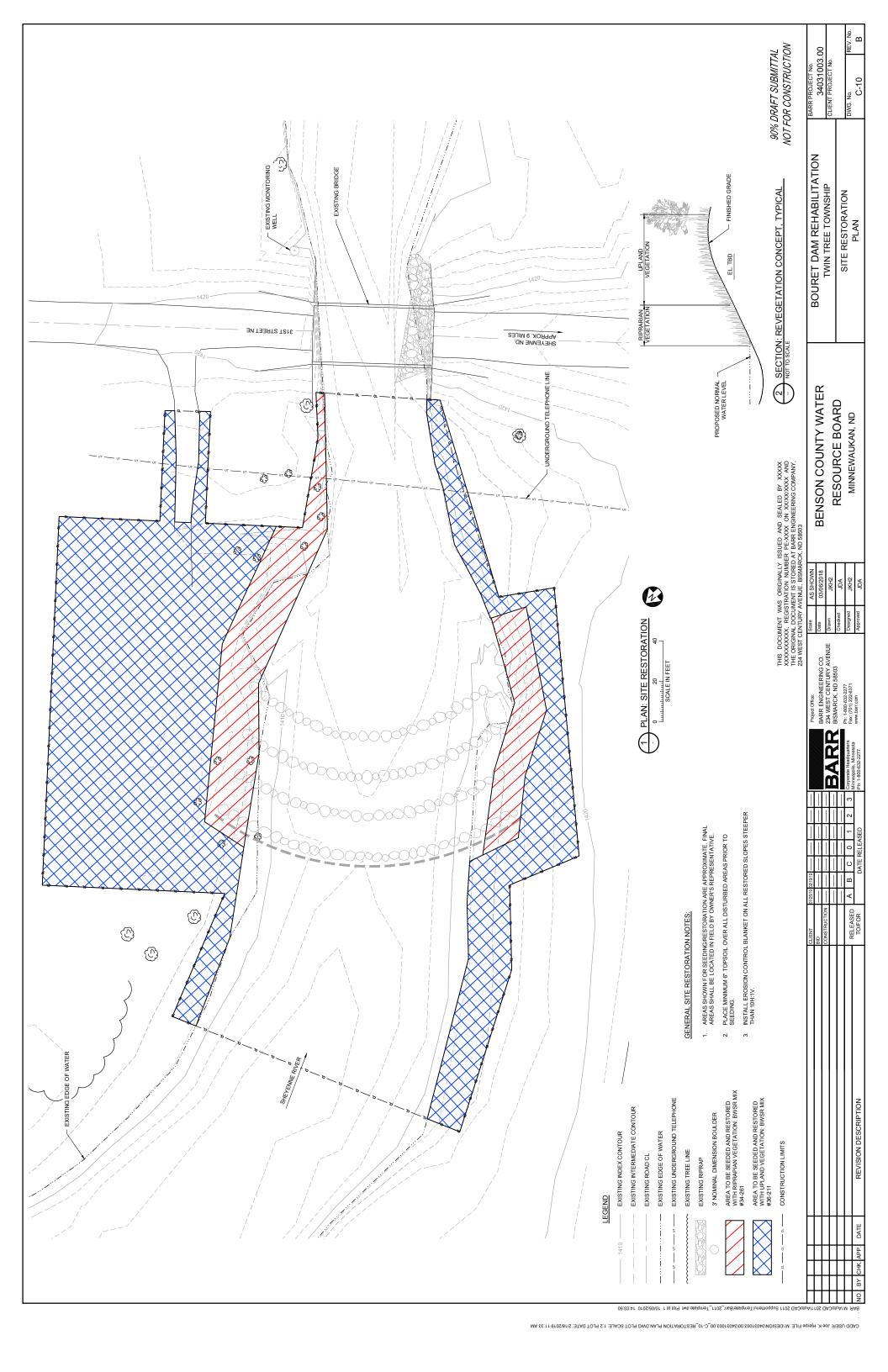


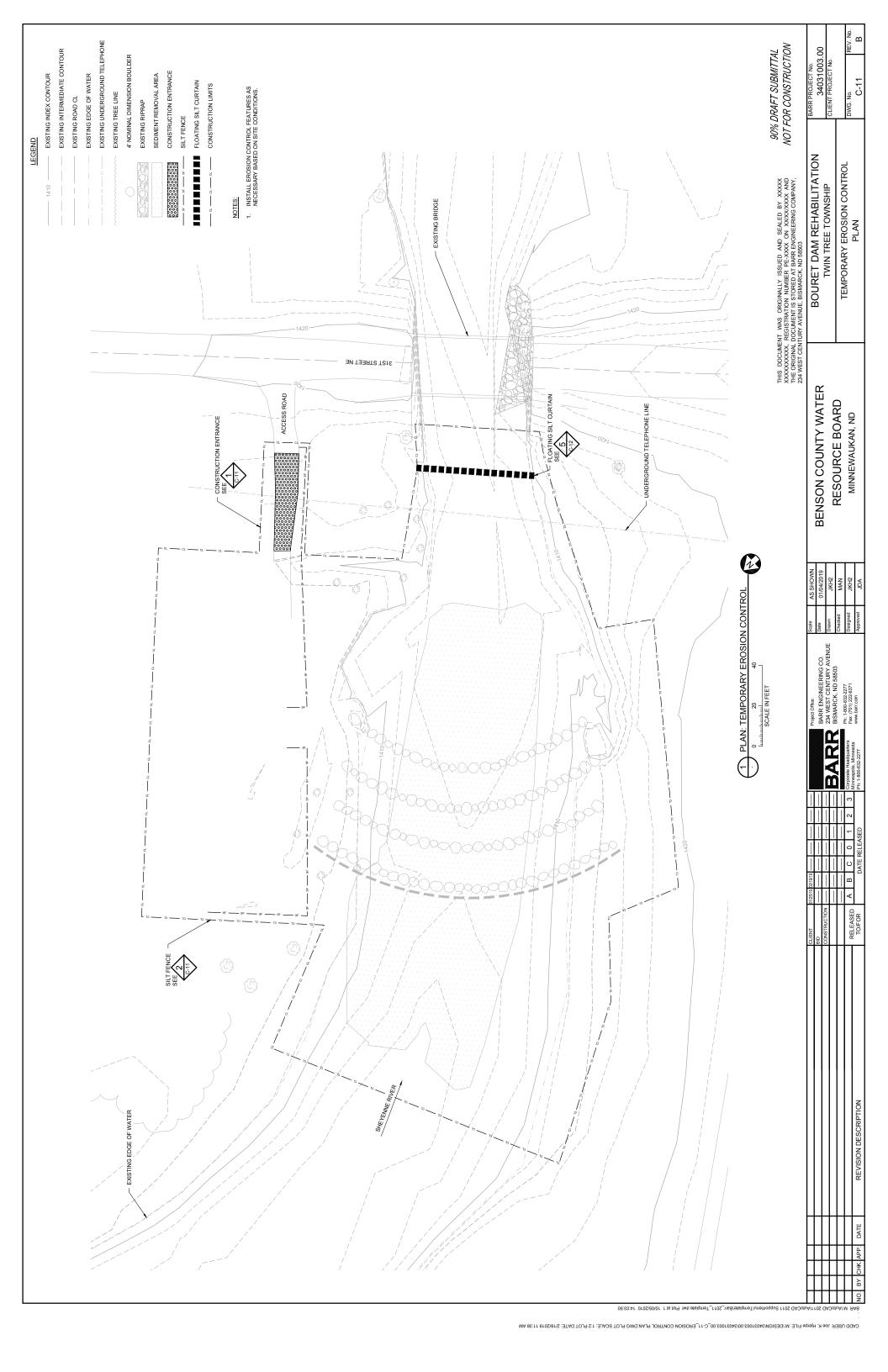














SWC Date Received: 2/22/19

Garland Erbele, PE State Engineer, North Dakota State Water Commission, 900 E. Boulevard Ave, Bismarck, ND 58505

Date: February 22, 2019

**Subject:** Construction Funding Request for Karey Dam Rehabilitation Project Cannonball River, Hettinger County, ND

Dear Mr. Erbele,

Located on the Cannonball River, Karey Dam (Dam) is a low-head dam under the jurisdiction of Hettinger County Water Resource Board (Board) according to NDCC § 61-16.1-39 and § 61-16.1-40. The Dam was built in 1930 by the Civilian Conservation Corps (CCC) for irrigation purposes with recreation as a tangential benefit. For close to last 90 years, the Dam has become an integral part of the regional landscape. The North Dakota State Water Commission (SWC) Office of the State Engineer (OSE) issued a Conditional Water Use Permit # 5630 to the City of New England (City) for irrigation of the New England Golf Course. Prescriptive water rights permit 5534P was issued to the City for a priority date of July 1, 1936 for beneficial use of recreation and fishing.

Under its current condition, the Dam poses significant risk to public safety as a drowning hazard. The Dam creates a dangerous hydraulic roller, which poses imminent risk to anglers, boaters and other users for potential loss of life. There are large cracks in the concrete structure and the abutments, erosion around the abutments, spalling of the gunite surfacing, and detachment of the wind wall. The right abutment was washed out during spring 2018 due to runoff from a high flow event. The only update was; the Dam received gunite surfacing in the mid 1980's. The North Dakota State Water Commission (SWC) Office of the State Engineer (OSE) conducts annual Dam inspections and the state of the Dam has been described to be in "poor" condition. There have been two reported fatalities on the Cannonball River during the early 1980s.

In May 2018, the Board completed feasibility study on the Dam where preferred alternative of engineered rock ramp for the rehabilitated structure was advanced to 30% level of design. Existing height of the Dam is 15 feet, and it will remain the same under the rehabilitation project to preserve existing upstream storage pool. The feasibility study was completed by securing cost-share assistance from the North Dakota State Water Commission at 35% cost share percentage. In December 2018, the North Dakota State Water Commission approved final design and permitting phase of the project at 75% cost share percentage. In January 2019, the Board advanced 30% design of the preferred alternative of engineered rock ramp to final design and permitting. At this time, the Board has advanced the project to 90% level design including engineering plans and cost estimate corresponding to it. The Board plans to apply for permits within the next 2 months – before the next State Water Commission Meeting

on April 9, 2019. The Board anticipates up to six months to secure required permits. The Board anticipates to begin construction by late-Fall 2019 to early-Spring 2020, depending upon weather conditions.

The advancement to the 90% level design has improved our initial estimates for the project corresponding to quantities and construction costs. The 90% cost estimates are equivalent to Class 1 per ASTM E 2516-06. The mid-range construction cost estimated for the project is \$1,295,100. This includes construction contingency of 10% and estimated construction engineering support (estimated at 10%).

The project has strong public support within the community. Area residents as well as the City of New England, which owns adjacent land, fully supports the project. With this letter and submission of supporting data, the Board respectfully requests cost-share assistance from the North Dakota State Water Commission at 75% of the eligible costs for \$971,321 under the Commission's current cost-share policy, to complete the project construction.

The Board looks forward to attend the upcoming State Water Commission meeting on April 9, 2019 to present the project.

Enclosed are a cost-share request form, project location map, copy of 90% Design Plan Sheets and Class 1 Cost Estimate. If you have any questions, please free to contact me at (701) 290-1075.

Sincerely,

Don Urlacher

Chairman

HETTINGER COUNTY WATER RESOURCE BOARD

Lon While



This form is to be filled out by the project or program sponsor with State Water Commission staff assistance as needed. Applications for cost-share are accepted at any time. However, applications received less than 45 days before a State Water Commission meeting will be held for consideration at the next scheduled meeting.

Please answer the following questions as completely as possible. Supporting documents such as maps, detailed cost estimates, and engineering reports should be attached to this form. If additional space is required, please use extra sheets as necessary.

For information regarding cost-share program eligibility see the State Water Commission Cost-Share Policy, Procedure, and General Requirements – available upon request or at www.swc.nd.gov.

Project, Program, Or Study Name Karey Dam Rehabilitation Project									
Sponsor(s) Hettinger County Water Resource Board									
County Hettinger		City New Englan	d			Township/Range/Sec T136N, R97W, S32			
Description Of Request	☐ New ☑ Up	odated (previou	ısly submitte	ed)					
Specific Needs Addressed By The Project, Program, Or Study Construction on Karey Dam Rehabilitation Project to address concerns associated with dam safety & aging infrastructure									
If Study, What Type									
If Project/Program									
☐ Flood Control	Multi-Purpose	Ва	ank Stabiliza	ation	<b>✓</b> Dam	Safety/EAP			
Recreation Water Supply Snagging & Clearing Property Acquisition									
☐ Irrigation ☐ Water Retention ☐ Rural Flood Control ☐ Other									
Are Connections Of New Rural Customers Located Within The Extra-Territorial Jurisdiction Of Municipality?									
Jurisdictions/Stakeholder Hettinger County Water									
Description Of Problem C	or Need And How Proje	ect Addresses	That Probler	n Or Need					
Karey Dam (Dam) was originally built by the Civilian Conservation Corps (CCC) in 1930 for the primary purpose of irrigation. According to N.D.C.C. Sections 61-16.1-39 and 61-16.1-40, the Hettinger County Water Resource Board (Board) has the responsibility towards safety and maintenance of the Dam. The Dam is currently facing significant downstream and structural erosion along with severe cracks at the abutments and separated wing walls. Right abutment was washed out during Spring 2018 runoff events. In May 2018, the Board completed feasibility study (30% design) to determine alternatives for the Dam. Preferred alternative involves removal of existing failing Dam, and replacing it with engineered and constructed rock ramp. The engineered rock ramp will eliminate the risk associated with existing hydraulic roller, improve river connectivity, enhanced recreational opportunities, and reduce O&M expenditure. The Board has advanced the project to 90% design level with cost share assistance from the State Water Commission. The project has broad and strong local support from area residents and other stakeholders (City of New England). Construction is anticipated to begin in either Fall 2019 or Spring 2020. With this request, the Board would like to request estimated construction funding for the project based on 90% design level (equivalent to Class 1 per ASTM F 2616-06)									
Has Feasibility Study Bee	en Completed?	✓ Yes	☐ No	Ongoing		Not Applicable			
Has Engineering Design I	Been Completed?	<b>✓</b> Yes	☐ No	Ongoing		Not Applicable			
Have Land Or Easements	Been Acquired?	Yes	□ No	☑ Ongoing		Not Applicable			

Have You Applied For Any	State Permits?	Yes	☐ No	Not Applicable					
If Yes, Please Explain									
Have You Been Approved For Any State Permits? ☐ Yes ☐ No ☐ Not Applicable									
If Yes, Please Explain									
Have You Applied For Any Local Permits? ☐ Yes ☑ No ☐ Not Applicable									
If Yes, Please Explain									
Have You Been Approved For Any Local Permits? ☐ Yes ☑ No ☐ Not Applicable									
If Yes, Please Explain									
The Board completed 30 meeting with the commur	nity will take place in May	18, at which 2019.	time two publ	lic meetings were hosted a					
Do You Expect Any Obstacles To Implementation (i.e., problems with land acquisition, permits, funding, local, opposition, environmental concerns, etc.)? None anticipated. Project has strong local support.									
Funding Timeline (carefully consider when SWC cost-share will be needed)									
Source	Source Total Cost 2017-2019 27/1/17-6/30/19 7/1				Beyond 7/1/21				
Federal	\$	\$		\$	\$				
State Water Commission	tate Water Commission \$ 971,325.00 \$ 150,000.00 \$ 821,325.00								
Other State	\$	\$		\$	\$				
Local	\$ 323,775.00	\$ 80,000.0	0	\$ 243,775.00	\$				
Total	\$ 1,295,100.00	\$ 230,000.	00	\$ 1,065,100.00	\$ 0.00				
List All Other State Of North Dakota Funding Sources (Grant or Loan), For Which You Have Applied									
Please Explain Implementation Timelines, Considering All Phases And Their Current Status  Permit applications will be submitted in April 2019. SHPO Concurrence will occur by July 2019. Project will go to bid by  October 2019. Anticipated to begin construction by late Fall 2019/early Spring 2020 depending upon weather conditions.									
Have Assessment Districts Been Formed? ☐ Yes ☐ No ☐ Ongoing ☑ Not Applicable									
Submitted By Mr. Donald Urlacher, Chairman, Hettinger County Water Resource Board  Date 02/22/2019									
Address         City         State         ZIP Code           PO Box 157         Mott         ND         58646									
Telephone Number (701) 290-1075 Engineer Telephone Number (701) 255-5474									
Sponsor Email Address goober58646@yahoo.cor	m (Wendy Frieze, Secreta	arv)	Engineer En						
I Certify That, To The Best									
Signature Guels	2 Cula l				Date 02/22/2019				



## PREPARED BY: BARR ENGINEERING CO.

## 90% Design Level

ENGINEER'S OPINION OF PROBABLE COST

PROJECT: Karey Dam Rehabilitation
LOCATION: Hettinger County, North Dakota

PROJECT #: 34211001.00

	ESTIMA	ATED COSTS				
Item No:	Item Description	Unit	Estimated Quantity		Unit Cost	Total Cost
1	Mobilization & Demobilization	LS	1	\$	118,000.00	\$ 118,000.00
2	Temporary Erosion Control	LS	1	\$	20,000.00	\$ 20,000.00
3	Clearing and Grubbing	LS	1	\$	12,000.00	\$ 12,000.00
4	Strip and Stockpile Topsoil	LS	1	\$	6,000.00	\$ 6,000.00
5	Water Control	LS	1	7	100,000.00	\$ 100,000.00
6	Barbed Wire Fence Removal	LF	101	\$	6.00	\$ 606.00
7	New Barbed Wire Fence	LF	50	\$	10.00	\$ 500.00
8	Remove Existing Dam	LS	1	\$	80,000.00	\$ 80,000.00
9	Sediment Removal	CY	3890	\$	25.00	\$ 97,250.00
10	PS-27.5 Sheetpile	SF	2980	\$	27.50	\$ 81,950.00
11	Geotextile Fabric (NDDOT Type RR)	SY	1925	\$	2.50	\$ 4,812.50
12	Granular Filter - Channel (12" USACE Type B2)	TON	1027	\$	50.00	\$ 51,350.00
13	Granular Filter - Banks (9" USACE Type B2)	TON	650		45.00	\$ 29,250.00
14	Base Rock - Channel (30" NDDOT Grade I Riprap)	TON	2566	\$	80.00	\$ 205,280.00
15	River Bank Riprap (24" NDDOT Grade I Riprap)	TON	1826	\$	75.00	\$ 136,950.00
16	Boulders (3'-4' Nominal Diameter)	EA	243		370.00	\$ 89,910.00
17	Chinking Rock	TON	30	\$	90.00	\$ 2,700.00
18	Cobbles	TON	60	\$	80.00	\$ 4,800.00
19	Bank Excavation	CY	1593		6.00	\$ 9,558.00
20	Bank Grading	SY	500	\$	10.00	\$ 5,000.00
21	Place Salvaged Topsoil	CY	643	_	8.50	\$ 5,465.50
22	Mulch and Seed	LS	1	\$	9,000.00	\$ 9,000.00
	Construction Cost Subtotal					\$1,070,400
	10% Construction Cost Contingency					\$107,000
	10% Construction Engineering Support					\$117,700
	TOTAL PROJECT COST (Mid Range Estimate)					\$1,295,100
	Low Range Estimate (-5%)					\$1,230,300
	High Range Estimate (+10%)					\$1,424,600

## Notes:

<sup>&</sup>lt;sup>1</sup> Design Work Completed to Approximately 90% Design Level.

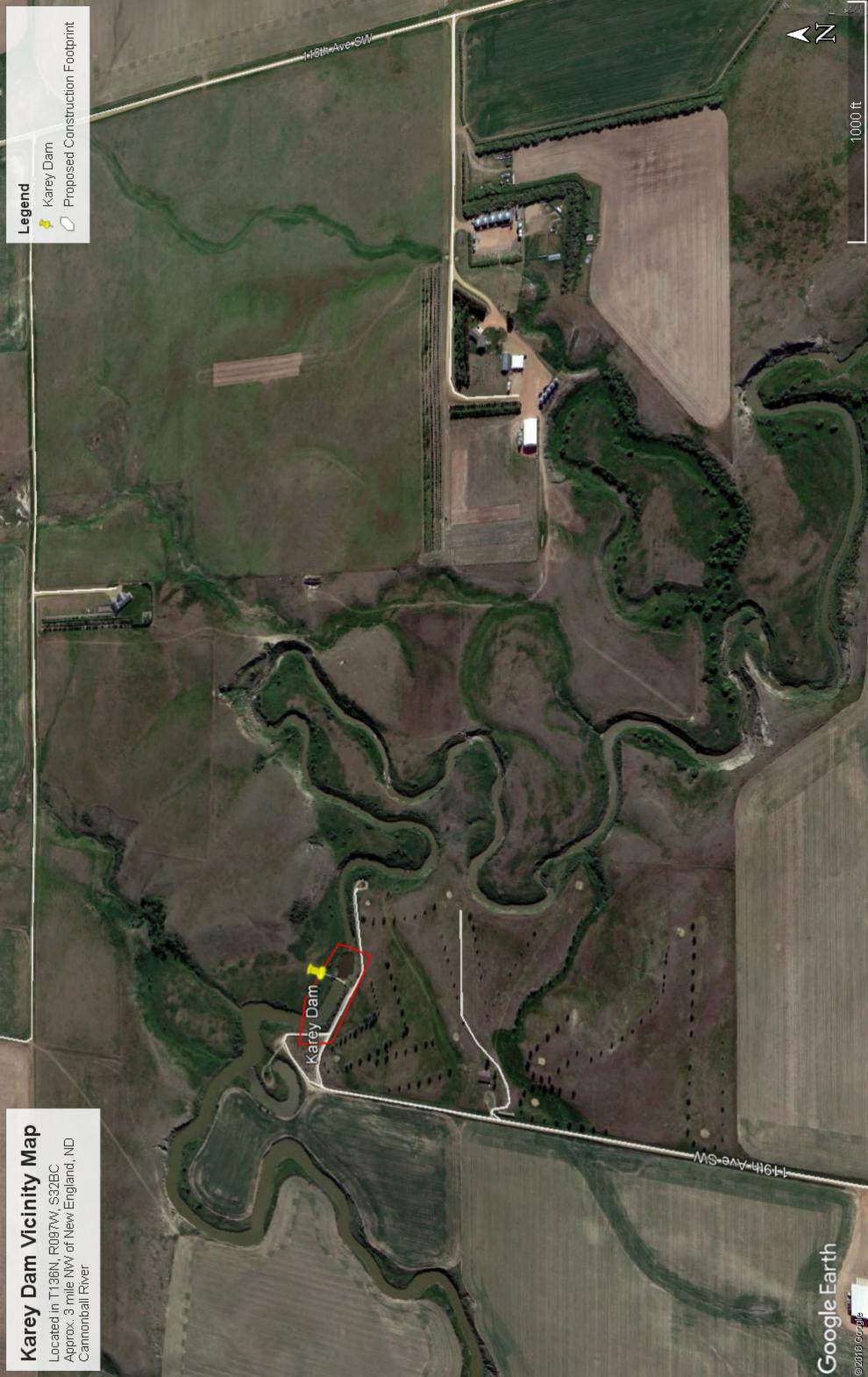
<sup>&</sup>lt;sup>2</sup> Quantities Based on Design Work Completed.

<sup>&</sup>lt;sup>3</sup> Unit Prices Based on Information Available at This Time.

<sup>&</sup>lt;sup>4</sup> This 90% Design Level (Class 1 per ASTM E 2516-11) cost estimate is based on designs, quantities and unit prices. Costs will change with further design. Time value-of-money escalation costs are not included. Contingency is an allowance for the net sum of costs that will be in the Final Total Project Cost at the time of the completion of design, but are not included at this level of project definition. The estimated accuracy range for the Total Project Cost as the project is defined is -5% to +10%. The accuracy range is based on professional judgement considering the level of design completed, the complexity of the project and the uncertainties in the project as scoped. The contingency and the accuracy range are not intended to include costs for future scope changes that are not part of the project as currently scoped or costs for risk contingency. Operation and Maintenance costs are not included.







## AREY DAM REHABILITATION PROJECT HETTINGER COUNTY WATER RESOURCE DISTRICT NEW ENGLAND, NORTH DAKOTA CANNONBALL RIVER



**LOCATION MAP** 

PROJECT LOCATION HETTINGER COUNTY

NOT TO SCALE

TABLE C-01

ABBREVIATIONS

SECTION VIEW TITLE

SECTION: GRAPHICS STANDARDS

SECTION IDENTIFIER (TYP.)

DETAIL VIEW CALL OUT

DETAIL REFERENCES . (SHEET DETAIL IS LOCATED ON)

DETAIL IDENTIFIER

SECTION VIEW CALL OUT

SECTION REFERENCES (SHEET SECTION IS LOCATED ON)

LIMITS OF SECTION CUT

SECTION IDENTIFIER

NORTH DAKOTA SOUTH WEST

NAD NAD SW

1. LEFT BANK AND RIGHT BANK NOMENCLATURE IN THIS DRAWING SET REFERS TO THE LEFT AND RIGHT RIVER BANKS WHEN LOOKING DOWNSTREAM

NORTH DAKOTA ONE CALL: CALL BEFORE YOU DIG. 1-800-795-0555 or 811

E FOR FIELD-LOCATING ALL SITE UTILITIES, PRIVATE E WORK. ALL UTILITIES SHOWN ON THE PLANS ARE SED BY CONTRACTOR SHALL BE REPAIRED BY

BARR ENGINEERING CO. 234 WEST CENTURY AVENUE BISMARCK, ND 58503

BARR

THIS DOCUMENT WAS ORIGINALLY ISSUED AND SEALED BY XXXXX XXXXXXXXXXX REGISTRATION NUMBER PEXXXX ON XXXXXXXXX AND THE ORIGINAL DOCUMENT IS STORED AT BARR ENGINEERING COMPANY, 234 WEST CENTURY AVENUE, BISMARCK, ND 85603

HETTINGER COUNTY WATER RESOURCE DISTRICT

MOTT, NORTH DAKOTA

5		
DWG. No. REV. P		
	TITIESHEET	
CLIENT PROJECT No.	HELLINGER COUNTY, ND	
34211001.00	NAMET DAIN REPADILITATION	
BARR PROJECT No.	NOITATI IITATION	
NOT FOR CONSTRUCTION	NOT FC	
90% DRAFT SUBMITTAL	7 %06	
	TEMPORARY EROSION CONTROL DETAILS	
	TEMPORARY EROSION CONTROL PLAN	-
	SITE RESTORATION PLAN	-

SEDIMENT REMOVAL PLAN, PROFILE, AND TYPICAL SECTION
ROCK RIFFLE AND RIVER BANK STABILIZATION PLAN AND PROFILE
ROCK RIFFLE ELEVATION PLAN AND TABLES
ROCK RIFFLE DETAILS AND TYPICAL SECTION

DEMOLITION PLAN, ELEVATION AND SECTION

HYDROLOGY AND HYDRAULICS WATER CONTROL PLAN

EXISTING CONDITIONS PLAN
PROJECT LAYOUT PLAN
SITE ACCESS AND STAGING PLAN

C-03.. C-04.. C-05.. C-06. C-08. C-07.

**DETAIL VIEW TITLE** 

DETAIL REFERENCES (TYP.) (SHEET DETAIL IS CALLED -OUT ON)

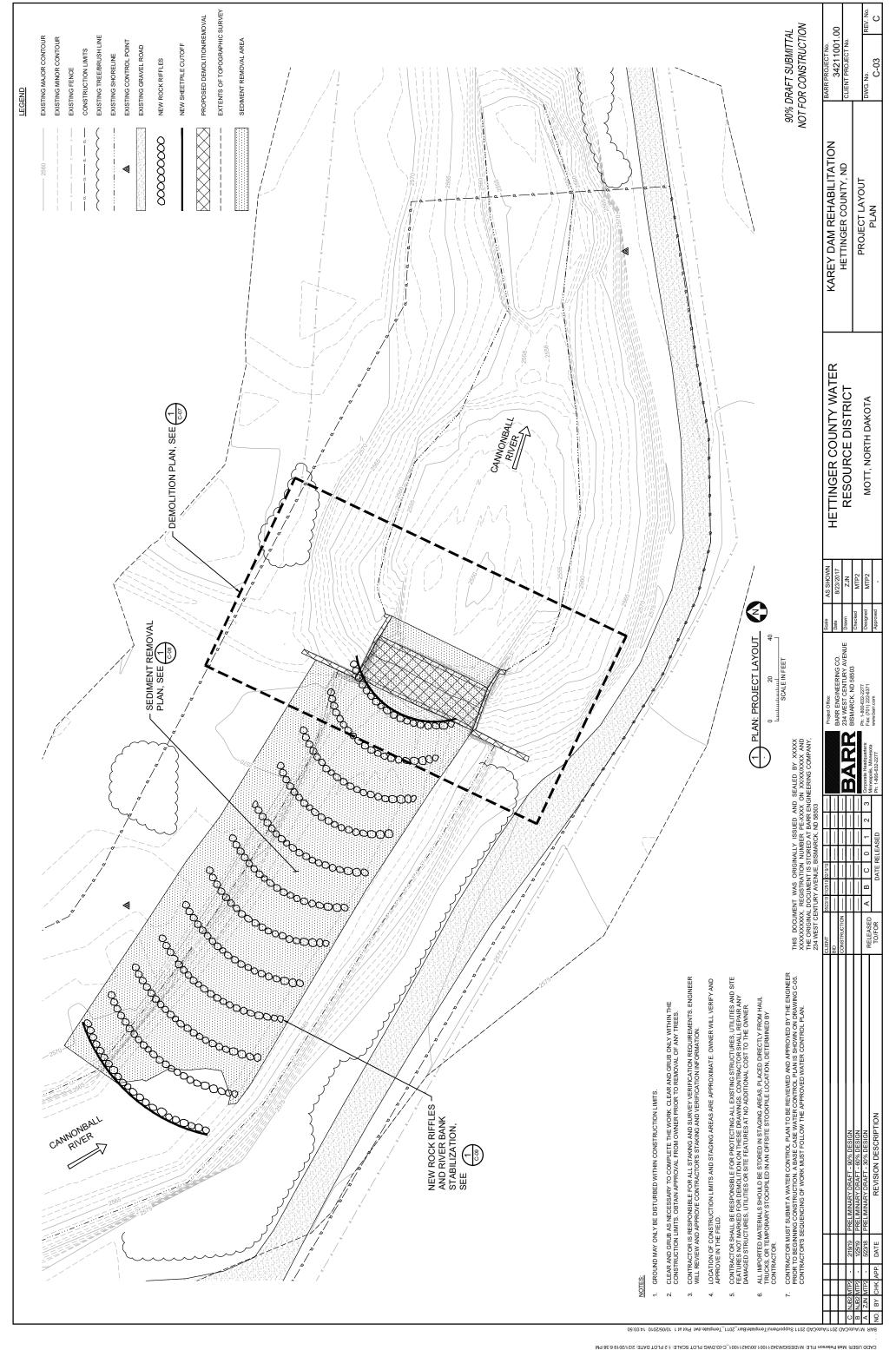
SHEET INDEX

TITLE TITLE SHEET

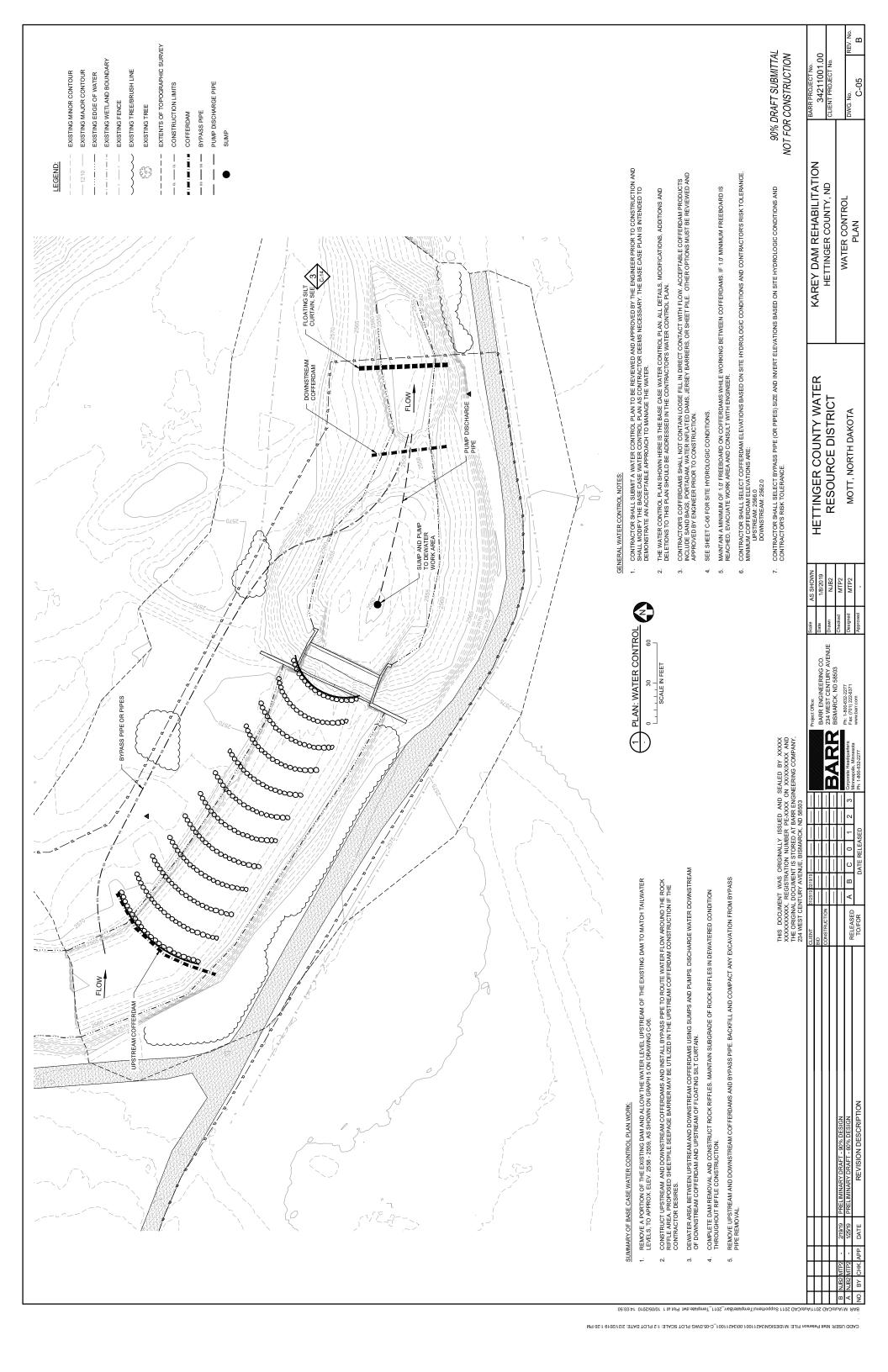
DETAIL: GRAPHICS STANDARDS

DETAIL IDENTIFIER (TYP.)

ACAD 2011/AutoCAD 2011 Support/emplate/Barr\_2011\_Template.dwt Plot at 1 10/05/2010 14:03:50











RECEIVED
MAR - 1 2019

This form is to be filled out by the project or program sponsor with State Water Commission staff assistance as Receded Applipations for cost-share are accepted at any time. However, applications received less than 45 days before a State Water Commission meeting will be held for consideration at the next scheduled meeting.

Please answer the following questions as completely as possible. Supporting documents such as maps, detailed cost estimates, and engineering reports should be attached to this form. If additional space is required, please use extra sheets as necessary.

For information regarding cost-share program eligibility see the State Water Commission Cost-Share Policy, Procedure, and General Requirements – available upon request or at www.swc.nd.gov.

Project, Program, Or Study Name Goschke Dam Spillway Gate Retrofit (Emergency)								
Sponsor(s) Pembina County Water	Resource District							
County Pembina		City Cavalier				Township/Range/Section		
Description Of Request	✓ New Up	dated (previou	sly submitted	1)				
Specific Needs Addressed By The Project, Program, Or Study  Dam gate and platform replacement								
If Study, What Type	☐ Water Supply [	Hydrologic	Floodpl	ain Mgmt.	☐ Feasi	bility		
If Project/Program								
Flood Control	Multi-Purpose	□Ва	ank Stabilizat	ion	✓ Dam	Safety/EAP		
Recreation	☐ Water Supply	□ s	nagging & Cl	earing	Prope	erty Acquisition		
☐ Irrigation	☐ Water Retention	on R	ural Flood Co	ontrol	Other	•		
Are Connections Of New	Rural Customers Loca	ated Within The	Extra-Territo	orial Jurisdict	tion Of Mu	nicipality? Yes X No		
Jurisdictions/Stakeholder Area Landowners	s Involved							
Description Of Problem C								
The Goschke Dam is in need of a new gate/operator, as well as platform and trash rack to ensure the dam works as intended. The existing gate, platform, and trash rack are damaged beyond operability and need to be replaced. This project removes and replaces the existing gate, platform, and trash rack so the dam works as designed. The gate/operator became inoperable in the fall of 2018. The gate/operator needs to be replaced in order to operate the structure for the intended flood control benefits as well as honor Water Appropriations Permits relying on volume held in the Dam.								
Has Feasibility Study Bee	en Completed?	Yes	☐ No	Ongoing	g 🔽	Not Applicable		
Has Engineering Design	Been Completed?	✓ Yes	☐ No	Ongoin	g 🗆	Not Applicable		
Have Land Or Easement	s Been Acquired?	✓ Yes	□No	Ongoin	g 🗆	Not Applicable		

Have You Applied For Any	State Permits?	Yes	☑ No	☐ Not Applicable					
If Yes, Please Explain									
Have You Been Approved For Any State Permits? ☐ Yes ☑ No ☐ Not Applicable									
If Yes, Please Explain									
Have You Applied For Any Local Permits? ☐ Yes ☑ No ☐ Not Applicable									
If Yes, Please Explain									
Have You Been Approved For Any Local Permits? ☐ Yes ☑ No ☐ Not Applicable									
If Yes, Please Explain			···						
Briefly Explain The Level C N/A.			· · · · · · · · · · · · · · · · · · ·	uisition, permits, funding, loca	al. opposition. environmental				
concerns, etc.)? No									
Funding Timeline (carefully consider when SWC cost-share will be needed) September 2019  2017-2019  2019-2021  Revent 7/4/24									
Source	Total Cost		17-6/30/19	7/1/19-6/30/21	Beyond 7/1/21				
Federal									
State Water Commission	State Water Commission \$ 103,110.00 \$ 103,110.00 \$								
Other State	\$	\$		\$	\$				
Local	\$ 34,370.00	\$ 34,370	.00	\$	\$				
Total	\$ 137,480.00	\$ 137,48	0.00	\$ 0.00	\$ 0.00				
List All Other State Of Nor N/A.  Please Explain Implement Immediate: Installation of	ation Timelines, Consider	ing All Phases							
Summer/Fall 2019: Retro									
Have Assessment Districts Been Formed? ✓ Yes ☐ No ☐ Ongoing ☐ Not Applicable									
Submitted By Pembina County Water Resource District  Date 2/08/2019									
Address City State ZIP Code									
308 Court House Dr. #5 Cavalier ND 58220									
Telephone Number Engineer Telephone Number 701-265-4511 701-237-5065									
Sponsor Email Address Engineer Email Address  llkemp@nd.gov zherrmann@houstoneng.com									
I Certify That, To The Best	Of My Knowledge The	Provided Inform		<del> </del>					
Signature Signature	A COMP MICHELES, THE I	.57.050 (111011)		C T T T T TOOK ALO.	Date   Date				

MAIL TO:

## ENGINEER'S OPINION OF PROBABLE COSTS

for the

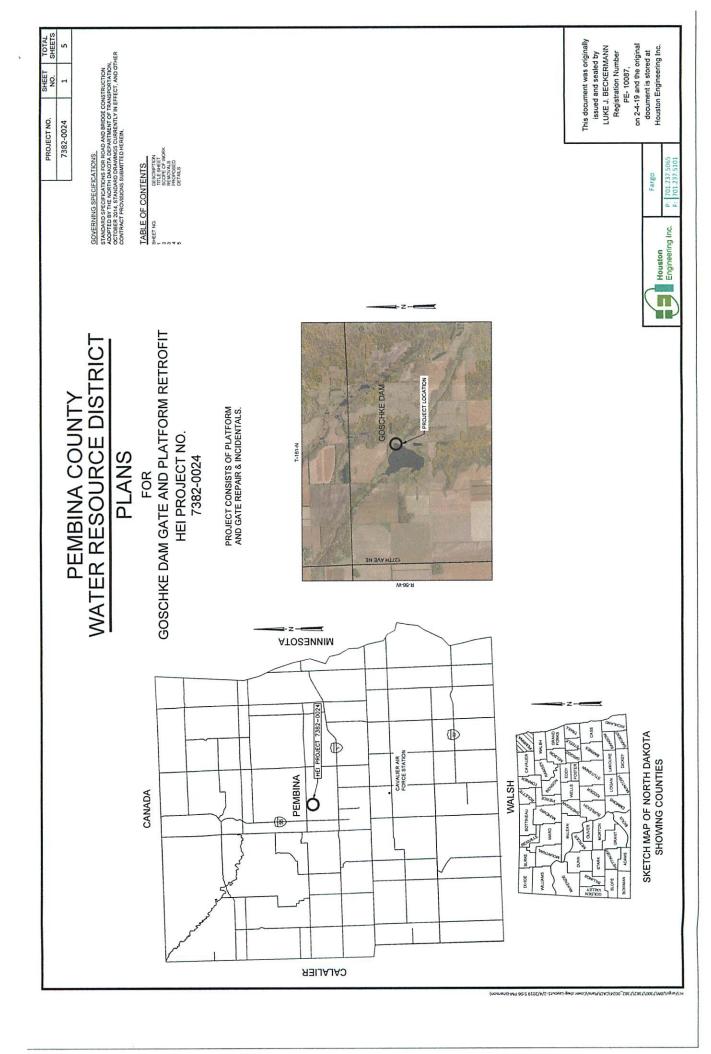
Goschke Dam Principal Spillway Gate Retrofit County of Pembina, North Dakota Pembina County Water Resource District Cavalier, North Dakota

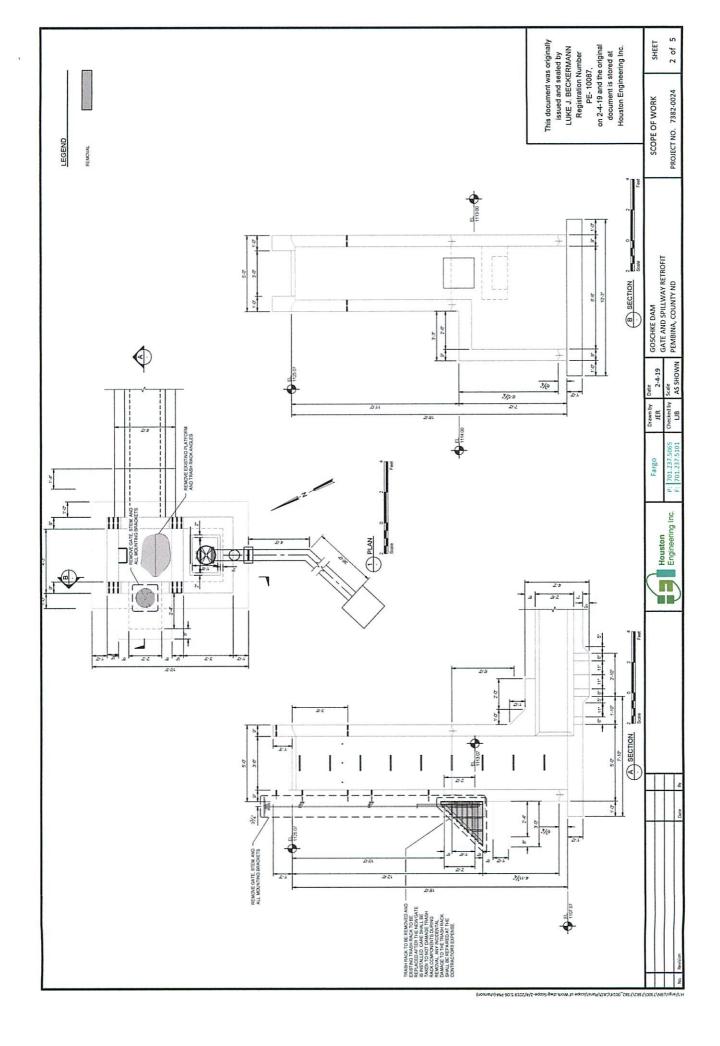
Contract Item	Work	Specification number	Estimated quantitiy	Unit	Unit Price	Total Cost
1	Mobilization		1	L.S.	\$5,000.00	\$5,000.00
2	Removal of Water	11	1	L.S.	\$5,000.00	\$5,000.00
3	Install Platform Structure	81	1	L.S.	\$50,000.00	\$58,000.00
4	Install Slide Gate	71	1	L.S.	\$14,000.00	\$13,000.00
ESTIMATED CONSTUCTION COSTS						\$81,000.00
5	Materials					\$24,500.00
6	Engineering and Construction Admin.					\$31,980.00
TOTAL PROJECT COSTS						\$137,480.00

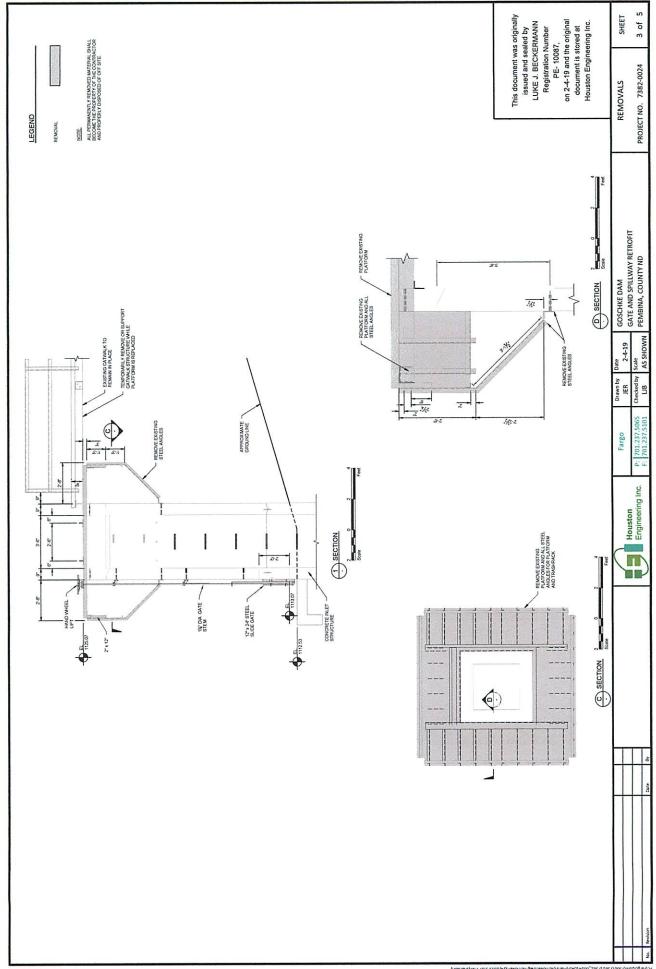
# ENGINEER'S OPINION OF PROBABLE COSTS

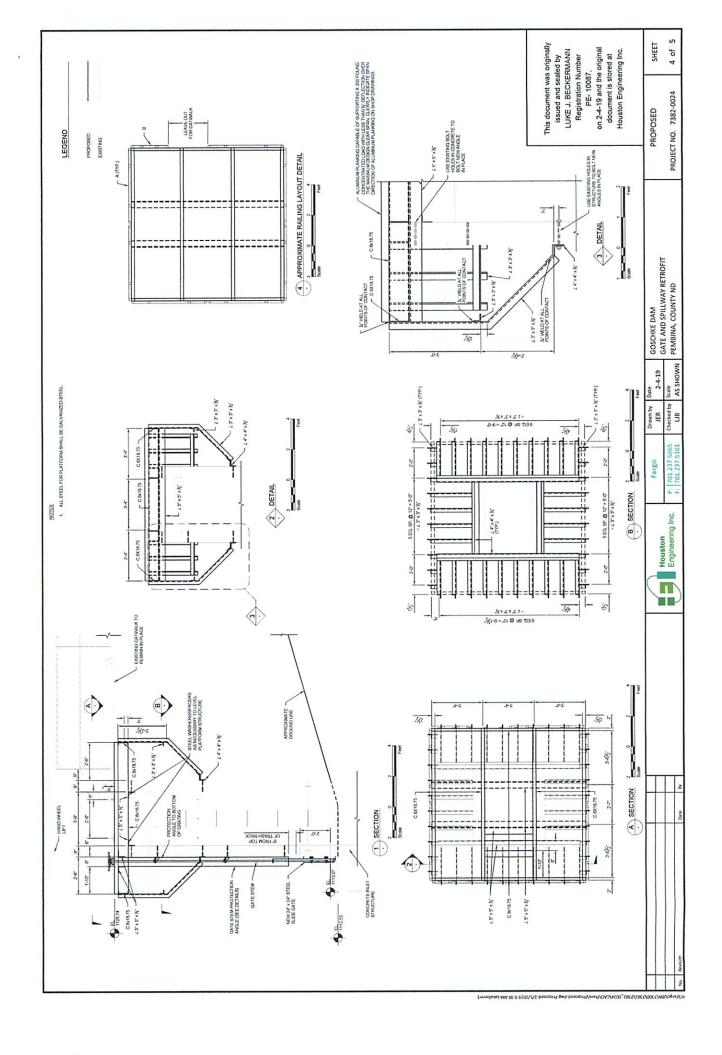
for the Goschke Dam Principal Spillway Gate Retrofit County of Pembina, North Dakota Pembina County Water Resource District Cavalier, North Dakota

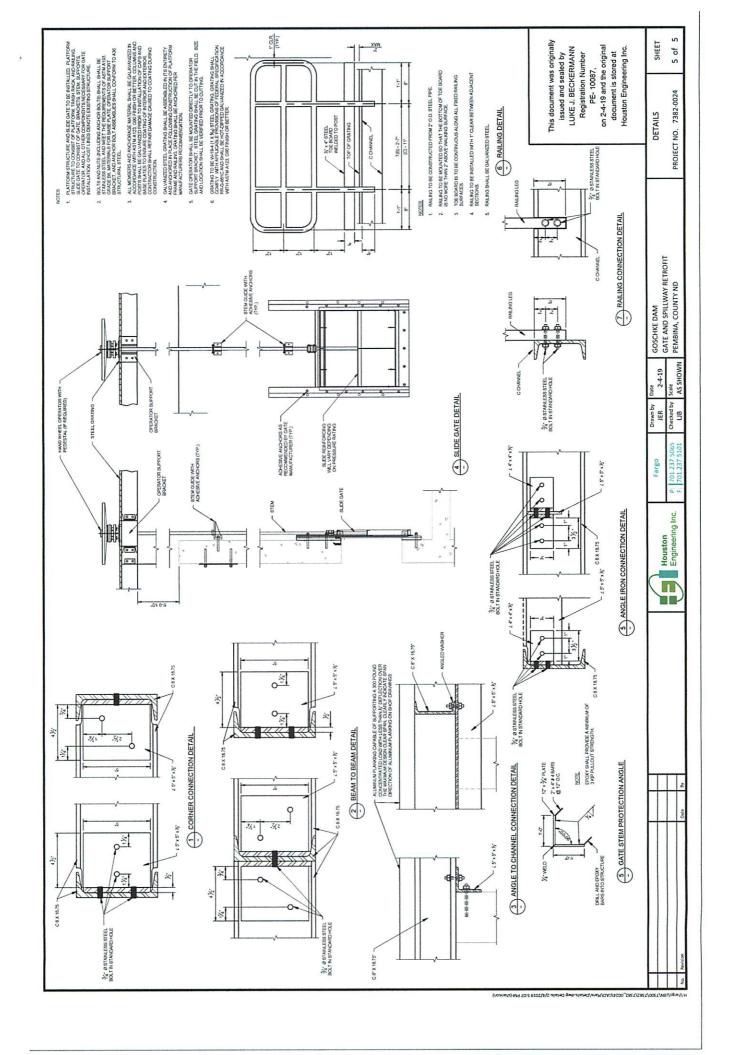
								DIG MESMITS	Sames	
					Estimate (Previously Submitted)	ısly Submitted)	Catwalk Replacement	placement	Gate Replacement	lacement
Contract	t Work	Specification Estimated	Estimated	LInit	IInit Drice	Total Cost	I Init Drice	Total Cost	Ilnit Drice	Total Cost
Item	NIO.	number	quantitiy		OIIIII	10tal C03t		10tal C03t		10tal Cost
-	Mobilization		_	L.S.	\$5,000.00	\$5,000.00	\$8,600.00	\$8,600.00	\$0.00	\$0.00
2	Removal of Water	11	1	L.S.	\$5,000.00	\$5,000.00	\$2,000.00	\$2,000.00	\$0.00	\$0.00
3	Install Platform Structure	81	1	Each	\$58,000.00	\$58,000.00	\$21,600.00	\$21,600.00	\$0.00	\$0.00
4	Install Slide Gate	7.1	1	Each	\$13,000.00	\$13,000.00	\$0.00	\$0.00	\$70,000.00	\$70,000.00
	ESTIMATED CONSTUCTION COSTS	<b>JON COSTS</b>				\$81,000.00		\$32,200.00		\$70,000.00
5	Materials	S				\$24,500.00		\$15,500.00		\$9,000.00
9	Enginee	Engineering and Construction Admin.	ruction Adm	in.		\$31,980.00		\$10,980.00		\$21,000.00
	TOTAL PROJECT COSTS					\$137,480.00		\$58,680.00		\$100,000.00
	ND STATE WATER COMMISSION COST SHARE	MISSION CO	ST SHARE	REQUEST		\$103,110.00		\$44,010.00		\$75,000.00

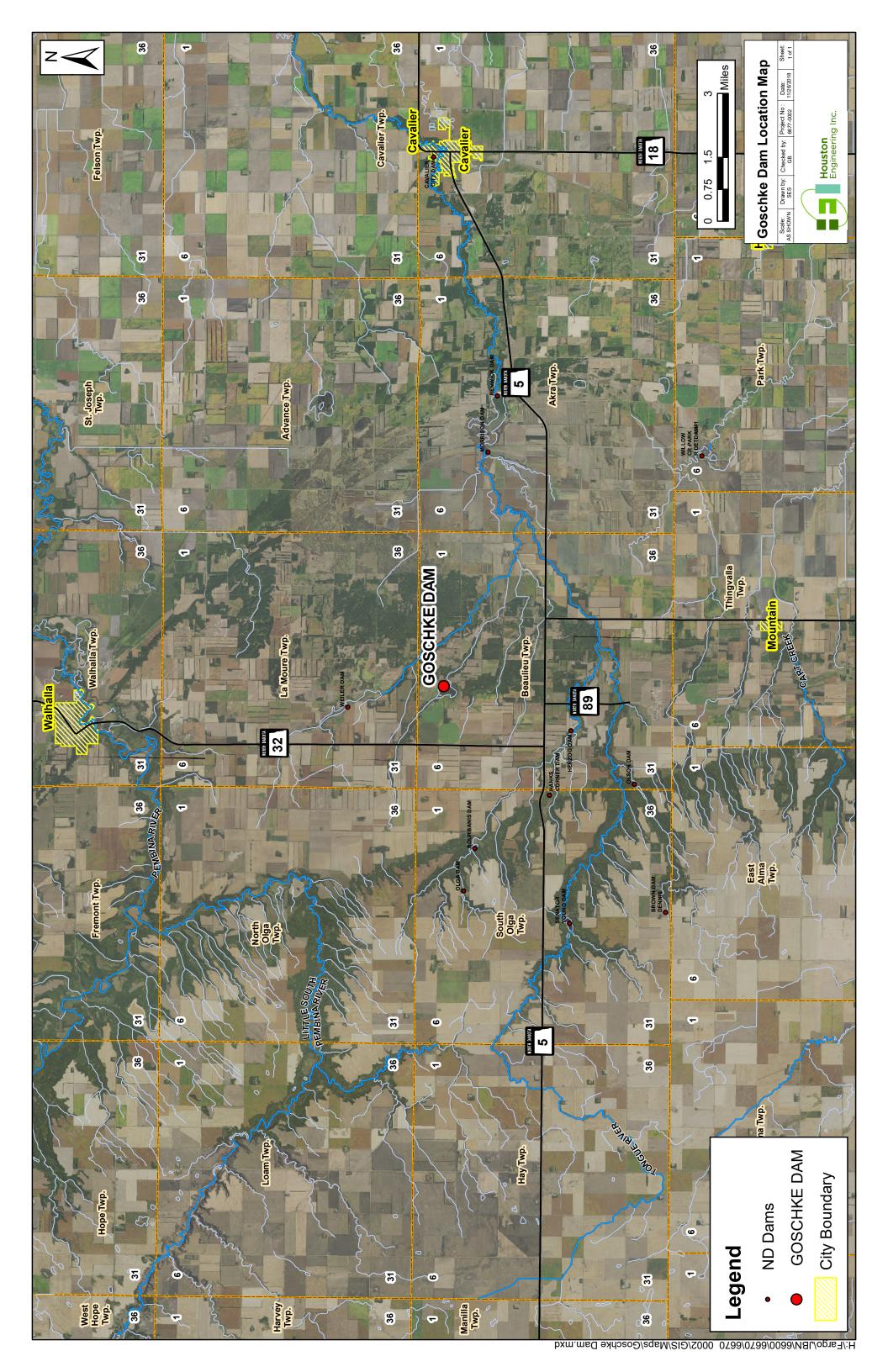












# MAR - 1 2019

Maple-Steele
Joint Water
Resource District

Beth Nangare Cost Share Program Administrator North Dakota State Water Commission 900 East Boulevard Avenue, Dept. 770 Bismarck ND 58505-0850

STATE WATER COMMISSION

Dear Beth:

RE: Upper Maple River Dam Outlet Channel Improvements - Cost-Share Request

The Upper Maple River Dam, located approximately five miles south of Hope, North Dakota, was recently constructed to provide flood protection in Cass County, Steele County and Barnes County. Due to recent high flow events, the dam has experienced significant erosion in the outlet channel immediately downstream of the principal spillway. The erosion of the channel, if not repaired and protected, will ultimately affect the function and stability of the dam. In order to address this dam safety issue, the Maple-Steele Joint Water Resource District (District) has been developing a project to repair and improve the outlet channel.

A preliminary design for the Upper Maple River Dam Outlet Channel Improvements Project (Project) has been completed and the Project is currently in the funding phase. The Project will include reconstructing the failed side slopes, removing unsuitable material, and reinforcing the channel with riprap to improve durability of the channel during high flows. The improvements associated with this project are expected to prevent future erosion that may be detrimental to the condition of the dam.

The District will be the Project sponsor and expects to complete design in spring 2019 and to complete construction by the end of 2019. Right of way acquisition will not be necessary, as the District already owns the lands needed for construction. The District has elected to move forward by filing funding applications for the design and construction of the channel improvements.

The District's consultants have developed an estimated cost of \$147,000, which includes construction costs, engineering costs, and other related project activities. With this letter and submission of supporting data, the District respectfully requests 75% cost-share on the eligible items under the State Water Commission Dam Safety section of the Cost-Share Policy for a total of \$110,250.

Enclosed is a map showing the location of the project, a preliminary set of plans, an *Engineer's Opinion of Probable Cost* and the *Cost-Share Request* form. If you have any questions, please feel free to contact us or our project engineer, Mike Opat, Moore Engineering, Inc., at 701-282-4692. Thank you.

Sincerely,

MAPLE-STEELE JOINT WATER RESOURCE DISTRICT

Me Juli

Carol Harbeke Lewis Secretary-Treasurer

**Enclosures** 

Rodger Olson Chairman Leonard, North Dakota

Josh Ihry Manager Hope, North Dakota

Gerald Melvin Manager Buffalo, North Dakota

Tor Bergstrom Manager Finley, North Dakota

Chad Miller Manager Buffalo, North Dakota

Greg Thykeson Manager Portland, North Dakota

Carol Harbeke Lewis Secretary-Treasurer

1201 Main Avenue West West Fargo, ND 58078-1301

701-298-2381 FAX 701-298-2397 wrd@casscountynd.gov www.casscountynd.gov



This form is to be filled out by the project or program sponsor with State Water Commission staff assistance as needed. Applications for cost-share are accepted at any time. However, applications received less than 45 days before a State Water Commission meeting will be held for consideration at the next scheduled meeting.

Please answer the following questions as completely as possible. Supporting documents such as maps, detailed cost estimates, and engineering reports should be attached to this form. If additional space is required, please use extra sheets as necessary.

For information regarding cost-share program eligibility see the *State Water Commission Cost-Share Policy, Procedure, and General Requirements* – available upon request or at www.swc.nd.gov.

Project, Program, Or Stud Upper Maple River Dam	•	outlet Channe	el Improve	ments		
Sponsor(s) Maple-Steele Joint Wate						
County Steele		City				Township/Range/Section T-144-N / R-56-W / S-35
Description Of Request	☑ New ☐ Up	dated (previo	usly submit	ted)		
Specific Needs Addresse Dam Safety Improvemen	• • -	ram, Or Study	′			
If Study, What Type	☐ Water Supply [	Hydrologic	☐ Floor	dplain Mgmt.	☐ Feasi	bility
If Project/Program	***************************************					
☐ Flood Control	☐ Multi-Purpose	□ B	Bank Stabili	zation	✓ Dam	Safety/EAP
Recreation	☐ Water Supply	□s	Snagging &	Clearing	Prope	erty Acquisition
☐ Irrigation	☐ Water Retention	on 🔲 R	Rural Flood	Control	Other	г
Are Connections Of New	Rural Customers Loca	ited Within Th	e Extra-Ter	ritorial Jurisdic	tion Of Mu	nicipality? Yes X No
Jurisdictions/Stakeholder Maple-Steele Joint Wate		-				
Description Of Problem C	or Need And How Proje	ect Addresses	That Probl	em Or Need		
Counties. The channel	downstream of the pi	rincipal spillw	ay structu	re is experier	ncing sign	as in Cass, Steele, and Barnes ificant erosion during recent high flow function and stability of the dam.
around the principal spil	llway structure and ir	the channel	I to protect	the dam fror	n future e	cting the slopes. Riprap will be placed rosion from high-flow events. The y be detrimental to the condition of the
Has Feasibility Study Bee	en Completed?	Yes	☐ No	☐ Ongoin	g 🗹	Not Applicable
Has Engineering Design	Been Completed?	Yes	□ No	✓ Ongoin	g 🗆	Not Applicable
Have Land Or Easements	s Been Acquired?	<b>✓</b> Yes	□No	☐ Ongoin	g 🗆	Not Applicable

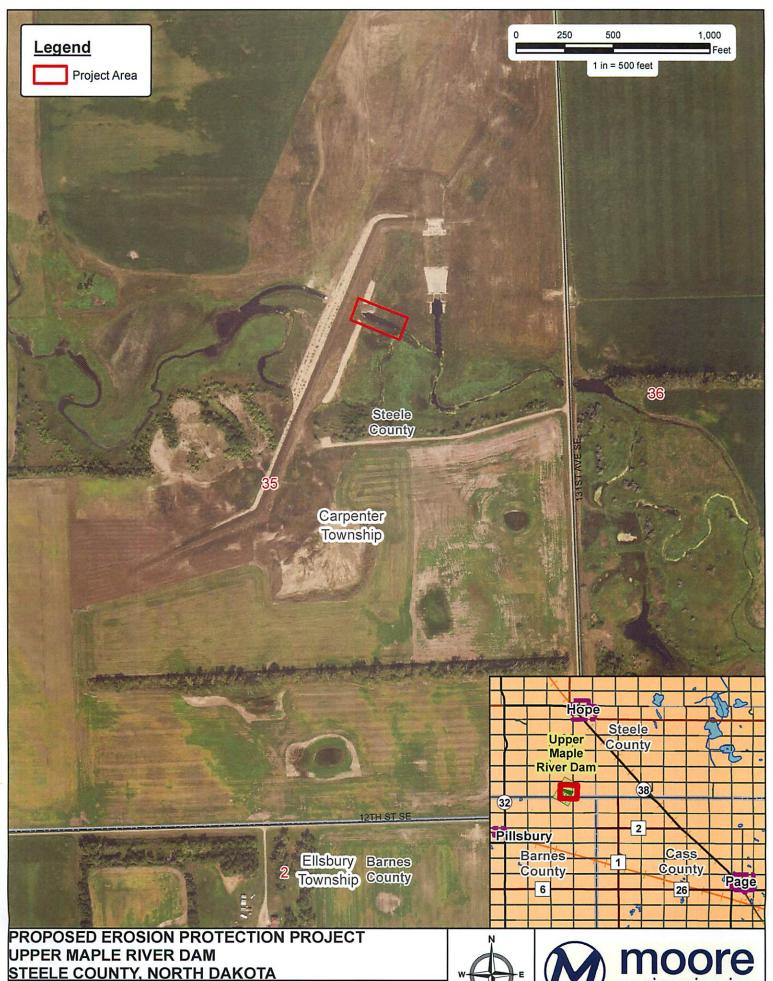
rage z or z											
Have You Applied For Any	State Permits?	Yes	☐ No	✓ Not Applicable							
If Yes, Please Explain											
Have You Been Approved I	For Any State Permits?	Yes	☐ No	☑ Not Applicable							
If Yes, Please Explain											
Have You Applied For Any	Local Permits?	Yes	☐ No	✓ Not Applicable							
If Yes, Please Explain											
Have You Been Approved I	For Any Local Permits?	Yes	☐ No	☑ Not Applicable							
If Yes, Please Explain											
The proposed improvement of th	cles To Implementation (i.e.,	problems with	D meetings.	Preliminary Design has be tion, permits, funding, local, o							
	o is unaware of any obsta consider when SWC cost-s										
	T	T	7-2019	2019-2021	D 1711/04						
Source Total Cost 7/1/17-6/30/19 7/1/19-6/30/21 Beyond 7/1/21											
Federal \$ \$ \$ \$											
State Water Commission	\$	\$ 110,250.	00	\$	\$						
Other State	\$	\$		\$	\$						
Local	\$	\$ 36,750.0		\$	\$						
Total	\$ 0.00	\$ 147,000.	00	\$ 0.00	\$ 0.00						
List All Other State Of North Dakota Funding Sources (Grant or Loan), For Which You Have Applied  None  Please Explain Implementation Timelines, Considering All Phases And Their Current Status											
Please Explain Implementation Timelines, Considering All Phases And Their Current Status Final Design - Spring 2019 Construction - Fall 2019											
Have Assessment Districts	Been Formed?	✓ Yes	☐ No	Ongoing Not Ap	plicable						
Submitted By Maple-Steele Joint Wate	r Resource District, Carol	l Harbeke Le	wis, Secreta	ry-Treasurer	Date						
Address		City		State	ZIP Code						
1201 Main Ave W		West Fargo		ND	58078-1301						
Telephone Number (701) 298-2381			Engineer T (701) 499-	elephone Number 5867							
Sponsor Email Address LewisC@casscountynd. §	gov		_	mail Address nooreengineeringinc.com							
I Certify That, To The Best	Of My Knowledge, The Pro	vided Informa	tion Is True A	nd Accurate.							
Signature	Alle I lin				Date 9-27-19						

# Upper Maple River Dam Outlet Channel Improvements Maple - Steele Joint Water Resource District Cass County, North Dakota

### Engineer's Preliminary Opinion of Probable Cost

						FUNDING S	SOURCES
BID IT	TEM NO. & DESCRIPTION	UNIT	QUANTITY	UNIT PRICE	TOTAL	NDSWC (75%)	LOCAL
1. 2. 3. 4. 5. 6. 7.	Mobilization Topsoil - Stripping & Spreading Excavation Embankment Riprap - Class III Riprap Filter Blanket Dewatering Seeding - Type III	LS LS CY CY CY SY LS LS	1 300 200 800 1,500 1	\$5,000.00 \$5,000.00 \$8.00 \$8.00 \$80.00 \$3.00 \$5,000.00	\$5,000.00 \$5,000.00 \$2,400.00 \$1,600.00 \$64,000.00 \$4,500.00 \$5,000.00 \$3,000.00	\$3,750.00 \$3,750.00 \$1,800.00 \$1,200.00 \$48,000.00 \$3,375.00 \$3,750.00 \$2,250.00 \$1,125.00	\$1,250.00 \$1,250.00 \$600.00 \$400.00 \$16,000.00 \$1,125.00 \$1,250.00 \$750.00 \$375.00
9.	Floating Silt Curtain	EA	·	\$1,500.00 uction Subtotal	\$1,500.00 \$92,000.00	\$69,000.00	\$23,000.00
		Own	Engine Engineering er Administra	g - Preliminary eering - Design - Construction ation Expenses Contingencies	\$16,000.00 \$10,000.00 \$10,000.00 \$1,000.00 \$18,000.00	\$12,000.00 \$7,500.00 \$7,500.00 \$750.00 \$13,500.00	\$4,000.00 \$2,500.00 \$2,500.00 \$250.00 \$4,500.00
			TOTAL PR	OJECT COST	\$147,000.00	\$110,250.00	\$36,750.00









# UPPER MAPLE RIVER DAM OUTLET CHANNEL IMPROVEMENTS

# MAPLE - STEELE JOINT WATER RESOURCE DISTRICT







PROJECT LOCATION

PROJECT No. 20002-890

CARPENTER TOWNSHIP, STEELE COUNTY, NORTH DAKOTA  TABLE OF CONTENTS	31 13		1	1	;	1	1	005-600	Q	*	ž	Ę	2	_ ;
MAPLE - STEELE JOINT WATER RESOURCE DISTRICT	[5	Ĺ			_			8	1				Ş	
UPPER MAPLE RIVER DAM OUTLET CHANNEL IMPROVEMENTS	<u>ب</u> يا	9	8	8	9	9	80	5	808	SOC	FIER	\$	Ġ	
TABLE OF CONTENTS	ă	8	æ	æ	æ	Æ	Š.	Ĕ	3	ĕ	8	æ		_



TANK C

CIVIL LEGEND CIVIL NOTES. GENERAL ALIGNMENTES. GENERAL ALIGNMENT LAYOUT AND CONTROL - ALIGNMENTS, LINE AND CURVE TABLES, AND SURVEY CONTROL GENERAL LAYOUT AND EROSION CONTROL PLAN PLAN AND PROFILE TYPICAL DETAILS	
0 0 0 0 0 0 0 0 0 0 0 0 0 0 0 0 0 0 0	
***	
999999	
- 0 0 4 0 0	
SHEET 2 SHEET 2 SHEET 3 SHEET 4 SHEET 5 SHEET 6	
01.31.19 SHEET 1 01.31.19 SHEET 2 01.31.19 SHEET 4 01.31.19 SHEET 4 01.31.19 SHEET 5	

TOTAL SHEETS: 8

TABLE OF CONTENTS

G-001 COVER SHEET G-002 TABLE OF CONTENTS

01.31.19 SHEET 1 01.31.19 SHEET 2

징

GENERAL

	CIVIL LEGEND		74
XAMADIGE 🕀	That then with the company	DRAWACE BREAK LINE	1
	THE TOTAL WAR DON BEEN	COSTING DRAHAGE DRECTION FINISHED DRAHAGE DRECTION & SLOPE	12
	_	FINESHED GRADE	
CO. DO ENERGY POLE	HAVIPC CONTROL - ONUA  D TRAITC CONTROL - DAULA MARGER	- 1855 - EDSTING CONTOUR ELEVATION	>, >,
		CRADE ELEVATIONS	\{\bar{\}_{1}
C. C. C. C. COSTING GUY WRE	NEW FLAND ENG SCHOM (F.E.S.)  ■ LEW FLAND STITE	CAXXXXX GRASS BUFTER PERMANENT STARBITATION AREA	
		SEDMENTATION CONTROL WATTLE	
Υ .	<b>¯</b> ♦1	SERVICE SERVICE CONTROL FINES	<b>§</b>
> ENSTING FLARED BIO SECTION (F.E.S.)  C EXSTING CLIEB STOP	A A A A A A A A A A A A A A A A A A A	CATACON MORE OF THE PROPERTY OF THE PARTY OF	)
OO EXSTRIC HYDRANT W/CATE VALVE		STORY STREET, CHRISTIAN DRIVANG	moore
C ESTING GATE VA.VE	TOWNER AND STATEMENT STATE		engineering,
A A A A A A A A A A A A A A A A A A A	NEW STORM SENEN CLANDOL	HALT PROTECTION DEVICE	
(O) EXISTING PROPANE TANK	HEW STORM SENER MARIOLE		
_			
	**************************************	ASSETMATIONS: HOC - BACK OF CLAB	
C EXSING SIGNS SURFACION BASH		$BOW \times BACK O^{\mu}WALK$ $C \times COUNTINEATION$	
-		CUP = STORM SEMER CATON BASS C CENTRACAM C COMMISSION	S
-		COP - CONTROL STRUCTURE COP - CONTROL STRUCTURE CSP - CONTROL STRUCTURE	
SS - V EXSTRIC SANTARY SCHOOL		DA - DANETER	
	_	ECC = EDGCTRICAL	1
ST -> EXSTNG STORM SEWER	ı	FIG EXISTING GRADE II	SIC.
EUSTING STORM SEWER FORCEMAN	THE OVAN LIM STEEL FING	EGN = EDGC G TANGANI EGN = EDGC EGN	ITS
		EX = EXISTING F = FIBER OPTIC	Ю:
COC EXSTING UTILITY PEDESTAL	IIIIIIIIIIIIIIIIIIIIIIIIIIIIIIIIIIIIII	FES * FLARED END SCOTON FOR * FLARED END SCOTON FOR * FLARED STORY FOR * FLORING STORY	ANN SCE
		TA - FORCEAL	thc
EXSTAG UNDERGOAD COMMUNICATIONS	A TOWN CARS AND CAPITAL (MONTAX)	NV = INGR PONT	EZC
		(P = LOW POW)	8 8
		WITH STORM SCHEN WASHOLE WITH STORM SCHENE WASHOLE WASH STORM SCHENE WITH WASHINE	13T.
ENSTRE UNDERGROUND TILENSON	記念: 小記念   NEW CONCRETE APPROACH/ON/ON/EWAY ITHERETHERETHE NEW DECYDAMUS CONCRETE	NAC A WODGEN CAN'S COMMENT OF CAN'S COMP A COMPRESS OF CAN'S COMP A COMPRESS OF CAN'S COMPRESS OF CAN'	ΑW
		OHT - OVERHEAD TELEPHONE OHTV - OVERHEAD TELEPHONE	1N
-	NEW CRUSHED COMPRETE SJAFFACE	PC - PONT OF CURVATURE PRO - PONT OF REYESE CURV	O
	COCCOCCCCC ACT NEW CONCECTE SOCIMALY ALL IN LOS PATH	PVC # POCTANT CHICAGO PIPE PT PONT OF TANGENCY PM - PM OF STREETER	97 : 명
X EXSTRIC BARGED WOLL FORCE	TOTAL STATE OF THE PERIODS AND A STATE OF THE PE	SA = NO O SHUCHON SA = SEN SHUCHON SA = SEN SHUCHON	33. 37c
-		SS ELEV " SANITARY SERVE STAVER INVERT	IAM T2 .
	PERSONAL MEM LANGSCAPMO	S.1 STORN SERER STA - ALIQUENT STATION	97 37
SOUTH STUDIES CONSTER	SECOND STATE OF THE STATE OF TH	1 - ILLPHONE 10c - 10c O CONCRETE 10r - 10c O CANCRETE	ď∀Ι
_		100 - 100 OF PIPE 10W - 100 OF WALK	ת ה
	THE PRINCE OF COMPSE	TRP - SANITARY TELEVISING RISER TRANS - TRANSCORVER TV - TELEVISION	PATE 0131 13
THE THE DOSTING CARS AND CUTTER		U - UTUTY (UNKNOWN UTUTY)	
	_		- CESANSED
REMOVE EXISTING SURFACE	NOWAY ZOON MYNDEN WOOD		REVISED
FINETIMA CONCRETE SUBSTACE	TOTAL A TREATE BASE WASHINGTON PARKET		Ц
			ğ
	æ		- [
EXSTRE SDEWALK/AULTI-USE PATH (UNCHONN SURFACE)	}•		CRAFTER RAK
	STATE STATE OF THE		REVIEWER KP.
Example WETLANDS	NEW LANCE EMPLOREEN THEE		-

To Mary St. MOOF engineering, inc. GENEKAL PROJECT No 20002 620 MANAGER MINO C-002 CARPENTER TOWNSHIP, STEELE COUNTY, NORTH DAKOTA 3 MAPLE - STEELE JOINT WATER RESOURCE DISTRICT UPPER MAPLE RIVER DAM OUTLET CHANNEL IMPROVEMENTS REVISED CIVIL NOTES

# CHANNEL APPEARANCE

- THE FINAL CONSTRUCTED CHANNEL SECTION SHALL FORM NEAT LINES WHEN VIEWED FROM ONE EINO IS AMLE TO THE OTHER END OF A MILE.
  WANNESS, BLAWES, OR DIVOTS SHALL NOT DECEED MORE THAN 0.2 FROM THE DESIRED CHANNEL PROFILE.

THE CONTRACTOR SHALL DERICSE CARE IN THEIR CONSTRUCTION OPERATIONS TO ENSURE THAT TREES, SHOUSS, FEVESE, BALLDIMSS AND GANSSES WITHIN THE RIGHT-OF-WAY AND CONSTRUCTION EASEMBIT NOT DESIGNATED FOR REMOYAL ARE NOT OISTURBED. ANY COMME TO THESE TIEMS SHALL BE REPAIRED OR REPLACED AT THE CONTRACTORS EDERING.

CLEARING AND GRUBBING/DEMOLITION

OF CHARL.
THEES AND BRANCHES MAY BE GROUND UP CHASITE AND LISED AS TEMPORARY OR PERMANENT MALCH.
ALL CLEARING AND GRUBBING WORK SHALL BE INCIDENTAL TO THE PROJECT.

UTILITIES:

# PROJECT SCHEDULE:

CHANNEL CONSTRUCTION SHALL BEGIN AT THE DOWNSTREAM END AND PROCEED UPSTREAM

- PROJECT MAINTENANCE
- THE CONTRACTOR SHALL HOLD A PRE-CONSTRUCTION MEETING PRIOR TO COMMENCING WORK ON THIS SITE.

  WORK ON THIS SITE.

  THE SITE CONTRACTORS RESPONSIBILITY FOR CHANAEL MANTENANCE, WEED CONTROL.

  FERGISH CONTROL AND FEPAR, SLIT REMOVAL AND SPOLLING, RE-GRAUMG BOTTOM AND RE-CANADMAG SICE SIGNES BE SENDELINGED. IS SHOULDED BE THE WITHOUT DESTRAINED REPROVISIBLE FOR MEASON AS CHANAEL MEASON MAINTH IN THE PROLECT. SITE PHOLOCICLY IN AND THAN THE PROLECT SITE.

  THOROUGH CHANTON OF PROJECT AND IT SHALL BE CONSIDERED INCIDENTAL TO THE PROLECT SITE.

NOT ALL UNLINES MAY BE SHOWN, PROR TO DIGGING, IT IS THE CONTRACTORS
RESPONSIBLITY TO CALL FOR UNLITY LOCALES. AND TO INMARCHET IN VITH THE REMARERS
OF ANY COMPLACT THE MACHINES AND SCHOLAGUER TO WHAT YOU WEREN YARD
CONDRINKT THE MACHINES AND SCHOLAGUE ALL UTULY RELOCATIONS. UTULY LOCATES
CAN BE REQUESTED FROM HOWEN TO ONLIVE AND THE UNLITY COMPANES DURING
CONSTRUCTOR MAY WEED TO WORK IN CONJUNCTION WITH UTILY COMPANES DURING
CONSTRUCTOR. CONTRACTORS SHALL DEAD FOR SCHOLANG
AND ALL UTILY COMPANES.
THERE SHALL IS NO CHANGE OFFICE OF THE SHALL IN COMPANES
AND SWALL LOCATE ALL LOCATE ALL BURED UTULES ON THE SITE PRIOR TO DIGGING
AND SWALL PROTECT THEM DURING CONSTRUCTION.

# DISPOSAL NOTES:

- نہ نہ
- NO MATERIAL, OTHER THAN SOLL, SHALL BE WASTED ON THE SITE.
  REMOVED TREES, MOSTO, PASTIC, MOON, METAL, ITERS AND OTHER CONSTRUCTION
  MATERIAL OR DEBRIS SHALL BE PROPERLY DESPOÉSE OF OFF SITE. THES WORK SHALL BE
  INCIDENTAL TO THE PROJECT UNLESS OTHERWISE SPECIAFED.
  AWY REMOVED THEN, ANT SALVANGED AS SHOWN ON THE PLANS BECOME THE PROPERTY OF
  THE COMPLACTOR AND MET THE COMPLACTOR'S REPONSIBILITY ONCE OFF THE SITE.
  NO MATERIAL MAY BE BURIED OR BURNED ON SITE. e

THE CONTRACTOR SHALL LIMIT WORK TO WITHIN THE CONSTRUCTION LIMITS SHOWN ON THE PLANE. CONTRACTOR IS RESPONSIBLE FOR ALL DAMAGE EXPENSE FOR WORK CONE COUTSIDE OF PROJECT REGIT-GF-WAY. AND WATERALS SHALL BE STORED WITHIN THE SITE.

CONSTRUCTION LIMITS

SIGNS AND DELINEATORS

٦i

# SURVEY NOTES:

CONTRACTOR REQUESTED SURVEYS CONDUCTED ATTER CONSTRUCTION IS COMPLETE FOR THE PREPOSE OF VERMYNS EXCANATION AND ENBANKMENT QUANTITIES SHALL BE AT THE CONTRACTORS EXPENSE CONTRACTORS POETASE OF HOUSE REQUESTED SURVEY. CONTRACTOR REQUESTED SURVEY. CONTRACTOR SHALL COORDINATE WITH RPR FOR SCHEDULING.

ALL DOSTING SIGNE, DELINEATORS, MALIBODES, AND BRIDGE END MARKERS WITHIN THE SITES WALL BE READING 3.04.WIGED, MOR RESET, AND THIRDS REMONDO SHALL BE READING STOCKHELD ON THE PROLECT BRAIN OF THE OWNER. THE CONSIDERED MADDRIAL TO THE ROBERTO THE ANY DAMAGED SIGNS SHALL BE CONSIDERED MADDRIAL TO THE ROBERTO THE ANY DAMAGED SIGNS SHALL BE REPLACED AT CONTRACTORS DEPENSE.
THE CONTRACTORS SHALL INSPECT ALL SIGNS, DELINEATORS, AND MALL BOXES PROOFT TO CONSTITUCTION AND MAD TO RESET ANY DAMAGES. THE CONTRACTOR SHALL BE RESPONSEL FOR ANY DAMAGES. DEFINITION SHALL BE

બં લ

# TRAFFIC CONTROL

ALL TRAFFIC CONTROL MEASURES NEEDED TO COMPLETE THE WORK SHALL BE INCIDENTAL TO THE PROJECT.

If SHALL BE THE COMPRACTORS RESPONSIBLITY TO INVESTIGATE THE SUITABILITY OF ROUTES WITH THE ARCHY HANNES OFFORTIOL OF THE ROUSE AND ACQUIRE THEIR SHAPPOWL PROST TO SUBMITTING A BIO AND DOTNS THE WORK.
ANY DAMAGE TO ROLADS AS A RESULT OF HALLIMS SHALL BE REPAIRED AT THE CONTRACTORS PEOPERS AND AT NO COST TO THE OWNER.
TEMPORARY HALL ROUDS AND RAMPS REQUIRED SHALL BE INDERFIAL TO THE PROJECT.

٨i က

HAUL ROADS:

SPOIL BANKS:

÷ ~ ભ <del>4</del>

DECAMTED MATERIAL, UNLESS OTHERWISE LISED ON THE PROLECT; SHALL BE PLACED IN SPOIL BANKS MALACENT TO THE CHANKET.
SPOIL BANKS SAULAENT TOTHE CHANKET.
SPOIL BANKS SHALL NOT INSPECE DISTING ORANIAGE. THE COMPACTOR WILL BE LUSLE.
FOR DANAMER FROM ANY BLOCKED DRAWAGE.
IND FOR BERNAME SHALL BE GRADED SINKOTH AND LEVEL TO THE SATISFACTION OF THE BANKSTER, DOKESS DCAMATION HAND LEVEL TO THE BRANCH SHALL BE UTILZED OR THE DOKESS DCAMATION MATERIAL.
INTAKT ALSO BE RECESSARY TO MATERIAL.
INTAKT ALSO BE RECESSARY TO MATERIAL.
INTAKT ALSO BE RECESSARY TO MATERIAL.
SPOIL DANK ALSO BE RECESSARY TO MATERIAL.
THAN ALSO BE RECESSARY TO MATERIAL.
SPOIL DANK ALSO BE RECESSARY TO MATERIAL.
THE DRAW MATCHING THE DRAW MATCHING THE SPOIL BANK MATCHING THE

ιci ø

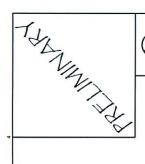
MANAGAM BERM GADGE.
TOLENNEC SYALL BE ND MOSE THAN ONE FOOT VARDANCE FROM A MAXIMUM ACTILUL FILL
TOLENNEC SYALL BE ND MOSE THAN ONE FOOT WARDANCE FROM A MAXIMUM BERM, I'E. IF ONE
TO A MANAGAM ACTILUL FILL AT A GOADGE LUKE PARALLET TO THE MINIMUM BERM, I'E OF
SETUP A LASER AT GRADGE AND WALLED THE BERM MANDIA MAKES ON THE GRADE, BTO,
AT THE END OF THE MILE, THE MARKS SHOULD ALL BE WITHIN A ONE FOOT INTERVAL.)

SKEET 2 OF

ALIGNMENTS, LINE AND CURVE TABLES, SURVEY CONTROL САRРЕИТЕЯ ТОУМИЗНІР, STEELE COUNTY, NORTH DAKOTA MAPLE - STEELE JOINT WATER RESOURCE DISTRICT UPPER MAPLE RIVER DAM OUTLET CHANNEL IMPROVEMENTS

ALIGNMENT LAYOUT AND CONTROL





BENCHMARKS/SURVEY CONTROL
PRIOR TO PROJECT START, OWNER WILL SET AND ESTABLISH
BENCHMARKS AND SURVEY CONTROL FOR THE PROJECT.

SHEET 3 OF 6 C-101

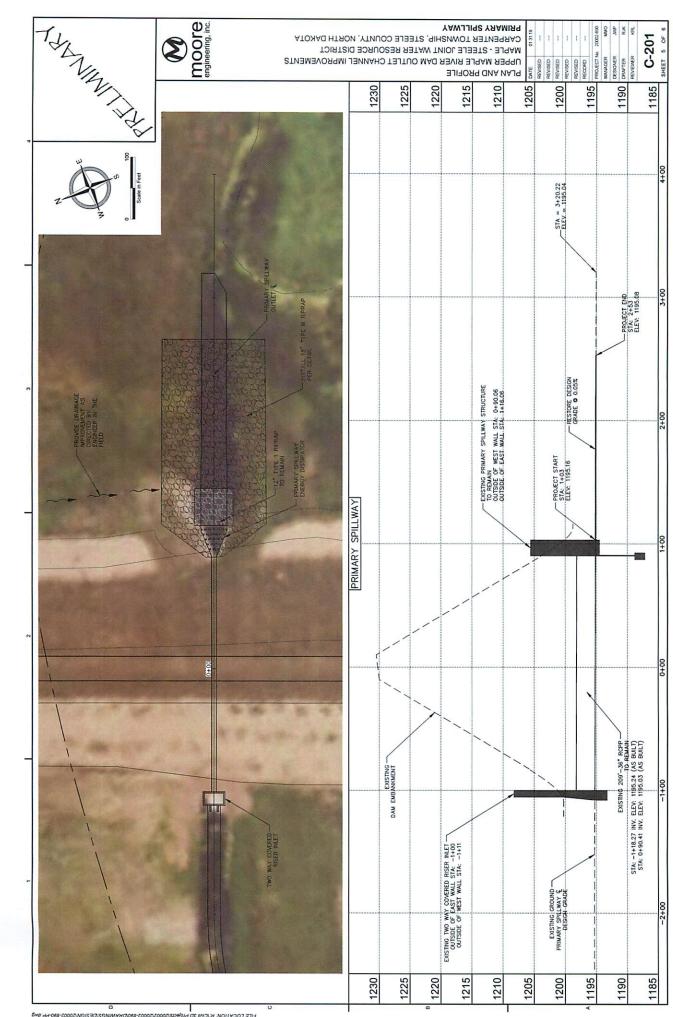
HORIL DAKOTA COGRUPATE SYSTEM OF 1929, SOUTH ZONE COMBINATION FACIOR (4) = .9998873 CROUND COGRUPATES ARE CASS COMITY GROUND COGROMATES VERTICAL CONTROL
NGVD 29

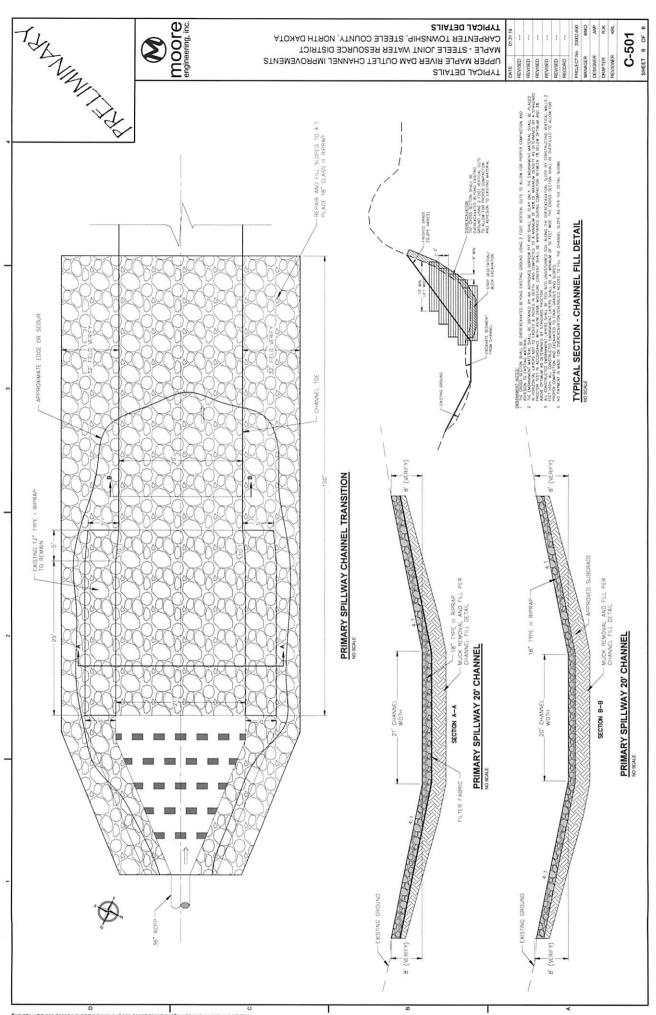
CARPENTER TOWNSHIP, STEELE COUNTY, NORTH DAKOTA MAPLE - STEELE JOINT WATER RESOURCE DISTRICT UPPER MAPLE RIVER DAM OUTLET CHANNEL IMPROVEMENTS GENERAL LAYOUT AND EROSION CONTROL PLAN

C-102

NEEDED

8. CONTRACTOR IS RESPONSIBLE FOR NON-HAZARDOUS WASTE BROUGHT TO AND STORED AT THE STEEL LITERASE IN CONTRACTOR OF STORED TO BEE BURED OF STORED AT THE STEEL LITERASE IN CONTRACTOR OF STORED TO BE BURED OF STORED AT THE STEEL OF STORED AT THE STORED TO BE BURED OF STORED AT THE STORED BY STAFFED UP MADDATIC. ENGINEED BY STAFFED UP MADDATIC. ENGINEED SHALL BE CONTRED HOWED ATTLE. OF STORE MADIES AS A STRANGE OF STORED AND STORED AT THE WANGES HAS ARE REQUIRED IN THE PLANS AS PART OF STORE MADIES AS STRANGE OF STORED AND STORED AT THE WANGES AS STRANGE OF STORED AT THE WANGES AS STRANGE OF STORED AND STORED AT THE WANGES AS STRANGE OF STORED AND STORED AT THE WANGES AS STRANGE OF STORED AND STORED AT THE WANGES AS STRANGE OF STORED AT THE WANGE STORED





SWPP – RFP for Transfer of Ownership of SWPP and funding models Page 3 April 4, 2019

Scope of Services	Tasks		Cost
Project Management	Kick off meetings, monthly progress meetings, monitor and report project schedule, QA/QC	\$	14,939.00
	Review details, evaluation of transferring existing Capital Repayment, develop alternatives for Capital Repayment whether ownership is		
Construction Contracts	transferred or retained Evaluate additional work and staff required by SWA	ᠰ	39,276.00 580.00
Water Rates	Review of existing rates, summarizing the costs identified, allocation of costs, quantify impact to all customers	\$	26,560.00
Evaluation of results	Evaluation of impacts to water users and State	\$	23,526.00
	Reviewing and summarizing different funding models and discussing		
Comparative Analysis - Optional*	merits and demerits of the different models	<u>۸</u>	45,656.00
Technical Memoranda - Capital Repayment and Rate Evaluation	Preparation and presentation to the Commission	\$	3,440.00
Technical Memoranda - Comparative Analysis -			
Optional*	Preparation and presentation to the Commission	\$	3,780.00
Final Report	Preparation and presentation to the Commission	\$	15,654.00
Reimbursable cost		\$	3,168.00
Total for Phase 1		\$ 17	\$ 176,579.00
<b>Total for Phase 1 without Comparative</b>			
Analysis		\$ 12	\$ 127,143.00

Table 1: Phase 1 Scope and Cost

SWPP – RFP for Transfer of Ownership of SWPP and funding models Page 4 April 4, 2019

Scope of Services	Tasks		Cost
Project Management	Kick off meetings, monthly progress meetings, monitor and report project schedule, QA/QC	\$	6,196.00
Ownership of land and associated facilities	Review sample titles and deeds, record search, legal descriptions, chain of title, quantify cost to prepare, execute and record transfer documents.	❖	20,540.00
Construction Contracts	Review construction documents expected to be open by the end of 2019-2021 biennium and evaluate impacts to ongoing construction and warranty	↔	9,844.00
Water Supply Contracts	Review sample existing contracts, evaluate the amendment process and quantify cost to amend the contracts	\$	6,240.00
Easements and permits	Review sample easements and permits, opinion and determination of transferability, quantify permits using GIS, quantify costs to transfer easements and permits, quantify costs for new permits and easements as needed	\$	50,428.00
Other Agreements	Review other sample agreements, evaluate the amendment process, quantify cost to amend the agreements and to establish new agreements as needed	٠	24,168.00
Legislation Changes	Review applicable sections of Century code and provide a summary of required changes	φ.	1,940.00
Technical Memoranda covering Ownership, Easements, permits			
and Contracts, Agreements	Preparation and presentation to the Commission	\$	8,884.00
Final Report	Preparation and presentation to the Commission	\$	11,956
Reimbursable cost		\$	1,299
Total for Phase 2		\$ 14	\$ 141,495.00

Table 2: Phase 2 Scope and Cost



Water | Transportation | Municipal | Facilities

### Scope of Services **DRAFT**

### **Southwest Pipeline Project Transfer of Ownership**

## North Dakota State Water Commission *March 22, 2019*

Task No.*	Description
	Alternative 1
1	Project Management and Administration
2	Capital Repayment Evaluation
4	Construction Contracts – Alt 1
8	Water Rates
9	Evaluation of Results
10	Comparative Analysis
12	Technical Memoranda – Alt 1
13	Alternative 1 Report
	Alternative 2
1	Project Management and Administration
3	Ownership of Land and Associated Facilities
4	Construction Contracts – Alt 2
5	Water Supply Contracts
6	Easements and Permits
7	Other Agreements
11	Legislative Changes
12	Technical Memoranda – Alt 2
13	Final Report

### This Scope of Services pertains to the following work items:

The Project includes a study regarding the Transfer of Ownership of the Southwest Pipeline Project (SWPP) from the State Water Commission (SWC) to the Southwest Water Authority (SWA). The purpose of the Study is to determine the advantages and disadvantages of the State divesting ownership of the SWPP. The study will include updates and input from the SWC staff via monthly progress meetings, interim technical memoranda and presentations at regular commission meetings. Comments will be taken after each presentation and addressed in the final reports. The project has been divided into two alternatives at the request of SWC staff. The tasks are numbered according to the original RFP. The individual tasks are described below.

### Alternative 1

**Task 1, Project Management and Administration** - The Project Manager will ensure that the project proceeds in a timely and efficient manner, and that the Owner is provided proper communication of the project status. The subtasks for this section include the following:

- 1.1 Kick-Off Meeting.
- 1.2 Monthly Progress Meetings with SWC.
- 1.3 Monitor and Report Project Schedule.
- 1.4 Quality Assurance/Quality Control.

**Task 2, Capital Repayment Evaluation** – The Capital Repayment Evaluation will include a review of the existing capital repayment model for the SWPP, and an evaluation of potentially equitable options for adjustments if ownership were transferred or retained. The following subtasks are included:

- 2.1 Review details of the current Capital Repayment program along with historic increases in those payments.
- 2.2 Review details of Capital Repayments made to date, including payments from all customer classes and to State and federal loans and bonds and State Trust Funds.
- 2.3 Review details of the Replacement and Extraordinary Maintenance Fund payments and identify any overlap with future Capital Projects.
- 2.4 Evaluate whether the existing Capital Repayment model, with future payments made into the Trust Fund(s), can be transferred to the SWA or if new debt must be secured to provide a lump-sum payment at the time of ownership transfer.
- 2.5 Develop alternatives for modifying the Capital Repayment model by the SWA if ownership is transferred.
- 2.6 Develop alternatives for modifying the Capital Repayment model by the SWA if ownership is retained by the State Water Commission

**Task 4, Construction Contracts** – This task includes the evaluation of the effect of transfer of ownership on open construction contracts. The subtasks for this Alternative include the following:

4.3 Evaluate additional work for the SWA to perform construction management functions and additional staff requirements.

**Task 8, Water Rates** – This task includes the evaluation of the potential impact of rates to existing water users. The Water Rate Analysis will not evaluate changes to customer classifications or changing the allocation between the customer groups. Rather the percent change in rates will be proportionate for all customer groups. The subtasks for this section include the following:

- 8.1 Review of existing rates.
- 8.2 Summary of the one time and recurring costs identified above.
- 8.3 Evaluation of the distribution of costs to all customer classes.
- 8.4 Quantify the rate impacts on all customer classes.

**Task 9, Evaluation of Results** – This task includes the evaluation of the relative merits or lack thereof of the State divesting ownership of the SWPP to the SWA based on the analyses above. The subtasks for this section include the following:

- 9.1 Evaluation of the affordability of water rates with respect to median household incomes.
- 9.2 Evaluation of the impacts to the Trust Fund(s) with respect to the Capital Repayment revenue stream.
- 9.3 Evaluation of other impacts on both the water users and the State of North Dakota.

**Task 10, Comparative Analysis** – This task includes the completion of a comparative analysis of the funding framework currently used for the SWPP with that currently used by the Western Area Water Supply, Northwest Area Water Supply, and the proposed Red River Valley Water Supply Project. The subtasks for this section include the following:

- 10.1 Review and summarize capital financing programs used or proposed by each of the other 3 large regional water systems, including federal funding, state cost sharing assistance, and local share. Provide general comparative analysis of the funding model utilized by smaller rural water systems.
- 10.2 Document discussion of the merits and demerits of each capital financing model as it pertains to the SWPP

### Assumptions:

1. The impacts of the models on the end users is not a part of this analysis.

**Task 12, Technical Memoranda** – Technical Memoranda will be issued during the course of the project at specific milestones. The goal of the Technical Memoranda is to keep stakeholders updated on key project information and to allow for stakeholder input. The Technical Memoranda planned for this Alternative are:

- 12.3 Technical Memoranda 3 Capital Repayment and Rate Analysis
- 12.4 Technical Memoranda 4 Comparative Analysis

**Task 13, Alternative 1 Report** – This task includes the consolidation of all the above analyses. The subtasks for this section include the following:

- 12.1 Draft Report.
- 12.2 Commission Presentation.
- 12.3 Final Report.

### Alternative 2

**Task 1, Project Management and Administration** - The Project Manager will ensure that the project proceeds in a timely and efficient manner, and that the Owner is provided proper communication of the project status. The subtasks for this section include the following:

- 1.1 Kick-Off Meeting.
- 1.2 Monthly Progress Meetings with SWC.
- 1.3 Monitor and Report Project Schedule.
- 1.4 Quality Assurance/Quality Control.

**Task 3, Ownership of Land and Associated Facilities** – This task includes the evaluation of a potential process for transferring all land interests and associated facilities from the SWC to the SWA, including a quantification of anticipated costs. All land interests and associated facilities would need to be transferred to the SWA. The subtasks for this section include the following:

- 3.1 Review Titles and Deeds.
- 3.2 Review Legal Descriptions.
- 3.3 Verify the Chain of Title.
- 3.4 Quantify the cost to Prepare Ownership Transfer Documents.
- 3.5 Quantify the cost to Execute and Record Transfer Documents.

### Assumptions:

- 2. The SWC owns 38 land parcels for the SWPP. The ownership documents for the SWPP land and associated facilities will be provided by the SWC rather than individually researched through County records.
- 3. A representative sample of the titles and deeds will be reviewed and evaluated.
- 4. The titles and deeds that are reviewed will be taken randomly over the life of the project.

**Task 4, Construction Contracts** – This task includes the evaluation of the effect of transfer of ownership on open construction contracts. The subtasks for this Alternative include the following:

- 4.1 Review of open construction contracts.
- 4.2 Evaluation of the effects of ownership transfer on ongoing construction and warranties.

### Assumptions:

 The SWC will provide copies of construction contracts that are expected to be open by the end of the 2019-2021 Biennium. Those contracts expected to be closed by then will not be reviewed.

**Task 5, Water Supply Contracts** – This task includes the evaluation of a process for amending the existing water supply contracts. The subtasks for this section include the following:

- 5.1 Review of existing contracts.
- 5.2 Evaluation of the contract amendment process.
- 5.3 Quantify the cost to amend the contracts.

### Assumptions:

- 1. Water Supply Contracts will be provided by the SWC
- 2. Approximately 1/3 of the existing water supply contracts will be reviewed.
- 3. The reviewed contracts are assumed to be representative of all contracts for the purpose of estimating the time and cost required to transfer ownership.

**Task 6, Easements and Permits** – This task includes the evaluation of a process for amending the easements and permits issued to the SWC for the SWPP and any associated impacts to the SWPP. The subtasks for this section include the following:

- 6.1 Review easements and Permits.
- 6.2 Opinion and determination of transferability.
- 6.3 Estimation of the number and type of permits based on GIS information.
- 6.4 Quantify the cost to transfer easements and permits.
- 6.5 Quantify the cost to establish new easements and permits where required.

### Assumptions:

- 1. Easement and permit documents will be provided by the SWC.
- 2. A representative sample of easements and permits will be selected over the course of the Project; 32 easements and 32 permits taken from 16 separate contracts spaced over the 40 years of the Project.
- 3. GIS files will be provided by the SWC.
- 4. The reviewed easements and permits are assumed to be representative of all easements and permits for the purpose of estimating the time and cost required to transfer ownership.

**Task 7, Other Agreements** – This task includes the evaluation of a process for amending the other agreements issued to the SWC for the SWPP and any associated impacts to the SWPP. The subtasks for this section include the following:

- 7.1 Review of other agreements.
- 7.2 Evaluation of the agreement amendment process.
- 7.3 Quantify the cost to amend the agreements.
- 7.4 Quantify the cost to establish new agreements where required.

**Task 11, Legislation Changes** – This task includes the identification of legislative changes required to transfer the ownership of the SWPP. The subtasks for this section include the following:

- 11.1 Review of the ND Century Code Chapters 61-24.3 and 61-24.5 regarding the SWPP and the SWA.
- 11.2 Summary of provisions requiring modification for Ownership Transfer.

**Task 12, Technical Memoranda** – Technical Memoranda will be issued during the course of the project at specific milestones. The goal of the Technical Memoranda is to keep stakeholders updated on key project information and to allow for stakeholder input. The Technical Memoranda planned for this Alternative are:

- 12.1 Technical Memoranda 1 Ownership, Easements and Permits
- 12.2 Technical Memoranda 2 Contracts and Agreements

**Task 13, Final Report** – This task includes the consolidation of all the above analyses. The subtasks for this section include the following:

- 12.1 Draft Final Report.
- 12.2 Commission Presentation.
- 12.3 Final Report.

### **PROJECT SCHEDULE**

Milestones	Completion Date (Week of)*
Execute Engineering Agreement – Alternative 1	April, 2019
Deliver Draft Technical Memoranda 3 – Capital Repayment and Rates Analysis	September 19,
and Draft Technical Memoranda 4 – Comparative Analysis to SWC staff	2019
Present Draft Technical Memorandum 3 and 4 to Commission	October 3, 2019*
Deliver Draft Alternative 1 Report to SWC Staff	November 21, 2019
Present Draft Alternative 1 Report to Commission	December 6, 2019
Deliver Final Alternative 1 Report to SWC Staff	December 20, 2019
Execute Engineering Agreement – Alternative 2	December, 2019
Deliver Draft Technical Memoranda 1 – Contracts and Agreements to SWC staff	February, 2020
Present Draft Technical Memoranda 1 to Commission	February, 2020
Deliver Draft Technical Memoranda 2 – Ownership, Easements, and Permits to SWC staff	April, 2020
Present Draft Technical Memoranda 2 to Commission	April 2020
Deliver Draft Final Report to SWC Staff	June, 2020
Present Draft Final Report to Commission	June, 2020
Deliver Final Report	June, 2020

<sup>\*</sup>Each presentation of the technical memoranda will be followed by a 30 day comment period. Comments will be addressed in the final reports.



### Southwest Pipeline Project Transfer of Ownership Proposed Project Timeline

### **Proposed Deliverables**

Work Schedule and Tasks						2019	)			
Task	March	April	May	June	July	August	September	October	November	December
Project Coordination										
Anticipated Contract Execution			$\Box$		ш					
Milestone Coordination Meetings										
Capital Repayment										
Review details of current Capital Repayment Program	$\sqcup \sqcup$				$\sqcup \sqcup$	$oldsymbol{+}$	$oldsymbol{\sqcup}oldsymbol{\sqcup}oldsymbol{\sqcup}$	$\cdots$		
Review details of Capital Repayments made to date	+++				$\sqcup$	++++		++++		
Review details of REM payments Evaluate whether the existing model can be transferred	++++		+++++				++++			
Develop alternatives - SWA Ownership	<del>                                     </del>				$\Box$			++++		
Develop alternatives - SWC ownership										
Ownership of Land and Associated Facilities										
Title and Deed Review	++++						++++			
Process Evaluation	++++	H				<del>                                     </del>	<del>                                     </del>	<del>                                     </del>		
Quantification of Costs										
	HII			+ $+$ $+$ $+$ $+$ $+$ $+$ $+$ $+$ $+$ $+$ $+$ $+$	$H\Pi$					
Construction Contracts	$oldsymbol{\sqcup}oldsymbol{\sqcup}oldsymbol{\sqcup}$					$\blacksquare$				
Contract Review	+++				+++	++++	╂┼┼┼╂			
Evaluation of Impacts				+++		╂┼┼┼	╂┼┼┼╂	+++	<del>┠╎╎╎</del>	<del>                                     </del>
Water Supply Contracts				$\top$						
Contract Review	<del>         </del>									
Process Evaluation										
Quantification of Costs	+++	++++		+++						
Easements and Permits										
Easement Review	+++						<del>                                     </del>			
Determination of Transferrability	<del>         </del>									
Permit Review										
Process Evaluation	+++		$\square$			$oldsymbol{+}oldsymbol{+}oldsymbol{+}$	$oldsymbol{\sqcup}$			
Quantification of Costs							<del>                                     </del>			
Other Agreements										
Agreement Review	HH				ttt	<del>1                                      </del>	<del>                                     </del>			
Process Evaluation										
Quantification of Costs	+++	+++		+++	HH		<del>                                     </del>			
Water Rate				+++						
Summarize Transfer Costs and Allocation	++++							<del>                                     </del>		
Evaluate Rate Impacts										
Fuglication of Bosults	+++			+++						
Evaluation of Results  Evaluate Feasibility of Alternatives		+++	+++++		+++	$\blacksquare$	$\blacksquare$			
Evaluate Feasibility of Alternatives	+++	++++	+++++	+++		++++				
Comparative Analysis										
Review and summarize capital financing programs										
Document discussion of merits/demerits of each										
							<del>                                     </del>			
Legislation Changes				$\top \!$						
ND Century Code Review										
Assessment of Legislative Changes				$+\Pi$	$\Pi$					
Reports			++++	+++		╂┼┼┼	╂┼┼┼╂	+++	<del>┠╶╎╴╎</del> ╶┤	<del>                                     </del>
Draft Tech Memo #1: Contracts and Agreements				+++		++++	<del>╏╎╎╏</del>		<del>┠╶╎╴╎</del> ╶┤	
Draft Tech Memo #2: Ownership, Easements and Permits				+++	<del>                                     </del>		<del>                                     </del>	<del>                                     </del>	<del>┠╶╎╴╎</del> ╶┤	
Draft Tech Memo #3: Capital Repayment and Rate Analysis				+++			<del>                                     </del>		<del>┠╶╎╴╎</del> ╶┤	
Draft Tech Memo #4: Comparative Analysis	▋▐	▋╽┼	<del>                                     </del>	+++		++++		<del>                                     </del>	<del>┠╎╎╎</del> ┤	
Draft Report				+++		++++	<del>                                     </del>			<del>                                     </del>
Presentation of Findings				$\neg \neg \vdash$		<u> </u>				
Final Report			$\Box$	+++		<del>                                      </del>	<del>                                      </del>	<del>                                     </del>		
:s. riepore										



# Southwest Pipeline Project Transfer of Ownership Proposed Project Timeline Alternates 1 and 2

**Proposed Deliverables** 

Alternose 1  To 1 Personal Programmer Control Contr	Proposed Deliverables	_																		_	0010	2020																			_
Alternate 1  Los 1, Florida Common Control Control  Montrol Control Control  Montrol  M	Work Schedule and Tasks																			2	2019 -	2020														_					_
Note of the content o	Task		Apri			May		Jun	e		July		Au	igust	5	Septem	ber	C	Octobe	r	Nove	mber	Dec	embe	r	Janu	ary	F	ebrua	iry	N	1arch		Ар	ril		May	,		lune	
Note of the content o																																			, ,						
Macro Control Program of Macro	Alternate 1	Ш	Ш			Ш	Ш		Ш	Ш	Ш	Ш		Ш				Ш	Ш	Ш					Ш		Ш	Ш	Ш				Ш	Ш	Ш	Ш				Ш	L
Section Control Contro	Task 1 - Project Management and Administration	Ш					Ш			Ш										Ш							Ш	Ш	Ш	Ш			Ш		Ш	Ш				Ш	L
Grant Control Resources Resources (Control Resource	Anticipated Contract Execution	ш				Ш	Ш			Ш	Ш			Ш		Ш		Ш		Ш	Ш				Ш		Ш	Ш	Ш	Ш			Ш		Ш	Ш	Ш			Ш	L
Section control from the programme in dear the section of the section of the programme in dear the section of the section of the programme in dear the section of the programme in dear the section of the programme in dear the section of	Milestone Coordination Meeting	Ш	Ш		Ш		Ш			Ш		Ш						Ш		Ш					Ш	Ш	Ш	Ш	Ш	Ш		Ш	Ш		Ш	Ш				Ш	
Section control from the programme in dear the section of the section of the programme in dear the section of the section of the programme in dear the section of the programme in dear the section of the programme in dear the section of		Ш	Ш		Ш		Ш		Ш	Ш	Ш	Ш		Ш		Ш		Ш		Ш					Ш	Ш	Ш	Ш	Ш	Ш			Ш			Ш				Ш	
The second care of Control Responses control and contr		╨			ш	Ш	Ш			Ш	Ш							Ш		Ш	Ш		Ш		Ш		Ш	Ш	Ш	Ш	$\perp$		Ш	Ш	Ш	Ш	Ш			Ш	Ļ
According Address of Control (1997)   According to the control (1997)		₩	Ш		Щ	Щ	Щ			Ш		Ш	Ш	$\perp \downarrow \downarrow$		Ш		Ш		Ш					Ш	Ш	Ш	Ш	Ш	Ш		Ш	Ш	$\coprod$	Ш	Ш	Ш			Ш	L
Excess extends or covers or not only control or covers o		₩	Ш		Ш		Щ		Ш	Ш	Ш	Ш	Ш	$\perp \downarrow \downarrow$		Ш		Ш		Ш					Ш	Ш	Ш	Ш	Ш	Ш		Ш	Ш	$\coprod$	Ш	Ш	Ш			Ш	Ļ
Total - Control Cont		╨	Ш	Ш	Ш		Ш		Щ	Щ	Ш	Ш	Ш			Ш		Ш		Ш					Ш	Ш	Ш	Ш	Ш	Ш	_		Ш	$\sqcup \!\!\! \perp$	$\bot \bot$	Ш	Ш		Щ	Ш	ļ
Tools		₩	Ш		Ш		4			H	Ш	Щ	ш	$\perp$		$\perp \perp \mid$		Ш		Ш					Ш		Ш	Н	Ш	4	_		Ш	$oxed{oxed}$	$\bot$	Ш	$\perp \downarrow \downarrow$			$\bot \bot$	ļ
Time of Continued Continue		₩	11			11	$\bot \bot$	$\bot \! \! \! \! \! \! \! \! \! \! \! \! \! \! \! \! \! \! \!$		Ш		Ш				Ш		Ш		Ш	44				Ш		Ш	Ш	Ш	$\blacksquare$	_		Ш	$\sqcup$	44	Ш	_			₩	1
Constitution   Cons	Develop alternatives - SWC Ownership	₩	+	$\perp$	$\vdash$	-	╀	44	┢	₩	$\perp$	$\dashv$	$\blacksquare$		-	ш		H	++	+	44	44			H		$\vdash$	₩	+	$\dashv$	_	$\vdash$	H	$\bot \bot$	+	₩	-		_	₩	ļ
Constitution   Cons		₩	ш	_	ш	ш	$\bot \bot$	$\bot \! \! \! \! \! \! \! \! \! \! \! \! \! \! \! \! \! \! \!$		Ш		Ш		$\perp$	-	Ш		Ш		Ш	44				Ш	Ш	Ш	Ш	Ш	$\blacksquare$	_	Ш	Ш	$\sqcup$	44	Ш	_			₩	1
Figure 1 New York Calcular Services  John St. Park Calcular Services  Coulted Teaching of Ministry  The Calcular Services of Ministry  The Calcular Servi		₩		_	4		+	+		+			- -		-	+		Н	44	Н	+	++	$\vdash$		Н		##	++	++		-		Н-	++	++	+	-			₩	Ļ
Designation of Control Contr	Evaluation of Impacts	₩		_	_		+	+		+			- -		-	+		Н	44	Н	+	++	$\vdash$		Н		##	++	++		-		Н-	++	++	+	-			₩	Ļ
Designation of Control Contr	T. 1.0. W D	₩	++	-		##	+	+		+	Н	ш		-	_	ш		Н	44	Н	+	++	$\vdash$		Н		##	++	++		-		Н-	++	++	+	-			₩	Ļ
Test   Continue   Co		₩	+	+	$\vdash$	+	+	++-	$\vdash$	₩	Н	+	+	-				H	++	+	++	++	-		$\vdash$	H	+	₩	₩	$\dashv$	_	$\vdash$	H	$\vdash$	+	₩	$\dashv$		-	₩	+
Fig. 3 - Conjunction of Results  Product translating distances of Conjunction (Conjunction Conjunction		₩	+	-		++	+	++	$\vdash$	+	++	+	+	+		Н		H	++	H	++	++	$\blacksquare$		H		++	++	+	+	-		H	++	++	₩	+		-	₩	Ŧ
The companion of internations	Evaluate Rate Impacts	₩	+	-		++	+	++	$\vdash$	+	+	+		$\blacksquare$	+	Н		H	++	H	++	++	$\blacksquare$		H		++	++	+	+	-		H	++	++	₩	+		-	₩	ł
The companion of internations	Tack 0. Evaluation of Passible	₩	+	+	$\vdash$	+	₩	++	$\vdash$	+	$+\!\!+$	+	+	+	+	+H	+		+	H		+	${\mathsf H}$	+	H	+	+	+	+	+	+	$\vdash$	+	+	+	+	+	+	$\vdash$	+	Ŧ
Fig. 10 - Comparation Knowych Richerou and Jamenories coloriferroop programs Richerou Colorifor Colorif		+	+	+	$\vdash$	+	+	++	$\vdash$	${\mathbb H}$	+	+	+	+	+	+	+	H	H	H	H	H	${\mathsf H}$	+	+	+	+	+	$+\!\!+\!\!\!+$	+	+	$\vdash$	+	+	++	+	$\dashv \dashv$	+	+	+	Ŧ
December and sommer region for forming progress	Evaluate Feasibility of Alternatives	+	+	+	$\vdash$	+	+	++	$\vdash$	${\mathbb H}$	+	+	+	+	+	+	+	H	H	H	H	+	${\mathsf H}$	+	+	+	+	+	$+\!\!+\!\!\!+$	+	+	$\vdash$	+	+	++	+	$\dashv \dashv$	+	+	+	Ŧ
December and sommer region for forming progress	Task 10. Comparative Applysis	+	Н			H	Н			Н	H	$\blacksquare$		$\blacksquare$	1			${\sf H}$	+	+	$+\!\!+$	+	${\mathsf H}$	+	+	+	+	+	$+\!\!+\!\!\!+$	+	+	$\vdash$	+	+	++	+	$\dashv \dashv$	+	+	+	Ŧ
Executed Secretarian Memorands    10   1   1   1   1   1   1   1   1   1		+	Н		H	H	H		H	H	H	H	H	$\blacksquare$				${\sf H}$	+	+	$+\!\!+$	+	${\mathsf H}$	+	+	+	+	+	$+\!\!+\!\!\!+$	+	+	$\vdash$	+	+	++	+	$\dashv \dashv$	+	+	+	Ŧ
Seal 12 - Technoles Memoranda		₩	Н	+	H		H	+	H	Н	+	+	+	+	1	Н		H	+	+	╁	╁┼	H		H	H	+	H	+	+	_	$\vdash$	H	++	++	₩	+		$\vdash$	₩	ł
Don't Tech Merco M. Comparation and Assays (a)	pocument discussion of merits/demerits of each	+	+	+	$\vdash$	+	$+\!\!\!+$	++	H	H	+	+	$\blacksquare$	+	Ŧ	H	+	H	$+\!\!+$	+	+	+	Н	+	${\sf H}$	H	+	+	+	+	+	H	+	₩	+	+	$\dashv$	+	H	+	ł
Don't Tech Merco M. Comparation and Assays (a)	Tack 12 Tachnical Mamoranda	₩	+	+	H	+	+	+		₩		$\dashv$	$\dashv$	+	-	H	-	H	+	+	╁	╁┼	H		H	H	+	H	+	+	-	$\vdash$	H	++	++	₩	+		$\vdash$	₩	ł
Control Normal Report Abternative 3  Ond 19 Prilar Report Abternative 3  Ond 19 port Abternative 3  Ond 19 port Abternative 3  Onderstander of Findings  Prilar Report Abternative 3  Abternative 2  Tall 5 Prilar Report Abternative 3  Abternative 3  Abternative 3  Abternative 3  Tall 5 Prilar Report Abternative 4  Tall		₩	+	+	H	++	+	++	$\vdash$	+	+	+	+	+	+	+	_	Н	++	H	++	++	+		H	H	++	+	+	+	+	$\vdash$	H	++	++	+	+	+	+	++	t
Tax 13 - Front Report Atternative 1  Define Report  Processors of Profiles  Find report  Alternative 2  Tax 14 - Front Management and Advansariance  Another Management Anothe		$+\!\!+$	+	$\pm$	H	++	+	++	H	+	++	+	+	+	+	+		H	++	H	+	++	+		H	H	H	+	+	+	-		H	++	++	+	+		+	++	t
Dost report Presentation of friending Final report  Alternative 2  Alternative 2  Alternative 3  Alternative 3  Alternative 3  Alternative 4  Alternative 5  Alternative 5  Alternative 6  Alternative 6  Alternative 7  Alternative 7  Alternative 8  Alternative 8  Alternative 8  Alternative 8  Alternative 9  Alternative 8  Alternative 9  Alternative 9  Alternative 9  Alternative 1  Alternative 2  Alternative 3  Alternative 3  Alternative 3  Alternative 3  Alternative 4  Alternative 2  Alternative 2  Alternative 2  Alternative 2  Alternative 3  Alternative 4  Alternative 3  Alternative 4	Draft Tech Memo #4: Camparative Analysis	₩	+	+	H	++	+	++	$\vdash$	+	+	+	+	+	+	+		H	++	H	++	++	+		H	H	++	+	+	+	+	$\vdash$	H	++	++	+	+	+	+	++	t
Dost report Presentation of friending Final report  Alternative 2  Alternative 2  Alternative 3  Alternative 3  Alternative 3  Alternative 4  Alternative 5  Alternative 5  Alternative 6  Alternative 6  Alternative 7  Alternative 7  Alternative 8  Alternative 8  Alternative 8  Alternative 8  Alternative 9  Alternative 8  Alternative 9  Alternative 9  Alternative 9  Alternative 1  Alternative 2  Alternative 3  Alternative 3  Alternative 3  Alternative 3  Alternative 4  Alternative 2  Alternative 2  Alternative 2  Alternative 2  Alternative 3  Alternative 4  Alternative 3  Alternative 4	Tack 12 Final Papart Alternative 1	₩	+	+	H	+	+	+		₩		$\dashv$	$\dashv$	+	-	H	-	H	+	+	╁	╁┼	H		H	H	+	H	+	+	_	$\vdash$	H	++	++	₩	+		$\vdash$	₩	ł
Presentation of Printings		₩	+	+	H	++	+	++	$\vdash$	+	+	+	+	+	+	+	+	H	++	H		$\vdash$	+		H	H	++	+	+	+	+	$\vdash$	H	++	++	+	+	+	+	++	ł
Neal report  Alternative 2  Alternative 2  Alternative 3  Alternative 3  Alternative 6  Alternative 6  Alternative 6  Alternative 7  Alternative 7  Alternative 7  Alternative 7  Alternative 7  Alternative 8  Alternat		+	H	+	H	H	H	+	$\vdash$	H	H	+	$\dashv$	+	+	+	+	H	+	H	++	Н	Н		H	H	H	H	+	+	-	H	H	H	++	+	+		+	++	t
Alternative 2  Talk 1-Project Management and Administration  Amtigated Coordination Netting  Milestone Coordination Netting  Talk 3-Ownership of Land and Assoc Facilities  Title and Deet Rowew  Process Solution  Quantification of Coss  Contract Receive  Process Solution  Contract Second  Talk 3-Ownership of Land and Assoc Facilities  Talk 3-Ownership of Land and Assoc Facilities  Title and Deet Rowew  Process Solution  Quantification of Coss  Contract Receive  Process Solution  Quantification of Coss  Agreements  Agr		₩	+	+	H	++	+	++	$\vdash$	+	+	+	+	+	+	+	+	H	++	H	++	++	Н		H	H	++	+	+	+	+	$\vdash$	H	++	++	+	+	+	+	++	t
Task 1 - Project Management and Administration  Milestore Coordination Meeting  The and Deep Review  Process Cabustion  Guarification of Crosts  Contract Review  Process Cabustion  Countraction of Crosts  Agreements Review  Process Cabustion  Countraction of Crosts  NO Contract Review  Process Cabustion  Countraction of Crosts  NO Countraction of Crosts  NO Countraction of Crosts  NO Cou	rillal report	+	H	+	H	H	H	+	$\vdash$	H	+	+	$\dashv$	+	+	+	+	H	+	H	++	++	+		H	H	H	H	+	+	-	H	H	H	++	+	+		+	++	t
Task 1 - Project Management and Administration  Milestore Coordination Meeting  The and Deep Review  Process Cabustion  Guarification of Crosts  Contract Review  Process Cabustion  Countraction of Crosts  Agreements Review  Process Cabustion  Countraction of Crosts  NO Contract Review  Process Cabustion  Countraction of Crosts  NO Countraction of Crosts  NO Countraction of Crosts  NO Cou	Altornativo 2	+	H	$\pm$	H	++	H	+	$\vdash$	Ħ	+	$\dashv$	+	+	+	+++	$\pm$	H	+	H	+	+	+	+	H	H	H	H	Ħ	$\pm$	+	H	H	H	+	+	+	$\pm$	+	H	t
Antiquered Contract Decorption Melestroc Contraction Melestroc Con		+	H	$\pm$	H	H	H	+	H	$\dagger \dagger$	+	Ħ	$\dashv$	+	-	H		H	+	H	╁				Н		Н	н	Н				Н	Н	н	Н				#	t
Meletroe Coordination Menting  Tayl 3 - Conversity of Land and Apoc Facilities  The add Review  Process Graduation  Quantification of Costs  Contract Review  Tayl 5 - Water Supply Contracts  Contract Review  Tayl 6 - Construction Costs  Contract Review  Tayl 7 - Contract Review  Tayl 8 - Construction Costs  Contract Review  Tayl 7 - Contract Review  Tayl 8 - Contract Review  Tayl 9 - Contract Review  Tayl		+	H	+	H	H	H	+	$\vdash$	H	H	+	$\dashv$	+	+	+	+	H	+	H	+			-	H		Н	Н	+	-	-			Н	Н	Н	-				٢
Task 3- Ownership of Land and Assoc Facilities  Tile and Deed Review  District and Deed Review		+	H	$\pm$	H	++	H	+	$\vdash$	Ħ	+	+	+	+	+	+++	$\pm$	H	+	H	+	+	$\blacksquare$	+	H	H	H	H	H	$\pm$	+		H	H	H	+	┪	$\pm$	+	╁	t
Trisk and Deed Review	Whiestone coordination Weeting	+	H	+	H	H	Ħ	++	H	Ħ	+	Ħ	+	+	+	+	+	H	++	Ħ	+	++			H	H	++	H	╫	Ħ	$^+$	H	H	tt	$^{++}$	H	Ħ		$\vdash$	${f H}$	t
Trisk and Deed Review	Task 3 - Ownership of Land and Assoc Facilities	+	Ħ	$\top$	H	H	Ħ	+	H	Ħ	$\forall$	$\dashv$	+	$\pm$	t	ttl	$\pm$	tt	Ħ	Ħ	+	tt					Н	Н					Ħ	Ħ	Ħ	Ħ	$\forall$	+	+	Ħ	t
Process Evaluation  Grant A-Construction Contracts  Grant A-Co		+	Ħ	$\pm$	H	tt	Ħ	+		Ħ	+	Ħ	+	+	1	+		Ħ	+	Ħ	+	+		-	H	H	т	т	П	П	_		H	H	+	Ħ	$\top$			H	t
Contract Review  Fross Evaluation  Guartification of Costs  Sassment Review  Determination of Transferability  Percent Review  Determination of Transferability  Process Evaluation  Quantification of Costs  Task 7 - Other Agreements  Agreement Review  Assassment Review  Assassment Review  Process Evaluation  Quantification of Costs  Task 11 - Englishtev Changes  NO Contract Review  Assassment Review  Assassmen		+	Ħ	$\top$	H	H	Ħ	+	H	Ħ	$\forall$	$\dashv$	+	$\pm$	t	ttl	$\pm$	tt	Ħ	Ħ	+	tt	H		Ħ	П	Ħ	H	Ħ	Ħ	+	H	Ħ	Ħ	Ħ	Ħ	$\forall$	+	+	Ħ	t
Task 4 - Construction Contracts  Contract Review  Task 5 - Water Supply Contracts  Contract Review  Task 6 - Easements and Permits  Essement Review  Task 6 - Easement Review  Task 7 - Water Supply Contracts  Task 1 - Legislative Changes  NO centract Standard Review  Task 1 - Legislative Changes  NO centract Standard Reprenents  Task 1 - Legislative Changes  NO centract Standard Reprenents  Task 1 - Legislative Changes  Darit Tech Memo #2: Convensing, Easements and Permits  Task 1 - Tech Memo #2: Convensing, Easements and Permits  Task 1 - Tech Memo #2: Convensing, Easements and Permits  Task 1 - Tech Memo #2: Convensing, Easements and Permits  Task 1 - Tech Memo #2: Convensing, Easements and Permits  Task 1 - Tech Memo #2: Convensing, Easements and Permits  Task 1 - Tech Memo #2: Convensing, Easements and Permits  Task 1 - Tech Memo #2: Convensing, Easements and Permits  Task 1 - Tech Memo #2: Convensing, Easements and Permits  Task 1 - Tech Memo #2: Convensing, Easements and Permits  Task 1 - Tech Memo #2: Convensing, Easements and Permits  Task 1 - Tech Memo #2: Convensing, Easements and Permits  Task 1 - Tech Memo #2: Convensing, Easements and Permits  Task 1 - Tech Memo #2: Convensing, Easements and Permits  Task 1 - Tech Memo #2: Convensing, Easements and Permits  Task 1 - Tech Memo #2: Convensing, Easements and Permits  Task 1 - Tech Memo #2: Convensing, Easements and Permits  Task 1 - Tech Memo #2: Convensing, Easements and Permits  Task 1 - Tech Memo #2: Convensing, Easements and Permi		+	Ħ	$\top$	H	Ħ	Ħ	11	Ħ	Ħ		Ħ	$\blacksquare$	++	+	+++		H	+	Ħ	11		Н		Ħ	Ħ	П	П	П	H		H	H	tt	Ħ	Ħ	Ħ		Ħ	Ħ	t
Contract Review		+	Ħ	$\top$	H	Ħ	Ħ	11	ht	Ħ	+	$\forall$	+	$\pm$	+			H	+	Ħ	11				H	H	Ħ	Ħ	Ħ	T		H	H	tt	Ħ	Ħ	$\exists \exists$			Ħ	t
Contract Review	Task 4 - Construction Contracts	T				Ħ		11		Ħ				11							TT						ш	П	Ħ					Ħ		Ħ				Ħ	t
Task 5 - Water Supply Contracts  Contract Review  Process Fealuation  Goantfriction of Costs  Fask 6 - Easements and Permits  Easement Review  Determination of Transferability  Permit Review  Process Evaluation  Goantfriction of Costs  Task 7 - Other Agreements  Agreement Review  Process Evaluation  Goantfriction of Costs  Task 11 - Legislative Changes  NO Century Code Review  Assessment of Legislative Changes  NO Century Code Review  Assessment of Legislative Changes  Task 13 - Fransi Report Alternative 2  Dorft Teh Memon III: Contracts and Agreements  Dorft Teh Memon III: Contract		T				Ħ		11		Ħ				11							TT				H	П	П	Ħ	Ħ					Ħ		Ħ				Ħ	t
Contract Review Process Pollutation Opametrication of Costs  Task 6 - Easements and Permits Easement Review Determination of Transferability Permit Review Determination of Transferability Permit Review Determination of Standard Review Determination of Standard Review Process Pollutation Quantification of Costs  Task 7 - Chier Agreements Agreements Agreement Review Agreement Agreem		11	$\Box$				Ħ			Ħ		T		11				Ħ	11	Ħ					П		Ħ	Ħ	Ħ	Ħ					Ħ	Ħ				Ħ	t
Contract Review Process Pollutation Opametrication of Costs  Task 6 - Easements and Permits Easement Review Determination of Transferability Permit Review Determination of Transferability Permit Review Determination of Standard Review Determination of Standard Review Process Pollutation Quantification of Costs  Task 7 - Chier Agreements Agreements Agreement Review Agreement Agreem	Task 5 - Water Supply Contracts	T				Ħ		11		Ħ				11							TT						ш	П	Ħ					Ħ		Ħ				Ħ	t
Process Evaluation  Quantification of Costs		11	$\Box$				Ħ			Ħ		T		11				Ħ	11	Ħ				т	Т	П	П	Ħ	Ħ	Ħ					Ħ	Ħ				Ħ	t
Task 6 - Easements and Permits  Easement Review  Determination of Transferability  Permit Review  Process Evaluation  Quantification of Costs  Agreement Review  Agreement Review  Process Evaluation  Quantification of Costs  Agreement Review  Process Evaluation  Process Evaluation  Quantification of Costs  Agreement Review  Process Evaluation  Process Evaluation  Quantification of Costs  Agreement Review  Process Evaluation  Process Evaluation  Process Evaluation  Agreement Review  Process Evaluation  Agreement Review  Process Evaluation  Process Evaluation  Agreement Review  Agreement Revie	Process Evaluation	$\mathbf{T}$					Ħ																													Ħ					Î
Easement Review  Determination of Transferability  Quantification of Costs  Agreement Review  Process Evaluation  Quantification of Costs  Agreement Review		T	П	T		ΠŢ	T	$\top \top$	ΠŤ	T	Ħ		$\Box$	$\top$	T	Ш	T	Ħ	TT	П	TŤ	ΠŤ	П		П	П		Ħ	TT	$\top$		П	П	Ħ	Ħ	Ħ				$\sqcap$	T
Easement Review  Determination of Transferability  Quantification of Costs  Agreement Review  Process Evaluation  Quantification of Costs  Agreement Review		$\mathbf{T}^{\dagger}$	П		П	Ħ	Ħ	$\top \!\!\!\! \top$	П	Ħ	T	T	Ħ	77	ı		T	П	$\top \!\!\!\! \top$	Ħ	$\top \top$	Ħ		ı	П	П	П	Ħ	Ħ			П	П	П	Ħ	Ħ	$\top$			П	Ī
Easement Review  Determination of Transferability  Quantification of Costs  Agreement Review  Process Evaluation  Quantification of Costs  Agreement Review	Task 6 - Easements and Permits	$\Pi^{\dagger}$	Ħ			ΙŢ	$\prod$	$\perp \! \! \! \! \! \! \! \! \! \! \! \! \! \! \! \! \! \! \!$	$\Box \dagger$	$\Pi^{\dagger}$	ŢŤ	Jİ	J	∄		$\Box \Box$			ΙŢ	IT	ŢΤ	ΙŢ												$\Box \dagger$	ΙŢ	17	丌			П	Ĵ
Permit Review  Process Evaluation  Quantification of Costs  Agreements  Agreement Review  Process Evaluation  Quantification of Costs  Agreement Review  Agreement Re		$\prod$	$\prod$				$\prod$	$\prod$	$\Box \uparrow$	$\prod$	J	JI	J	T		$\Pi$		$\prod$	$\prod$		$\prod$					$\prod$	П	П	$\prod$	П				$\prod$	$\prod$	$\prod$	JI			П	Ĵ
Process Evaluation  Quantification of Costs  Agreements  Agreements  Agreement Review  Process Evaluation  Quantification of Costs  Agreement Review  Agreem	Determination of Transferability	$\Pi^{\dagger}$	Ħ			ΙŢ	$\prod$	$\perp \! \! \! \! \! \! \! \! \! \! \! \! \! \! \! \! \! \! \!$	$\Box \dagger$	$\Pi^{\dagger}$	ŢŤ	Jİ	J	∄		$\Box \Box$			ΙŢ	IT	ŢΤ	ΙŢ					ΙŢ	$\Pi^{\dagger}$	Ħ	]				$\Box \dagger$	ΙŢ	17	丌			П	Ĵ
Quanitification of Costs	Permit Review	$\mathbf{II}$	$\prod$	П						$\prod$	IJ	Jĺ	T	I	Ι	Ш				$\prod$	ΙĪ				Ш			П	$\prod$	ፗ			П			$\mathbf{I}^{\dagger}$	T			П	Ĵ
Task 7 - Other Agreements  Agreement Review  Agreement Review  Agreement Review  Changes  Changes  Changes  Changes  Changes  NO Certury Code Review  Assessment of Legislative Changes  NO Certury Code Review  Changes  NO Certury Code Review  Changes  No Certury Code Review  No Certury	Process Evaluation		IJĬ			Ш	Ш		IJĪ	LΤ	ŢŢ	JĪ	JĪ	ΔT			$\prod$	LT	Ш	Ш	Ш	Ш	Ш	Ш	Ш	IJĪ	$oldsymbol{L}^{oldsymbol{L}}$					Ш	Ш	$\prod$	ΔT	ΔŢ	┚			IJŢ	ſ
Agreement Review  Process Evaluation  Quantification of Costs  I I I I I I I I I I I I I I I I I I I	Quanitification of Costs	П	П	$oldsymbol{\mathbb{I}}$	Ш	П	П	Ш	ഥ	П	I	Ⅱ	П	П	Ι		$ lab{T}$	П	П	П	П	П	Ш		Ш	П	П	П	П				П	П	П	П		$\mathbb{I}$	Т	Ш	ſ
Agreement Review  Process Evaluation  Quantification of Costs  I I I I I I I I I I I I I I I I I I I		Ш	IJ		Ц	Ш	П	Ш	Ш	П	Д			$oldsymbol{oldsymbol{oldsymbol{\square}}}$		Ш	$oldsymbol{ol}}}}}}}}}}}}}}$	П	Ш	П		Ш	Ш	Ш	Ш	Ш	Ш	П	Ш	П	╧	Ш	Ш	Ш	Ш	Ш		$oldsymbol{ol}}}}}}}}}}}}}}$	Ш	Ш	ſ
Process Evaluation  Quantification of Costs	Task 7 - Other Agreements	Ш	П		Ш	Ш	$\prod$	Ш	Ш	Ш	$\coprod$			$\prod$		Ш	ot	Ш	$\prod$	$\prod$	Ш	Ш	Щ	$\Box$	Ш	$\coprod$	Ш	Ш	Ш	⅃Ӏ		Щ	Щ	Ш	Ш	Ш	$\Box$	ot		Щ	ĺ
Quanitification of Costs	Agreement Review	Ш	IJ	$oldsymbol{ol}}}}}}}}}}}}}}}}}}}}}$	Ц	Ш	П	Ш	பி	LΙ	ДĬ	$oldsymbol{ol}}}}}}}}}}}}}}}}$	$oldsymbol{ol}oldsymbol{oldsymbol{oldsymbol{oldsymbol{oldsymbol{oldsymbol{ol}}}}}}}}}}}}}}}$	ШĪ		Ш	$oxed{\Box}$	Ш	$\prod$	П	$oldsymbol{oldsymbol{oldsymbol{oldsymbol{I}}}$	Ш						Ц	Ш	Ш	Ţ	Ш	Ш	Щ	П	ЦĪ	Ш	$oldsymbol{ol}}}}}}}}}}}}}}}}$	Ш	Ш	ĺ
Task 11 - Legislative Changes    1		Ш	П		Ш	Ш	$\prod$	Ш	Ш	Ш	$\coprod$			$\prod$		Ш	ot	Ш	$\prod$	$\prod$	Ш	Ш	Щ			Ш	Щ	Ш	Ш	⅃Ӏ		Щ	Щ	Ш	Ш	Ш	$\Box$	ot		Щ	ĺ
ND Century Code Review  Assessment of Legislative Changes  Assessment of Legislative C	Quanitificaton of Costs	Ш	П		Щ	Щ	П	ЦГ	Щ	Ш	Щ	Д	Ш	Ш		Щ		Ш	$\prod$	Ц	Ш	Щ	Ш				Ш	Ш	Ш	Д		Щ	Щ	Щ	Ш	Ш	Ш			Щ	ĺ
ND Century Code Review  Assessment of Legislative Changes  Assessment of Legislative C		Ш	Ц	Ţ	Щ	Щ	Ц	Ш	ЦĹ	Ш	Щ	Д	Ш	ДĬ	Ţ	Щ	$oxedsymbol{oxedsymbol{\square}}$	Щ	$\prod$	Щ	Ш	Ш	Ш		Щ	Щ		Ш	Ш	Д		Щ	Щ	Щ	Ш	Ш	IJĬ		Щ	Щ	ĺ
Assessment of Legislative Changes	Task 11 - Legislative Changes	Ш	Ш		Ш	Щ	Ш		Ш	Ш	Ц	Щ	Ш	Ш		Ш		Ш	Ш	Ш	Ш	Ш	Ш		Ш	Ш	Ш	Ш	Ш	Ш		Ш	Ш	Ш	Ш	Ш	Ш			Щ	1
Task 12 - Technical Memoranda  Draft Tech Memo #1: Contracts and Agreements  Draft Tech Memo #2: Ownership, Easements, and Permits  Draft Tech Memo #2: Ownership, Easements, and Permits  Draft Tech Memo #2: Ownership, Easements, and Permits  Draft Tech Memo #3: Ownership, Easements, and Permits  Draft Tech Memo #4: Ownership, Easements, and Permits  Draft Final Report Alternative 2  Draft Final Report Alternative 2  Draft Final Report Of Findings	ND Century Code Review	Ш	Щ	Ш	Ш	Щ	Ш		Ш	Ш	Ш	Щ		Ш		$\coprod$		Ш	Ш	Ш	Ш	Ш	Ш		Ш	Ш	Ш	Ш				Ш	Ш	Ш	Ш	Ш	Ш			Ш	ļ
Draft Tech Memo #1: Contracts and Agreements  Draft Tech Memo #2: Ownership, Easements, and Permits  Draft Final Report Alternative 2  Draft Final Report  Draft Final Repo	Assessment of Legislative Changes	Ш	Ш	Ш	Ш	Щ	$\prod$	$\bot \bot$	Щ	Ш	Ц	Ш	Ш	Щ		Ш		Ш	$\coprod$	Ш	Ш	Ш	Щ		Ш	Ш	Ш	Ш		Ш		Ш	Щ	Ш	Ш	Ш	Ш	Щ		Щ	ļ
Draft Tech Memo #1: Contracts and Agreements  Draft Tech Memo #2: Ownership, Easements, and Permits  Draft Final Report Alternative 2  Draft Final Report  Draft Final Repo		Ш	Ш	Ш	Ш	Щ	Ш	$\perp \! \! \perp$	Ш	Ш	Ш	Ш		Ш		Ш		Ш	Ш	Ш	Ш	Ш	Ш		Ш	Ш	Ш	Ш				Ш	Ш	Ш	Ш	Ш				Ш	1
Draft Tech Memo #2: Ownership, Easements, and Permits	Task 12 - Technical Memoranda	Ш	П		Щ	Щ	П	ЦГ	Щ	Ш	Щ	Ш	Ш	Ш		Щ		Ш	$\prod$	Ц	Ш	Щ	Ш		Щ	Щ	Щ	Ш	Ц	Д		Щ	Щ	Щ	Ш	Ш	Ш			Щ	Į
Task 13 - Final Report Alternative 2  Draft Final Report  Presentation of Findings		Ш	Ш	Ш	Ш	Щ	$\prod$	$\bot \bot$	Щ	Ш	Ц	Ш	Ш	Щ		Ш		Ш	$\coprod$	Ш	Ш	Ш	Щ		Ш	Ш	Ш			ot		Ш	Щ	Ш	Ш	Ш	Ш	Щ		Щ	ļ
Draft Final Report       Image: Control of Findings       Image:	Draft Tech Memo #2: Ownership, Easements, and Permits	Ш	Ш	Ш	Ш	Щ	$\prod$	$\bot \bot$	Щ	Ш	Ц	ot	ot	Ш		Ш	$\perp$	Ш	Ш	Ш	Ш	Ш	Ш		Ш	$\coprod$	Ш	Ш	Ш	ot		Ш	Ш	Щ	Ш	Ш	Ш	$\perp$	Ш	Щ	ļ
Draft Final Report       Image: Control of Findings       Image:		Ш	Ш		Ш	Щ	Ш		Ш	Ш	Ц	Щ	Ш	Ш		Ш		Ш	Ш	Ш	Ш	Ш	Ш		Ш	Ш	Ш	Ш	Ш	Ш		Ш	Ш	Ш	Ш	Ш	Ш			Щ	1
Presentation of Findings	Task 13 - Final Report Alternative 2	Ш	Щ	Ш	Ш	Щ	Ш		Ш	Ш	Ш	Щ		Ш		$\coprod$		Ш	Ш	Ш	Ш	Ш	Ш		Ш	Ш	Ш	Ш	Ш	Ш		Ш	Ш	Ш	Ш	Ш	Ш	Ш		Ш	Ţ
		Ш	Ш	Ш	Ш	Щ	$\prod$	$\bot \bot$	Щ	Ш	Ц	Ш	Ш	Щ		Ш		Ш	$\coprod$	Ш	Ш	Ш	Щ		Ш	Ш	Ш	Ш	Ш	ot		Ш	Щ	Ш	Ш	Ш				Щ	ļ
Final Report		Ш	Ш	Ш	Ш	Щ	Ш	$\perp \! \! \perp$	Ш	Ш	Ш	Ш		Ш		Ш		Ш	Ш	Ш	Ш	Ш	Ш		Ш	Ш	Ш	Ш	Ш	Ш		Ш	Ш	Ш	Ш	Ш					ļ
	Final Report	Ш	Ш	Ш	Ш	Ш	Ш		Ш	Ш	Ш	Ш	Ш	Ш	┸	Ш	┙	Ш		Ш		Ш	Щ		Ш	Ш	Ш	Ш	Ш	Ш	ᆚ	Ш	Ш	Ш	Ш	Ш	Ш		Ш	Ш	J

### APPENDIX I



March 14, 2019

Garland Erbele State Engineer & Secretary ND State Water Commission 900 E Blvd Ave, Dept 770 Bismarck, ND 58505

GARRISON DIVERSION
CONSERVANCY DISTRICT
P.O. BOX 140
CARRINGTON, N.D. 58421
(701) 652-3194
FAX (701) 652-3195
gdcd@gdcd.org
www.garrisondiversion.org

Dear Garland:

As you know, Garrison Diversion Conservancy District (Garrison Diversion) is moving forward with planning and construction of the Red River Valley Water Supply Project (RRVWSP). Garrison Diversion is able to access the final \$13 million appropriated by the 2017-2019 legislature in HB1020 once we can meet the objectives identified therein, one of which is that a water source is secured. As you know from many presentations and meetings with your office, Garrison Diversion plans to use water from the Missouri River, appropriated approximately six miles south of the City of Washburn, McLean County, North Dakota; NE ¼, in Section 5, Township 143N, Range 81E.

Garrison Diversion hereby requests 120,000 acre-feet of water from the Missouri River using State Water Permit Number 1416A. Permit 1416 was originally held by the Bureau of Reclamation for the purposes of the Garrison Diversion Unit. That permit was split to allow the State of North Dakota to hold a portion of that Permit through Permit Number 1416A for project purposes. The RRVWSP is one of the purposes for which that water right was being held by the State of North Dakota. Garrison Diversion is hereby requesting approval by the State Water Commission, pursuant to its authority found in North Dakota Century Code 61-02-03, for a split of that permit and assignment of 120,000 acre-feet to Garrison Diversion for the RRVWSP intended for MR&I use. Alternatively, the State Engineer could assign the permit to Garrison Diversion pursuant to Administrative Code 89-03-02-08. Either way, once the permit is allocated to Garrison Diversion, it is anticipated that Garrison Diversion will formally request a change in the point of diversion to reflect the precise diversion point being contemplated for the RRVWSP.

Garrison Diversion would appreciate having this request considered at the April 9, 2019, State Water Commission meeting. We would like to be in a position to confirm as many HB1020 factors as possible during this legislative session, so your cooperation on bringing this forward at the upcoming meeting would be greatly appreciated.

Sincerely,

Duane DeKrey
Manager

DD/las



### North Dakota State Water Commission

900 EAST BOULEVARD AVENUE, DEPT 770 • BISMARCK, NORTH DAKOTA 58505-0850 (701) 328-2750 • TTY 1-800-366-6888 or 711 • FAX (701) 328-3696 • http://swc.nd.gov

Sould chal

**MEMORANDUM** 

TO:

Governor Doug Burgum

Members of the State Water Commission

FROM:

Garland Erbele P.E., Chief Engineer – Secretary

SUBJECT:

Devils Lake Update

DATE:

March 19, 2019

### Hydrologic Update

The March 19<sup>th</sup> Devils Lake water surface elevation is 1448.3 feet. This elevation is approximately 1.4 feet below the lake level one year ago. Winter precipitation has been well above average and the Devils Lake Basin is no longer classified in any drought category.

The most recent Devils Lake probabilistic pool forecast was released on March 7<sup>th</sup> and forecasted a 50 percent chance of a lake rise of 1.5 feet and a 10 percent chance of a lake rise of 2.4 feet. Potential lake levels provided in the National Weather Service probabilistic outlook for the period of March 4, 2019 to September 30, 2019 are provided in the table below. The lake rise and related increase in lake area are also included for reference.

Lake Rise Probability	90%	50%	10%
Lake Elevation (feet)	1449.2	1449.8	1450.7
Feet of lake rise	0.9	1.5	2.4
Lake Area Increase (acres)	7,300	12,500	20,700

### Devils Lake Outlet Management Advisory Committee

As of March 19<sup>th</sup>, a meeting date for the Devils Lake Outlet Management Advisory Committee has not yet been finalized. This committee consists of seventeen stakeholders and provides outlet operation recommendations to the Governor and State Water Commission.

For the past several operating seasons, the committee has recommended full capacity discharge of both Devils Lake Outlets within their specified limitations on downstream water quality and quantity down to a lake elevation of 1448.0 feet. If that elevation were reached, the committee's intent was to re-convene to further discuss future operation. The minimum intake elevation is 1445 ft for the West Outlet and 1446 ft for the East Outlet. If the spring lake rise is on the lower side of the probabilistic forecast, and the outlets are operated similar to recent years, an elevation of 1448.0 feet could be achieved sometime during the 2019 operating season.

GE:JK:TD:ph/416-10



### North Dakota State Water Commission

900 EAST BOULEVARD AVENUE, DEPT 770 • (701) 328-2750 • TTY 1-800-366-6888 or 711

BISMARCK, NORTH DAKOTA 58505-0850

• FAX (701) 328-3696

• http://swc.nd.gov

### **MEMORANDUM**

TO:

**Governor Doug Burgum** 

Members of the State Water Commission

FROM:

Garland Erbele, P.E., Chief Engineer-Secretary

SUBJECT:


Missouri River Update

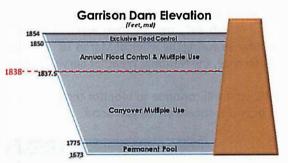
DATE:

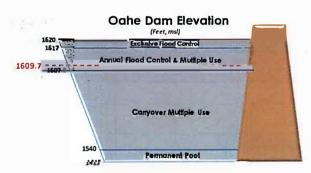
March 25, 2019

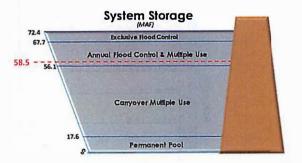
### System/Reservoir Status

Reservoir elevations and system volume as of March 25<sup>th</sup> are presented in the schematics below and identified by the red lines. System storage is presented in million acre-feet (MAF). Historical data for the system is provided in a table on the following page.









44	Legend
Current Value	

Table 1: Reservoir System Historical Data

	Reserv	Total System		
	Fort Peck	Garrison	Oahe	Storage (MAF)
March 25 <sup>th</sup> , 2019	2,236.0	1,838.0	1,609.7	58.5
One-Year Ago	2,234.5	1,837.6	1,608.3	57.2
End of January				
Average	2,228.2	1,832.8	1,603.3	54.8
Record High (elevation [year])	2,246.2 [1979]	1,847.7 [1972]	1,617.9 [1997]	64.6 [1997]
Record Low (elevation [year])	2,197.5 [2007]	1,807.6 [2008]	1,574.4 [2005]	35.6 [2005]

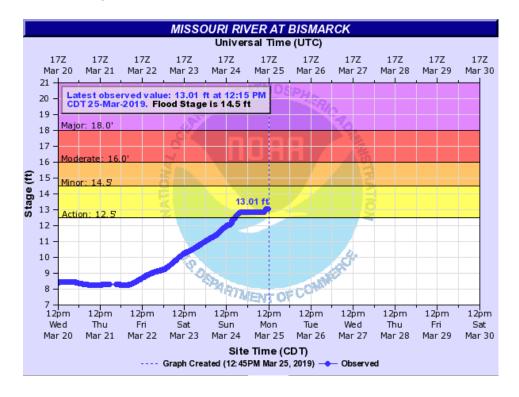
### **Runoff and Reservoir Forecasts**

Garrison Dam releases have been reduced to 13,600 cfs and are forecasted to remain around 13,000 cfs for the coming weeks. The March runoff forecast predicts runoff above Sioux City for this year to be 28.4 MAF or 112 percent of average. Inflows into Lake Sakakawea will continue to rise during the coming weeks as snowpack in the upper basin melts; however, the reservoir is not anticipated to exceed the Annual Flood Control & Multiple Use Zone.

### Ice-Affected Flow on the Garrison Reach

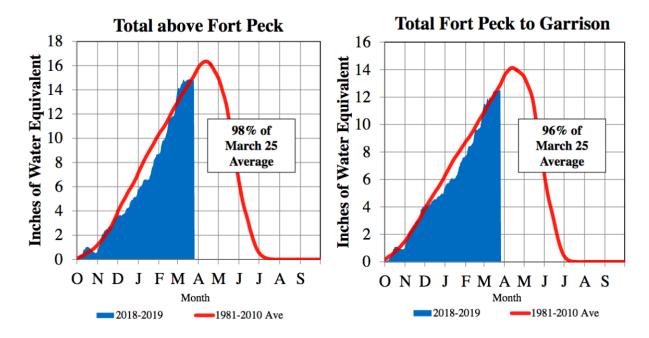
As of March 25<sup>th</sup>, the Missouri River in Bismarck/Mandan remains ice-covered. High discharge from tributaries during the week of March 18<sup>th</sup> resulted in the Missouri River gage reaching a stage of 13.0'. As a reference, the National Weather Service defines "Action Stage" at the Bismarck gage as 12.5'.

SWC staff will continue to monitor the river closely during the coming weeks in order to be as proactive as possible, should an ice jam occur.



### **Mountain Snowpack**

The Missouri River snowpack, as of March 25<sup>th</sup>, is below average. As shown in the figures below, the snowpack in the "Above Fort Peck" reach is 98 percent of average and the "Fort Peck to Garrison Reach" (including the Yellowstone River basin) is 96 percent of average. The mountain snowpack normally peaks around April 15<sup>th</sup>. SWC staff will continue to monitor the mountain snowpack in preparation for the spring runoff.



### Missouri River Recovery Implementation Committee (MRRIC)

Section 5018 of the 2007 Water Resources Development Act (WRDA) authorized the Missouri River Recovery Implementation Committee (MRRIC). The Committee is to make recommendations and provide guidance on activities of the Missouri River Recovery Program (MRRP). MRRIC has nearly 70 members representing local, state, tribal, and federal interests throughout the Missouri River Basin. The representatives for the State of ND on MRRIC are John Paczkowski (primary) and Jesse Kist (alternate).

A Joint Work Group meeting will be held in Nebraska City on April 17-18 for MRRIC members and members of the Bird, Fish, and Human Considerations Work Groups to work on developing recommendations for MRRIC to send to the Corps of Engineers and the Fish and Wildlife Service regarding the Missouri River Recovery Program (MRRP). John Paczkowski is a member of the Bird Work Group, and Jesse Kist is a member of the Bird, Fish, and Human Considerations Work Groups.

Missouri River Update Memo Page 4 March 25, 2019

### **Emergent Sandbar Habitat Construction**

Emergent Sandbar Habitat in the Missouri River remains a primary habitat metric for the Corps of Engineers to achieve compliance with the Endangered Species Act regarding the threatened piping plover and the endangered least tern. There are no near-term plans for an emergent sandbar habitat (ESH) construction project in the Garrison Reach, as habitat is currently well above the target acreage.

The Corps is currently performing a geomorphology study on the Garrison Reach in order to better understand the dynamics of ESH and to improve their ability to model and forecast ESH acreage.

### **Water Supply Rule**

In October, SWC staff became aware that the Corps decided to delay finalizing the Water Supply Rule until August 2019 to allow time to consult with states and tribes. The proposed rule attempts to define how the Corps would require users to enter into storage contracts and be charged for the use of water from Corps' reservoirs for domestic, municipal, and industrial purposes.

The state has previously submitted comments to the Corps that emphasize that the proposed rule is fundamentally flawed due to the Corps' differing interpretation of state versus federal jurisdictions with respect to water appropriation and western water law, and its interpretation of the 1944 Flood Control Act. The proposed rule does not recognize states' rights to allocate water, and it interferes with states' sovereign rights. Language within the proposed rule is also cause for concern relative to the proposed use of Lake Ashtabula as a re-regulation reservoir for the Red River Valley Water Supply Project.

### **Garrison Reach Cumulative Effects of Bank Stabilization**

The Corps of Engineers will be surveying and assessing the Garrison Reach this spring to quantify the amount of bank stabilization that exists along the river. These activities are anticipated to begin the end of April. The information gathered will be used to assist the Corps in better understanding the cumulative effects that bank stabilization has on river dynamics. SWC staff will be in communications with the Corps during this effort and will likely join Corps staff for select portions of the survey to provide a local perspective.

GE:JGK:ph/1392



## North Dakota State Water Commission

900 EAST BOULEVARD AVENUE, DEPT 770 • BISMARCK, NORTH DAKOTA 58505-0850 (701) 328 2750 TTY 1-800-366-6888 or 711 • FAX (701) 328 3696 • http://swc.nd.gov

### **MEMORANDUM**

TO:

Governor Doug Burgum

Members of the State Water Commission

FROM:

Garland Erbele, P.E., Chief Engineer-Secretary

**SUBJECT:** 

Souris River Update

DATE:

March 26, 2019

### Mouse River Enhanced Flood Protection Project (MREFPP)

The Souris River Joint Board (SRJB) sponsored Mouse River Enhanced Flood Protection Project (MREFPP) is a basin wide project looking to reduce flood risk in the Mouse River Basin within North Dakota.

In Minot, work continues on the Broadway Pump Station and Perkett Ditch Pump Station. Nearly all of the levee fill in phases MI-2 and MI-3 has been placed with the exception of a few tie-in areas. Landscaping in phases MI-2 and MI-3 has taken place, and the western portion of the project is mostly complete. Engineers with the project have also submitted 90-percent designs for the west tieback levee to the U.S. Army Corps of Engineers (Corps) and are looking to submit 50-percent designs for the Maple Diversion to the Corps in mid-July.

Final design for the levee in the City of Burlington has been submitted to the Corps for final approval along with a Section 408-permit application. These submittals are also concurrent with the Colton Avenue Bridge project (i.e. Burlington bridge).

#### **Integrated Feasibility Study**

The Integrated Feasibility Study with the Corps is being conducted to determine if the federal government has interest in the MREFPP. It was expected that the final report, the Chief's Report, would be signed by the end of February. The draft version of the Chief's Report, which was reviewed by commission staff, showed federal interest in the Maple Diversion and its north levee, along with a tieback levee on the west side of Minot. Due to the federal government shutdown, the Corps resubmitted the draft report to federal agencies for another extended comment period. It is expected that the report will be signed after this comment period closes. After the report is signed, the components of the project that warranted federal interest can be authorized in any federal congressional legislation.

### Plan of Study

The International Joint Commission's (IJC) Plan of Study will review and update the operating agreements for Rafferty, Grant Devine (formerly known as Alameda), Boundary, and Darling Dams. It is anticipated that the study will be complete in 2020. An appointed Study Board, which oversees the study, has begun work on some of the tasks detailed in their work plan. Currently, the study is

Souris River Update Memo Page 2 March 26, 2019

moving from the creation of tools and modelling platform phases towards the plan formulation and alternative development phases.

The Study Board conducted a workshop in mid-March with the IJC's Public Advisory Group (PAG) and the Study Board's Resource and Agency Advisory Group (RAAG). The workshop displayed the performance indicators that were developed for the study, and each group provided input on the performance indicators. Performance indicators relate interests on the river to stage or flow, so the study can identify impacts due to alternative operating plans. The Study Board also inquired what alternative operating plans each advisory group would be interested in seeing as a potential alternative. The Study Board plans on running these alternatives to determine their feasibility in the coming months.

The Study Board has also been working to develop a First Nations, Metis and Tribes Advisory Group. U.S. members of the Study Board along with water commission staff met with the Tribal Historic Preservation Officers from Standing Rock, Three Affiliated Tribes, Spirit Lake, and Turtle Mountain Band of Chippewa to discuss the study and determine if the tribes had any interest in contributing to the study. After the meeting it was determined that the North Dakota tribes are interested, and future meetings are currently being planned.

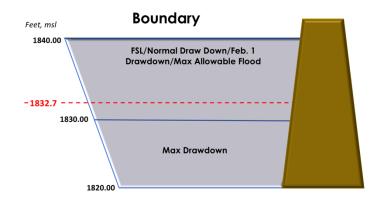
The Study Board is in its approval process of the study's hydrometeorlogical network report. The report identifies the gaps in the hydrometeorlogical network and identifies improvements that will help to facilitate water resource management decision-making within the basin. The identified improvements include six real-time precipitation gages, three of which are in North Dakota, and eight real-time stream gages, three of which are in North Dakota. The U.S. Army Corps of Engineers (St. Paul District) is interested in presenting the findings of the hydrometeorlogical network report at the State Water Commission meeting in June.

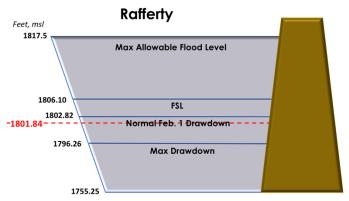
### **System/Reservoir Status Above Minot**

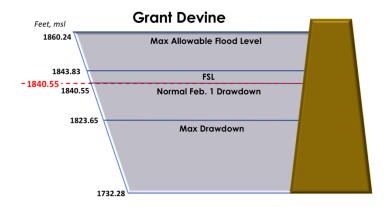
### **Total System**

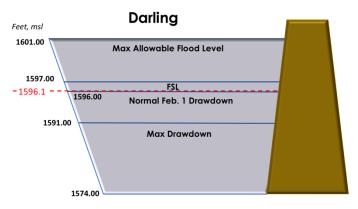
System volume on March 19 in the four reservoirs above Minot was approximately 523,000 acrefeet, with an available flood storage volume of nearly 522,000 acre-ft. The normal end of February storage (for flood and non-flood years) is approximately 540,000 acre-ft.

Souris River Update Memo Page 3 March 26, 2019









GE:CK:ph/1974/2122



## North Dakota State Water Commission

900 EAST BOULEVARD AVENUE, DEPT 770 • BISMARCK, NORTH DAKOTA 58505-0850 (701) 328-2750 • TTY 1-800-366-6888 or 711 • FAX (701) 328-3696 • http://swc.nd.gov

Doulal Ctal

### MEMORANDUM

TO:

Governor Doug Burgum

Members of the State Water Commission

FROM:

Garland Erbele, P.E., Chief Engineer-Secretary

**SUBJECT:** 

NAWS – Project Update

DATE:

March 22, 2019

### Manitoba & Missouri Lawsuit

Summary judgement was granted to North Dakota on August 10, 2017. Both plaintiffs filed appeals in October, and initial filings were due November 27, 2017. The court issued a briefing schedule January 3, 2018 with appellant's briefs due February 12, 2018, appellee's briefs due March 14, 2018, and appellant's reply briefs due March 28, 2018. A joint motion was filed and approved by the court to hold the case in abeyance for 90 days to allow settlement negotiations between appellant Manitoba and the appellees. Another joint motion was filed and approved by the Court to extend the abeyance further to allow further discussions. A joint motion by North Dakota, Department of Interior, and Province of Manitoba moving to dismiss Manitoba's appeal was filed June 22, 2018 and granted by the Circuit Court the following week. The State of Missouri continued their appeal of the Court's decision briefing only on the issue of their standing in the case. Oral arguments were held November 8, 2018 in the District of Columbia Circuit Court of Appeals. A ruling is expected spring/summer of 2019.

### Biota Water Treatment Plant Design

A value planning workshop was held July 30, 2018 through August 2, 2018 for this project. The 30 percent design kickoff workshop was held October 3, 2018 through October 5, 2018. An internal 30 percent design review was held the week of March 18, 2019. A value engineering workshop will be required for the project and is tentatively scheduled for the first week of June 2019. The project should be ready to bid early next year.

### NAWS Contract 7-1B – Minot WTP Phase II Improvements

NAWS Contract 7-1B was awarded by the State Water Commission at its February 8, 2018 meeting to PKG Contracting and generally consists of construction of a new primary treatment building at the Minot water treatment facility to replace the aging softening basins, chemical storage and feed systems, a new laboratory, break room, and IT facilities. All contract documents have been executed, and the notice to proceed was signed March 21, 2018. A preconstruction conference was held that same day in Minot. Work on this project is currently underway. The substantial completion date for this contract is December 20, 2019.

NAWS – Project Update Page 2 March 22, 2019

### NAWS Contract 2-2A-2 - 19th Ave Vault Relocation

NAWS Contract 2-2A-2 was awarded to PKG Contracting, Inc. in the amount of \$515,695. Work performed under this contract was substantially complete in November. Final reclamation work will be in the spring.

### NAWS Contract 2-4A – Renville Corner to Westhope

This contract will involve roughly 16 miles of pipe and related appurtenances to extend the potable distribution system from the corner of US Highway 83 and State Highway 5 to south of Westhope. Bids were opened for this contract February 28, 2019. Six bids were received, and Kemper Construction of Minot, North Dakota was the low bidder at \$4,274,260.50. Five of the six bids were lower than the engineer's estimate as the current bidding environment is very beneficial to the project. The contract was awarded to Kemper March 21, 2019. The substantial completion date is October 31, 2019, and the final completion date is June 1, 2020.

### NAWS Contract 2-3C – Lansford to Renville Corner

Final contract documents are currently out for final review. No bid date has been set as of this time but is anticipated for May or June. This contract will involve roughly 18 miles of pipe and related appurtenances to extend the potable distribution system north of Minot near Lansford to tie into the existing pipeline along highway 5. This will complete the 'looped' nature of the distribution pipeline greatly expanding our hydraulic capacity and flexibility to serve our customers as well as adding redundancy to the system.

### NAWS Contract 6-1A – Intake Modifications to Snake Creek Pumping Plant

The design kickoff meeting for Contract 6-1A was held October 3-5 in Denver. Anticipated design costs are roughly \$2 million with a timeframe of approximately one year. This facility will have to come on line coincident with the completion and commissioning of the Biota Water Treatment Plant.

### Remaining project components

Preliminary design has begun for the two remaining pipeline contracts to Bottineau. Design has also been initiated for numerous other critical project components necessary to deliver water to Bottineau and deliver water from Lake Sakakawea to Minot.



# North Dakota State Water Commission

900 EAST BOULEVARD AVENUE, DEPT 770 • BISMARCK, NORTH DAKOTA 58505-0850 (701) 328-2750 • TTY 1-800-366-6888 or 711 • FAX (701) 328-3696 • http://swc.nd.gov

Saular Clash

### MEMORANDUM

TO:

Governor Doug Burgum

Members of the State Water Commission

FROM:

Garland Erbele, P.E., Chief Engineer - Secretary

SUBJECT:

SWPP - Project Update

DATE:

March 21, 2019

# Oliver, Mercer, North Dunn (OMND) Regional Service Area Rural Distribution Contract 7-9G Bid Schedule 1:

Rural distribution contract 7-9G Bid Schedule 1 has been closed out. That was the final rural distribution contract that was open.

#### **Other Contracts**

### **Contract 8-1A New Hradec Reservoir:**

This contract involves furnishing and installing a 296,000-gallon fusion powder coated bolted steel reservoir. Olander Contracting Company is the contractor. The contract documents were executed on May 16, 2013, and the Notice to Proceed was issued on June 3, 2013. The substantial completion date on this contract was September 15, 2013. The tank was put into service on February 20, 2014. The contractor disputed the liquidated damages withheld. The contractor did not provide any justification for the delays. The contractor filed a lawsuit against us and their tank sub-contractor in October 2016. Our legal counsel filed an answer to their lawsuit. We did not hear anything regarding the lawsuit for many months. In October 2018, the contractor filed the complaint in the District Court and requested a scheduling conference for the lawsuit. The trial for this lawsuit is currently scheduled for January 14 – 20, 2020. Our legal counsel was contacted recently by the attorneys for the contractor and subcontractor indicating their interest in pursuing mediation on this case.

### Contract 3-2D Six (6) MGD Water Treatment Plant (WTP) at Dickinson:

The water treatment plant started producing finished water on February 7, 2018. The contract was considered substantially complete on March 7, 2018.

An issue with delamination of concrete floors was identified, and a solution was provided to the General Contractor. The General Contractor filed a claim disputing the decision by the Engineer on potential change order for the concrete floor repair work. The contractor was directed to complete the repair work, with responsibility for the cost to be resolved thereafter. The floor repair work is complete. A meeting between BW/AECOM, SWC and the contractor to discuss the claim was held. The General Contractor was asked to provide more documentation to support their claim. We received the documentation from the contractor recently, and it is under review.

SWPP – Project Update Page 2 March 21, 2019

BW/AECOM has determined the cost responsibility for the temporary and permanent heat and electricity between SWC, General, Mechanical and Electrical contractors and forwarded that information to the contractors. To date, seven change orders totaling \$414,983.39 (2 percent of the contract amount) have been signed by all parties. The General Contractor, John T. Jones Construction Company, is working on administrative items and warranty items.

On the Electrical contract, two change orders totaling \$56,663.26 (2 percent of the contract amount) have been signed by all parties. The contractor, Edling Electric, Inc., is working on administrative items and warranty items.

On the Mechanical Contract, three change orders totaling \$158,644.48 (6 percent of the contract amount) have been signed by all parties. The contractor, Williams Plumbing and Heating, Inc., is working on administrative items and warranty items.

### **Contract 3-2E Residual Handling Building at Dickinson WTP:**

The preconstruction conference for this contract was held on October 5, 2017 with all three contractors; Rice Lake Construction Group, Central Mechanical Inc., and Edling Electric. The General Contractor, Rice Lake Construction Group, mobilized to site on October 16, 2017. The contract has a milestone completion date of September 1, 2018 for having the building enclosed and a Substantial Completion date of February 28, 2019. The Milestone Completion was considered achieved on October 19, 2018. The General Contractor sent a letter indicating that the Electrical and Mechanical contractors were able to begin work on several areas on September 1st and were not impacted, so the intent of the Milestone completion date was achieved on September 1, 2018. BW/AECOM responded to the letter indicating that their statement regarding the Electrical and Mechanical contractors not being impacted by the delayed Milestone completion requires concurrence from the Electrical and Mechanical Contractors. It was also noted that possible additional weather days and days for work change directives have not been accounted for yet. Since then the General Contractor has sent in a time extension request for 81 days on the Milestone, Substantial and Final completion dates. Their request was based on submittal review delays and a trucker strike in India. Their request was reviewed, and 31 days of extension was determined to be justified.

The current schedule from the General contractor, Rice Lake Construction Group indicates that Substantial Completion will be achieved in early April 2019.

The electrical contractor has informed us that the electrical switch gear delivery is delayed and would result in a delay in the substantial completion. BW/AECOM has advised the electrical contractor to pursue the temporary switch gear option, so the General and Mechanical contractors can still achieve substantial completion. The current schedule from the Electrical Contractor, Edling Electric, Inc., shows shipping of the switch gear the week of March 18, 2019.

SWPP – Project Update Page 3 March 21, 2019

The Mechanical contractor, Central Mechanical, Inc., has requested a Certificate of Substantial Completion as they have completed all the work that can be completed without the use of electrical switch gear. Their work was inspected, and it was determined that their request is valid. The certificate is under preparation.

### Contract 5-1A and 5-2A 2nd Richardton Reservoir and 2nd Dickinson Reservoir:

The State Water Commission (SWC), at its October 12, 2016 meeting, awarded Contract 5-2A, 2nd Dickinson Reservoir, to John T. Jones Construction Company. A preconstruction conference for this contract was held on March 30, 2017. The contractor has completed work on the new reservoir, and the new reservoir came online on September 7, 2018. Work on the existing tank is mostly complete, and the tank is currently being used. Work on the davit and platform on the existing tank remains to be completed. The contract was considered substantially complete on December 5, 2018. The contract completion date on this contract was November 1, 2017. Contractor initially requested a 115-day extension to the contract due to weather delays and changes incorporated into the contract. In response to a request for more documentation, the contractor changed their request to 67 days. We have responded to their request indicating a 45-day extension is justified. Contractor has sent a request to waive liquidated damages for delay in completion of the contract. The contractor attributes lack of available labor and weather as the reason for delay. A response was sent to the contractor reducing the Liquidated Damages to the additional construction administration costs incurred by the State Water Commission from the contract completion date specified in the contract to the actual date of substantial completion. After multiple discussions with the contractor, we agreed to reduce the liquidated damages to the actual field observer's cost on the project which totaled \$44,475.66. The contract amount will be adjusted for the agreed upon liquidated damages in a future change order. To date, one change order totaling \$19,475 has been signed by all parties.

The SWC at its December 9, 2016 meeting awarded Contract 5-1A, 2nd Richardton Reservoir, to Engineering America, Inc. A preconstruction conference was held on June 7, 2017. The contract was approximately 88 percent complete. Engineering America, Inc., went out of business as of the end of July. The bonding company has taken over responsibility for the remaining work on the contract. The bonding company has directed us to get quotes for completing the remaining work with them being responsible for any costs above the remaining funds on the contract. The remaining work on the contract will require five different contractors; a bolted tank contractor, cathodic protection contractor, earthwork contractor, welded tank contractor and fencing contractor. We executed contracts with a bolted tank contractor, welded tank contractor and cathodic protection contractor. The bolted tank contractor and the cathodic protection contractor have completed their work. The welded tank contractor has installed the supplemental overflow for the existing welded tank. Painting of the supplemental overflow will be completed in the Spring when the weather cooperates. We have received the final proposal to complete the earthwork, general and fencing work on the contract. An agreement will be executed soon. and work will commence in spring.

### Contract 2-1B Raw Water Line Capacity Upgrade from intake to OMND WTP:

The scope of work for Contract 2-1B generally consists of furnishing and installing 19,026 lineal feet of 30" diameter steel pipeline. The contract was substantially complete on November 15, 2018. A few punch list items, administrative items and landowner releases remain before the contract can be closed out. The contractor submitted a claim for approximately \$280,000 alleging differing subsurface condition. BW/AECOM disagrees with their claim. It is our understanding that the contractor plans on dropping the differing subsurface conditions claim. One change order totaling \$170,866.50 (3 percent of the contract amount) has been signed by all parties.

### **Contract 1-2A Supplemental Raw Water Intake:**

The contractor, J.W. Fowler Company (JWF), launched the Microtunneling Boring Machine (MTBM) along the current alignment in August 2017. On October 5, 2017, JWF had installed approximately 1000 feet of intake pipe when employees observed some cracks on pipe no. 58 located approximately 500 feet from the caisson. After pushing a few additional pipes, the cracks worsened. On October 18, 2017, JWF informed that the best course of action to remediate the incident was to leave the installed pipe string in place and pursue other options to complete the intake pipe to the screen location.

JWF's initial plan was to install a 65 X 25-foot rescue shaft on top of the MTBM to retrieve the machine and relaunch the machine from the rescue shaft. This information was conveyed to the United States Army Corps of Engineers (USACE) to get permission for performing geotechnical exploration. USACE's review indicated that the rescue shaft is located on an established culturally significant site. USACE's ability to allow a rescue shaft at the location would depend on consultation and review by other agencies and tribes and would involve a significant amount of time. JWF explored other options which included constructing an emergency rescue shaft on the shoreline approximately 150' lake side of the MTBM location, installing the intake pipe by using Direct Pipe® option from near the existing shaft to the proposed screen location and using Horizontal Directional Drilling (HDD) for installing the intake pipe. JWF submitted a preliminary insurance package for review. More information is requested from JWF before the package can be accepted.

HDD method is currently the primary focus for JWF. JWF considered 36" outside diameter (OD) steel pipe and 42" OD HDPE pipe as options. JWF's diving subcontractor completed the underwater topographical survey under the lake during the week of September 11. Based on the topographical data obtained, 42" HDPE pipe along the first tunnel drive is the preferred option for the contractor. The contractor has submitted their plan for completing the project using the HDD method. Additional information to address environmental issues was requested from JWF. The schedule submitted with the plan shows the start of HDD in July 2019 with project completion in June 2020. Because of the delay in submitting the application material to Bureau of Reclamation and USACE for the construction permit and easement, it is likely that the construction will not commence this year.

SWPP – Project Update Page 5 March 21, 2019

### Contract 4-1E/4-2B Upgrades at the Dodge and Richardton pump stations:

Contract documents are executed for all three contracts – General, Mechanical and Electrical. BW/AECOM has started receiving submittals from the contractors for review and approval. Preconstruction conference is scheduled for April 3, 2019. A change order to include upgrading the chloramination equipment at the Dodge pump station to accommodate higher flows will be included in this contract.

### **Future Contracts:**

Specific Authorizations for the design of the 2<sup>nd</sup> Davis Butte reservoir, 2<sup>nd</sup> Belfield reservoir, blowoff and inline valve upgrades along the main transmission required because of pump station upgrades, and review of the 911 address information to assess the potential capacity needs of the rural areas have been executed. The reservoirs, blow off upgrades, intake supplemental pump station and rural distribution upgrades contracts are planned for construction next biennium.

GE:SSP:pdh/1736-99

### APPENDIX K



# North Dakota State Water Commission

900 EAST BOULEVARD AVENUE, DEPT 770 • BISMARCK, NORTH DAKOTA 58505-0850 (701) 328-2750 • TTY 1-800-366-6888 or 711 • FAX (701) 328-3696 • http://swc.nd.gov

### MEMORANDUM

TO:

Governor Doug Burgum

State Water Commission

CC:

State Engineer Garland Erbele

FROM: SUBJECT:

Jennifer Verleger, Assistant Attorney General State Water Commission Litigation Update

DATE:

April 9, 2019

### STATE WATER COMMISSION LITIGATION

Case:

Manitoba v. Norton

Date Filed:

October 21, 2002

Court:

U.S. District Court for the District of Columbia

Attorney:

Jen Verleger/Nessa Horewitch, SAAG (Beveridge and Diamond)

### Consolidated With

Case:

Missouri v. Salazar

Date Filed:

February 2009

Court:

U.S. District Court for the District of Columbia, Case #1:02-cv-02057

D.C. Circuit Court of Appeals, Govt. of the Province Manitoba, et al. v. Sally

Jewell, et al - Case #16-5203

D.C. Circuit Court of Appeals, Govt. of the Province Manitoba, et al. v. Ryan

Zinke, et al - Case #17-5241 (Consolidation with #17-5242)

Judge:

Rosemary Collyer (U.S. District Court for the District of Columbia)

Henderson, Rogers, and Srinivasan (D.C. Circuit Court of Appeals)

Opposing

Counsel:

Missouri Attorney General's Office

Issues:

Manitoba asserts that the U.S. Bureau of Reclamation violated NEPA by failing to prepare an environmental impact statement for the Northwest Area Waters Supply Project ("NAWS"), a project designed to bring Missouri River water to North Central North Dakota. Manitoba is concerned that the project will bring Missouri River Basin biota to and harm the environment of the Hudson Bay Basin. Missouri intervened in

the case alleging harm from depletions to the Missouri River.

Current

Status:

The Bureau/State were granted summary judgment at District Court. Manitoba and Missouri both appealed. Manitoba has since entered into a Memorandum of Understanding with the Bureau regarding the NAWS project and dismissed its appeal.

Missouri was dismissed by the District Court for lack of standing. Missouri's appeal continues. The case has been fully briefed and oral argument was held November 8, 2018.

Next Steps: Waiting for decision from D.C. Circuit.

- If we are successful, the case will be over. (Missouri indicated at oral argument they plan to file another case correcting their error if they lose.)
- If we are unsuccessful, the case will likely be remanded to District Court to address the merits of Missouri's argument, which has already been fully briefed.

Case: Olander Contracting Co. v. North Dakota State Water Commission and Tank

Connection, LLC

Date Filed: October 7, 2016

Court: Burleigh County District Court (08-2018-CV-02679)

Attorneys: Jennifer Verleger

Opposing

Counsel: Matthew Collins (Olander)

Randy Bakke and Brad Wiederholt (Tank Connection)

**Issues:** The State Water Commission entered into a contract with Olander for the Southwest

Pipeline Project, New Hradec tank project. The project was not completed within the

contract time. Claims are over payments and liquidated damages.

Current

Status: The case is currently in the discovery phase, with initial discovery deadlines of August

1, 2019. Trial is scheduled for January 14-17, 2020.

**Next Steps:** Mediation has been scheduled for May 7, 2019.

• If mediation is unsuccessful, we will need to continue with discovery.

## State of North Dakota

## Office of the State Engineer

900 EAST BOULEVARD AVE. • BISMARCK, ND 58505-0850 701-328-2750 • FAX 701-328-3696 • http://swc.nd.gov

### MEMORANDUM

TO:

Governor Doug Burgum

State Water Commission

CC:

State Engineer Garland Erbele

FROM: SUBJECT:

Jennifer Verleger, Assistant Attorney General Office of the State Engineer Litigation Update

DATE:

April 9, 2019

### OFFICE OF THE STATE ENGINEER LITIGATION

Case:

In re: Fischer Water Appropriations Permit

Date Filed:

November 8, 2018

Court:

Administrative Action (ALJ Dawson)

Attorneys:

Jennifer Verleger

Opposing

Counsel:

Lynn Mesteth/Jack Dwyer

**Issues:** 

Opposition to State Engineer's recommendation to defer water appropriation permit.

Current

Status:

The ALJ issued a recommended order to dismiss the case. The State Engineer's final

order is pending.

**Next Steps:** 

If the State Engineer adopts the ALJ's recommended order, waiting to determine whether decision will be appealed to District Court. The appeal must be within 30

days of notice of the State Engineer's final order.

Case:

North Dakota Office of the State Engineer and North Dakota Board of

University and School Lands v. Bureau of Land Management

Date Filed:

April 25, 2016

Court:

US DOI Board of Land Appeals (IBLA)

Attorney:

Charles Carvell, Jennifer Verleger, Dave Garner

Opposing

Counsel:

Unknown

Current

Status:

In 2014, the Bureau of Land Management resurveyed land along the Missouri River to locate the boundary between public domain land owned by the United States and the riverbed owned by the State of North Dakota. The boundary between riparian land and the riverbed is the ordinary high watermark. The Office of State Engineer and

Board of University and School Lands appealed the decision of the Bureau of Land Management to officially file the Supplemental Plats of Survey posted and described in the Federal Register on July 8, 2014. The land is located in Fifth Principal Meridian, Township 154 North, Range 98 West. A Statement of Reasons was filed in June 2016. In July 2018, the IBLA indicated that a panel has not yet been assigned to the case and that we are at least a year away from any work on the case.

Next Steps: Wait to hear from IBLA.

Case: Whiting Oil and Gas Corporation v. Arlen A. Dean, et. al. (27-2016-CV-00040)

Date Filed: January 25, 2016

Court: McKenzie County District Court

Judge: Robin Schmidt

Attorney: Jennifer Verleger (OSE)

Dave Garner (Land Board)

**Opposing** 

Counsel: Paul Forster, Shane Hanson

Kevin Chapman Bruce Selinger Peter Morowski Lawrence Bender Shane Hanson

Numerous pro se defendants

Issues: Whiting filed an interpleader for the lands underlying a spacing unit located near the

Montana border for which the Yellowstone River runs through. Whiting is requesting the Court determine the property interests for the spacing unit so that Whiting can correctly distribute the proceeds from the well located in the unit. There are islands contained within the river for which Whiting is unable to determine ownership.

Current

Status: The State Engineer is currently conducting work with a geomorphologist.

Additionally, pending legislation regarding navigability may impact the issues the

court must decide.

**Next Step:** The State Engineer must determine which land it claims as sovereign.

Case: William S. Wilkinson, et. al. v. Board of University & School Lands, Brigham

Oil & Gas, LLP; EOG Resources, Inc. (53-2012-CV-00038)

Date Filed: January 2012

Court: Williams County District Court

Judge: Paul Jacobson

Attorney: Jennifer Verleger (OSE)

Dave Garner (Land Board)

**Opposing** 

Counsel: Josh Swanson/Rob Stock (Wilkinson)

Lawrence Bender (EOG)

Lyle Kirmis/John Ward (Statoil)

Michael Mazzone (XTO)

Issues: Plaintiffs claim interests in a tract of land in Williams County that borders the Missouri

River. The Plaintiffs filed this as a quiet title action to determine the ownership of the minerals underlying the shorezones in the tract. Both the Land Board and the Plaintiffs have issued oil and gas leases for the shorezone acreage to three separate oil

companies, two of which were named as defendants.

The State Engineer claims an interest in the surface ownership (and regulatory authority) and all minerals except oil, gas, and other hydrocarbons below the ordinary high water mark.

Current

Status: This case is pending before the district court after a remand from the N.D. Supreme

Court. The Supreme Court remanded based on two issues: 1) "for the district court to determine whether N.D.C.C. ch. 61-33.1 applies and governs ownership of the minerals at issue in this case," and 2) if the district court decides the State owns the

Disputed Minerals, it must reconsider whether there has been a taking.

At the last status conference, the Plaintiffs indicated they plan to file a motion for summary judgment. Additionally, pending legislation could impact N.D.C.C. ch. 61-

33.1.

**Next Steps:** Additional discovery necessary.

Waiting to determine what N.D.C.C ch. 61-33.1 will say at close of the 66th legislative

session.

Waiting for Plaintiffs' summary judgement brief.

Pending litigation in *Sorum v. State* (which State Engineer is not a party to) will likely significantly impact this litigation and the extent of necessary discovery. The District Court has issued its Order, and there are 60 days to appeal once the final judgment

(pending) has been issued.

Case: Whitetail Wave LLC v. XTO Energy, Inc.; the Board of University and School

Lands; and the State of North Dakota (27-2015-CV-00164)

Date Filed: June 4, 2015

Court: McKenzie County District Court

Judge: Robin Schmidt

Attorney: Jennifer Verleger (OSE)

Dave Garner (Land Board)

Opposing

Counsel: Christopher Sweeney (Whitetail Wave)

Lawrence Bender (XTO Energy)

Issues: This case is challenging the State's determination of the OHWM, but the tract is

located on the east side of the Highway 85 Bridge where the Department has currently leased only the historic channel of the Missouri River. The Plaintiffs are requesting

3

that title to the minerals be quieted and have alleged claims of Unconstitutional takings, trespass, slander of title and constructive trust/unjust enrichment against the State. The complaint also makes a number of claims against XTO individually.

The State Engineer claims an interest in the surface ownership (and regulatory authority) and all minerals except oil, gas, and other hydrocarbons below the ordinary high water mark. The State Engineer has never delineated the ordinary high water mark in this location.

Current

Status: This case is before the district court, but stayed pending a final determination in the

Sorum v. State litigation.

Next Steps: Provide a status update to the court upon final resolution of Sorum v. State.

Case: Mary K. Starin, as Personal Representative of the Estate of Bruno Herman

Weyrauch v. Kelly Schmidt, et. al. (53-2015-CV-00986)

Date Filed: August 17, 2015

Court: Williams County District Court

Judge: David Nelson

Attorney: Jennifer Verleger (OSE)

Dave Garner (Land Board)

Opposing

Counsel: Dennis Johnson (Weyrauch)

Issues: The Plaintiffs filed this quiet title action to clear title to the minerals on a tract of land

located east of the Highway 85 Bridge that is currently inundated by Lake Sakakawea.

The State Engineer claims an interest in the surface ownership (and regulatory authority) and all minerals except oil, gas, and other hydrocarbons below the ordinary high water mark. The State Engineer has never delineated the ordinary high water

mark in this location.

Current

Status: This case is before the district court, but stayed pending a final determination in the

Sorum v. State litigation.

**Next Steps:** Provide a status update to the court upon final resolution of *Sorum v. State*.